



Sources: Roads and Hydro: WDNR Map Date: July 2, 2012 Filename: Map1\_Pesobic\_Location.mxd



Pesobic Lake ~156 Acres WDNR Definition

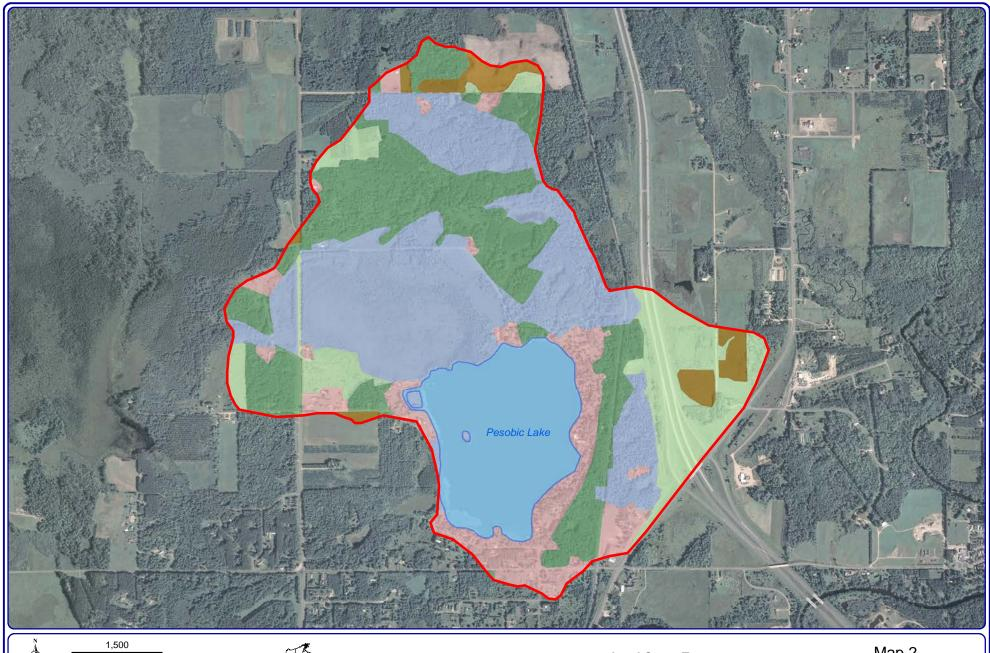


Water Quality Sampling Location

Pesobic Lake
Lincoln County, Wisconsin

Point-Intercept Survey Location 47-meter spacing, 265 total points Public Access

**Project Location** & Lake Boundaries





Sources: Hydro: WDNR Land Cover: NLCD 2006; Modified by Onterra, 2011 Orthophotography: NAIP, 2010 Map Date: July 2, 2012 Filename: Map2\_Pesobic\_Watershed.mxd



Watershed Boundary

## Land Cover Types



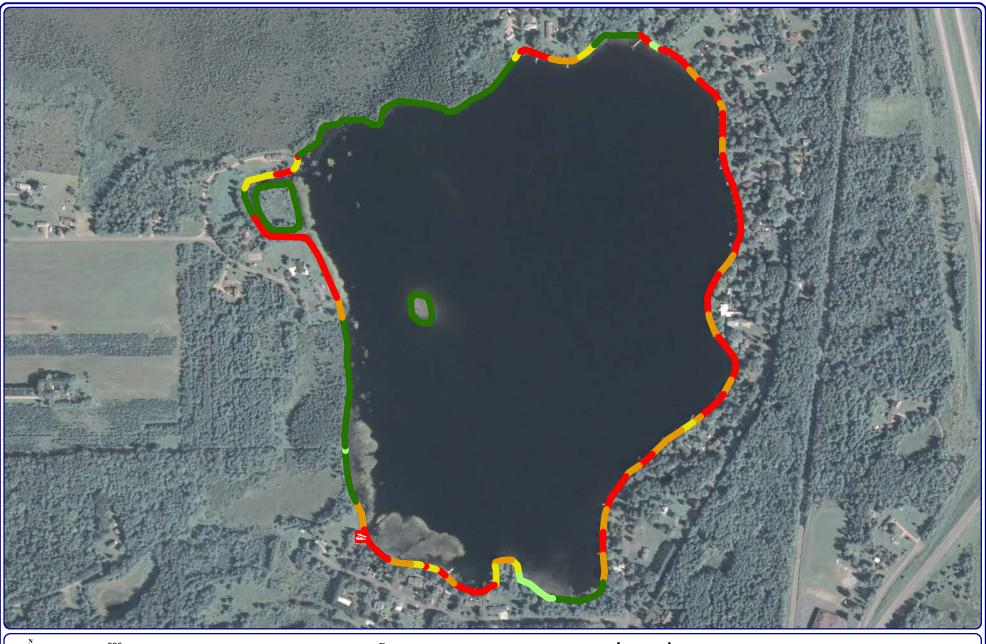
Forest



Rural Residential & La

Map 2 Pesobic Lake Lincoln County, Wisconsin

Watershed Boundary & Land Cover Types





560

Feet

Onterra LLC Lake Management Planning 815 Prosper Road De Pere, WI 54115 920.338.8860 www.onterra-eco.com

Sources: Roads and Hydro: WDNR Orthophotography: NAIP, 2010 Shoreline Assessment: Onterra, 2011 Map Date: July 2, 2012 Filename: Map3\_Pesobic\_SA2011.mxd



## Legend

Natural/Undeveloped

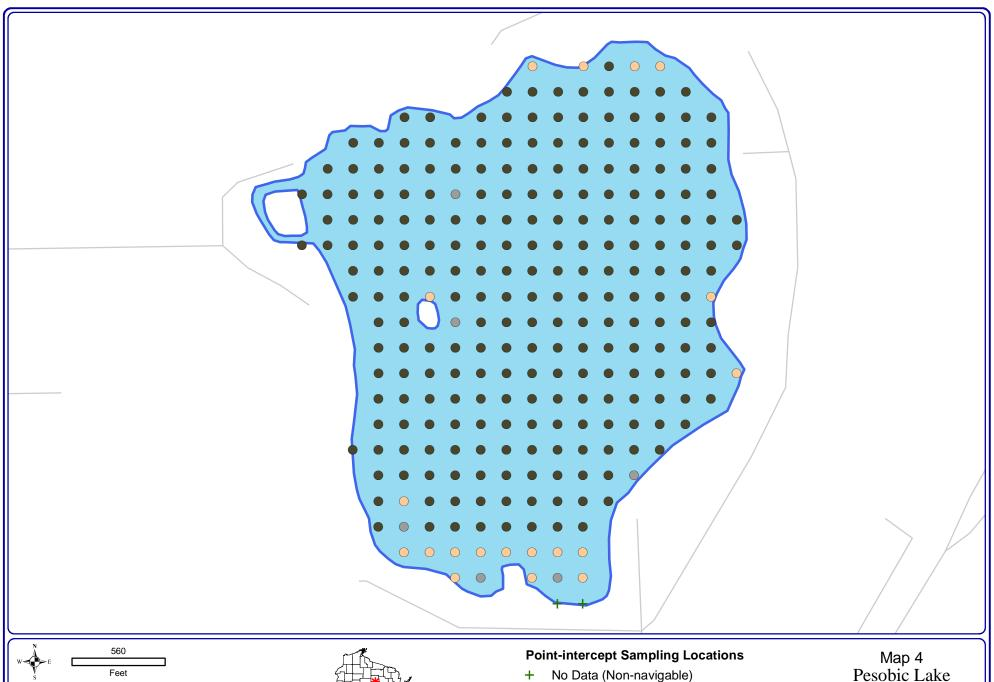
Developed-Natural

Developed-Semi-NaturalDeveloped-Unnatural

Urbanized

Map 3 Pesobic Lake Lincoln County, Wisconsin

2011 Shoreline Condition





www.onterra-eco.com

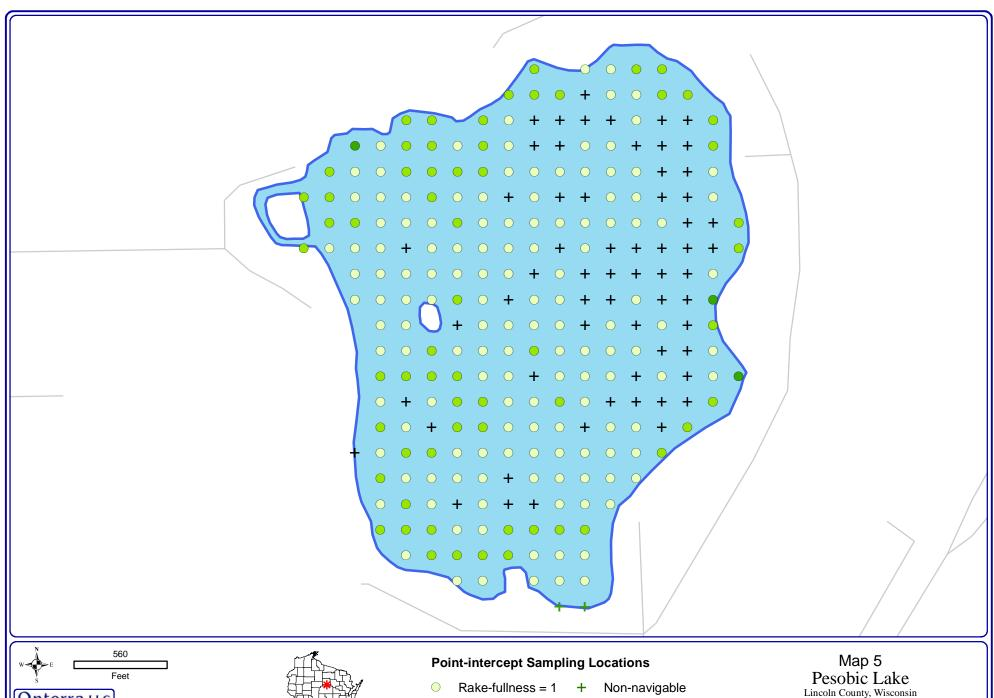
Sources: Roads and Hydro: WDNR Sediment: Onterra, 2011 Map Date: July 2, 2012 Filename: Map4\_Pesobic\_SubstratePI.mxd



- Muck
- Sand
- Rock

Pesobic Lake
Lincoln County, Wisconsin

2011 PI Survey: **Substrate Types** 



Onterra LLC 815 Prosper Road De Pere, WI 54115 920.338.8860

Sources: Roads and Hydro: WDNR Aquatic Plants: Onterra, 2011 Map Date: July 2, 2012 Filename: Map5\_Pesobic\_TRFPI.mxd



- No Vegetation Rake-fullness = 2
- Rake-fullness = 3

2011 PI Survey: **Aquatic Vegetation Distribution** 

