Domtar Nekoosa Mill 301 Point Basse Avenue Nekoosa, WI 54457-1422 Tel: (715) 886-7111

う Domtar FILED SECRETARY OF THE COMMISSION

2017 SEP -4 P 1:28

FEDERAL ENERGY RECILATORY COMMISSION

August 29, 2012

ORIGINAL

Ms. Louise Clemency U.S. Fish & Wildlife Service Green Bay Field Office 2661 Scott Tower Drive New Franken, WI 54229

Ms. Cheryl Laatsch, FERC Coordinator Wisconsin Department of Natural Resources N7725 Highway 28 Horicon, WI 53032

Dear Ms. Clemency and Ms. Laatsch:

Subject: Domtar Wisconsin Dam Corp. FERC Projects 2255, 2291 and 2292 Centralia, Port Edwards, and Nekoosa Projects Purple Loosestrife Monitoring Report for 2012

Attached is a report for purple loosestrife monitoring as required by Article 408 for projects 2255 and 2291, and by Article 407 for project 2292. A single report for the three projects has been prepared.

The survey was performed substantially as described in the plan submitted to the FERC Secretary on January 13, 1997, and as approved by FERC on July 16, 1997. The 2012 survey was performed during August as described in the report.

If there are any questions, please feel free to contact me at (715) 886-7711.

Sincerely,

David S. Ulrich, Superintendent Environmental Services

DSU:kd

- cc: Mr. John A. Zygaj, P.E. Regional Engineer, Federal Energy Regulatory Commission, Chicago Regional Office, 230 South Dearborn Street, Chicago, IL 60604
 - Secretary, Federal Energy Regulatory Commission, 888 First Street, N.E., Mail Code DHAC, PJ-12.3, Washington, D.C. 20426

PURPLE LOOSESTRIFE MONITORING SURVEY FOR 2012 DOMTAR WISCONSIN DAM CORP. 301 Point Basse Avenue Nekoosa, Wisconsin 54457

By Dan Cummins Cummins Environmental, LLC

FERC Projects Centralia Dam – No. 2252 Port Edwards Dam – No. 2291 Nekoosa Dam – No. 2292

BACKGROUND

During August 2012, Cummins Environmental, LLC, conducted the annual purple loosestrife survey of project lands. Observations were made from the shoreline along the Wisconsin River throughout Domtar's FERC permitted property.

Surveys have been conducted annually since 1997. As part of this report, purple loosestrife observed in 2012 will be compared to that observed in 2011.

DESCRIPTION OF THE PURPLE LOOSESTRIFE POPULATIONS IN 2012

Figure 1a

The project area represented on this figure saw an increase in the number of purple loosestrife. The overall distribution of the loosestrife has also increased with plants appearing on both banks and on most of the islands and rocky outcrops. Between the Jackson and Grand Avenue bridges the purple loosestrife along the shoreline have flourished. Further downstream toward Belle Island there are significant accumulations of plants on rocky outcrops. Downstream of the Riverview Expressway bridge purple loosestrife continue to appear along the west shoreline.

Figure 1b

In the vicinity of the city parks along the west bank purple loosestrife continue to appear, but in slightly smaller numbers. At Boles Creek however, there is a large accumulation of plants along the west bank just downstream of the creek mouth. Purple loosestrife continue to appear on the rocky outcrops immediately upstream of the Centralia Dam. At and immediately below the Centralia Dam there has been an increase in the number and distribution of purple loosestrife.

Figure 1c

The power line easement for the Centralia Dam continues to be free of purple loosestrife.

Figure 2a

The Port Edwards portion of the survey area has also seen an increase in the number and distribution of purple loosestrife. The increase of purple loosestrife is significant at the Port Edwards Dam. This increase is especially notable on the upstream rock and wood structures. The purple loosestrife at the Port Edwards dam are generally small and have not developed into the large clumps of large plants seen elsewhere. Purple loosestrife have increased in number and affected area downstream of the dam and along the western boundary of the reservoir for the powerhouse.

Figure 3a

This segment of project property has seen a decrease in the number of purple loosestrife with the exception of the areas adjacent to Highway 73 upstream of Moccasin Creek. At this location, the area is heavily vegetated from Highway 73 to the shoreline. However, the loosestrife appear throughout the area in large numbers. Also of note is a 20+ loosestrife accumulation on the downstream tip of an island opposite where Harvey Creek enters the Wisconsin River.

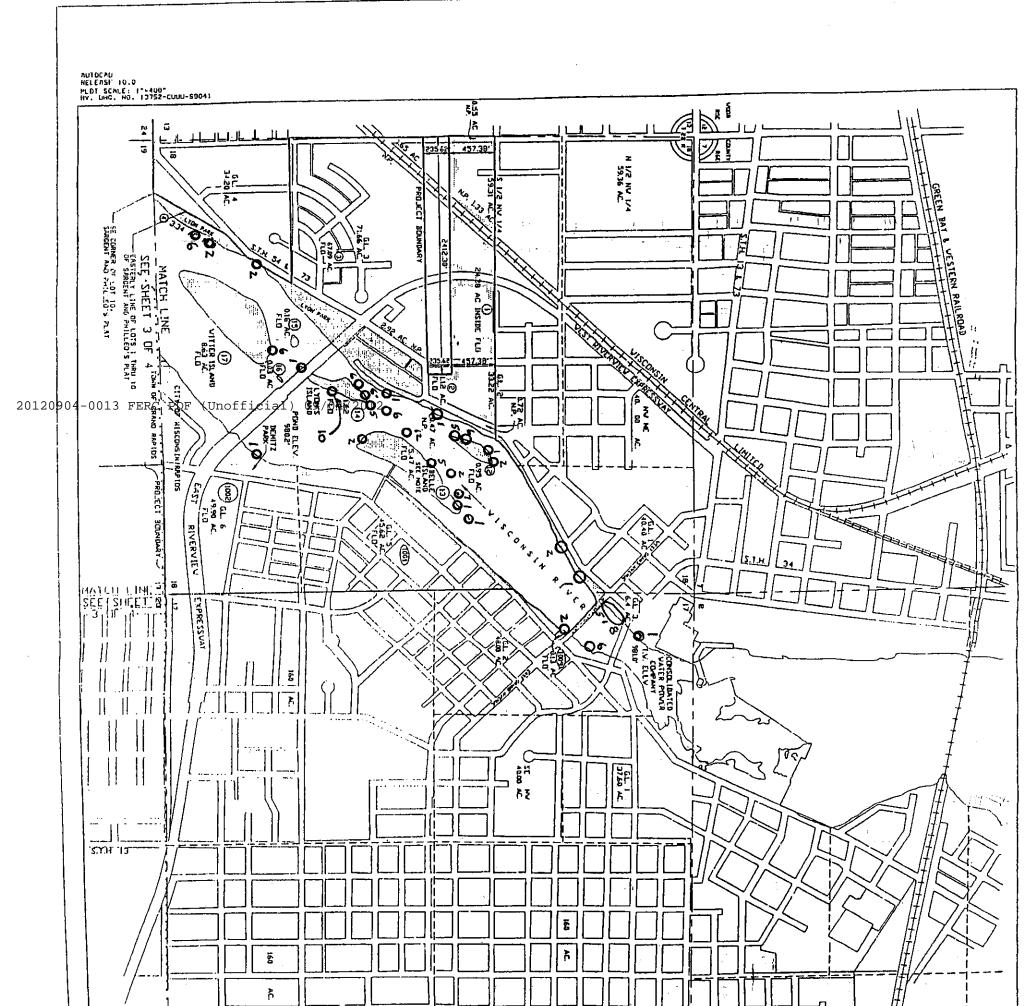
Figure 3b

Purple loosestrife have increased slightly in this river segment. Downstream of the Nekoosa Dam and near the downstream boundary of project lands, the purple loosestrife have spread across a larger area than previously seen.

CONCLUSIONS

The purple loosestrife population has increased throughout the three project areas. In general the loosestrife have also been distributed over a wider area. There is no readily apparent explanation for the increase in numbers or distribution of the loosestrife. In late 2010 and early 2011 there were record flooding events on the Wisconsin River. In late 2011 and so far in 2012, central Wisconsin has experienced near record low precipitation. The lack of seasonal flooding or possibly the lack of water elevation changes due to rain events could be playing a role in the increase and distribution of the loosestrife.

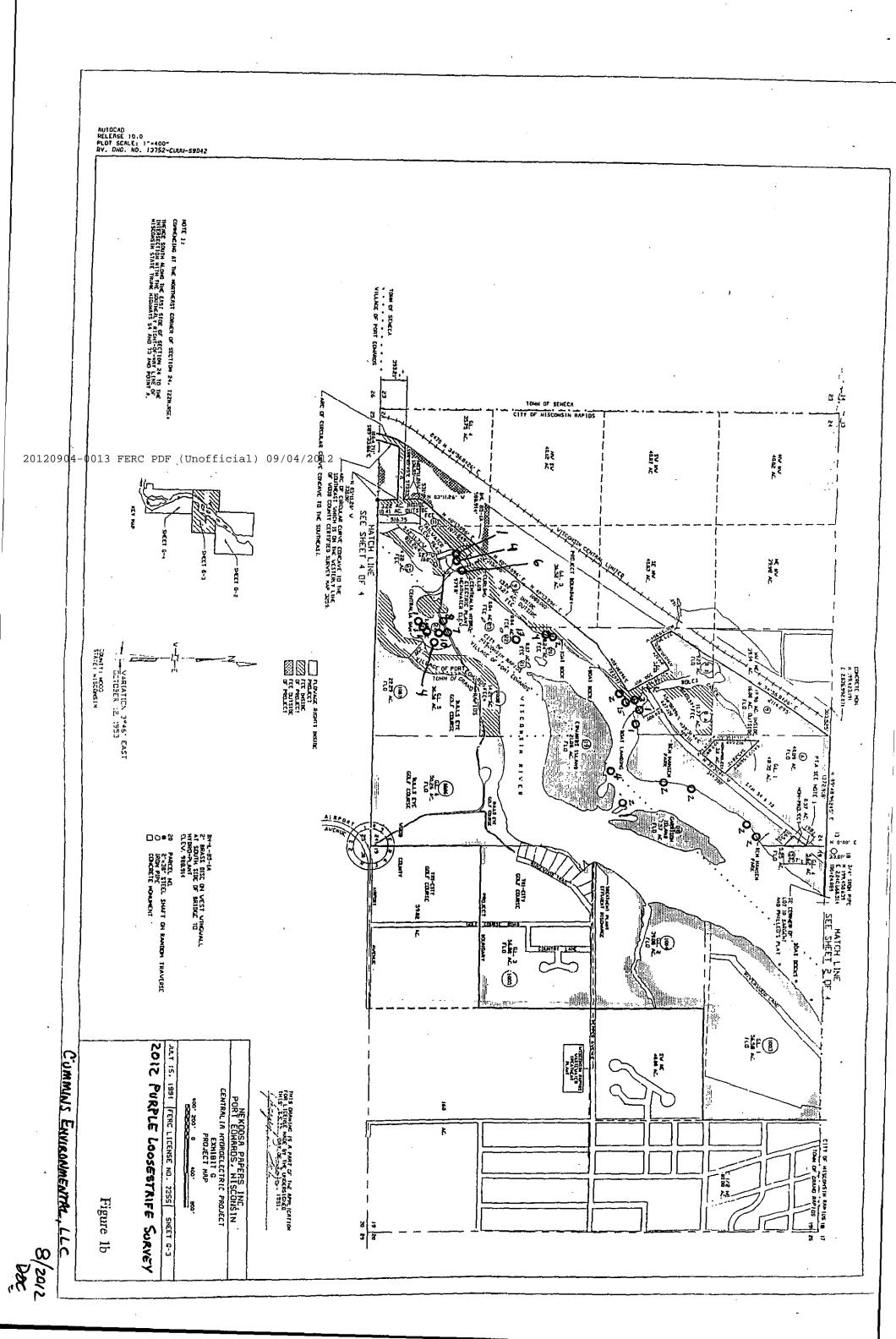
Dan Cummins Cummins Environmental, LLC 1451 Rounds Round Wisconsin Rapids, Wisconsin 54494 715-423-8930

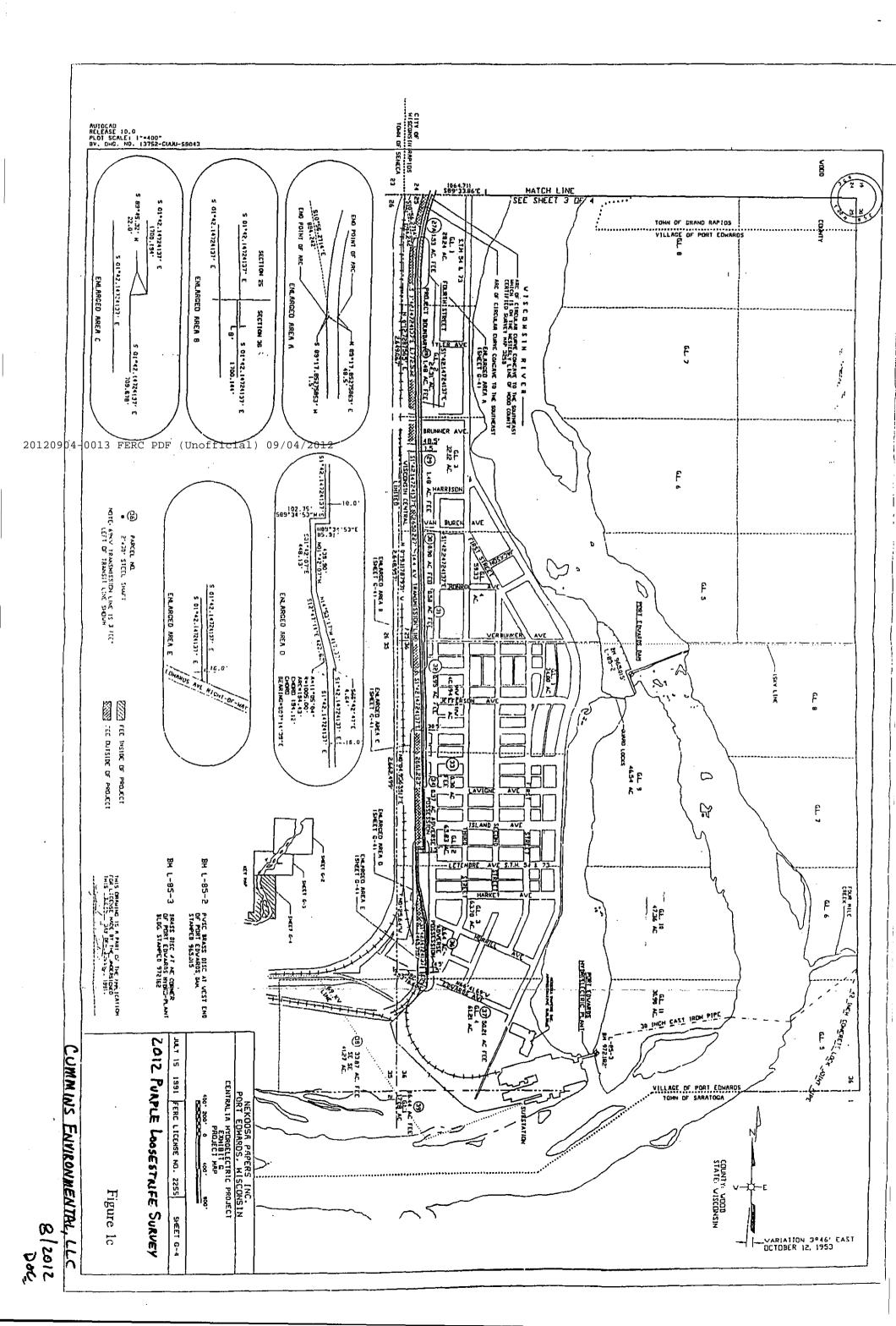


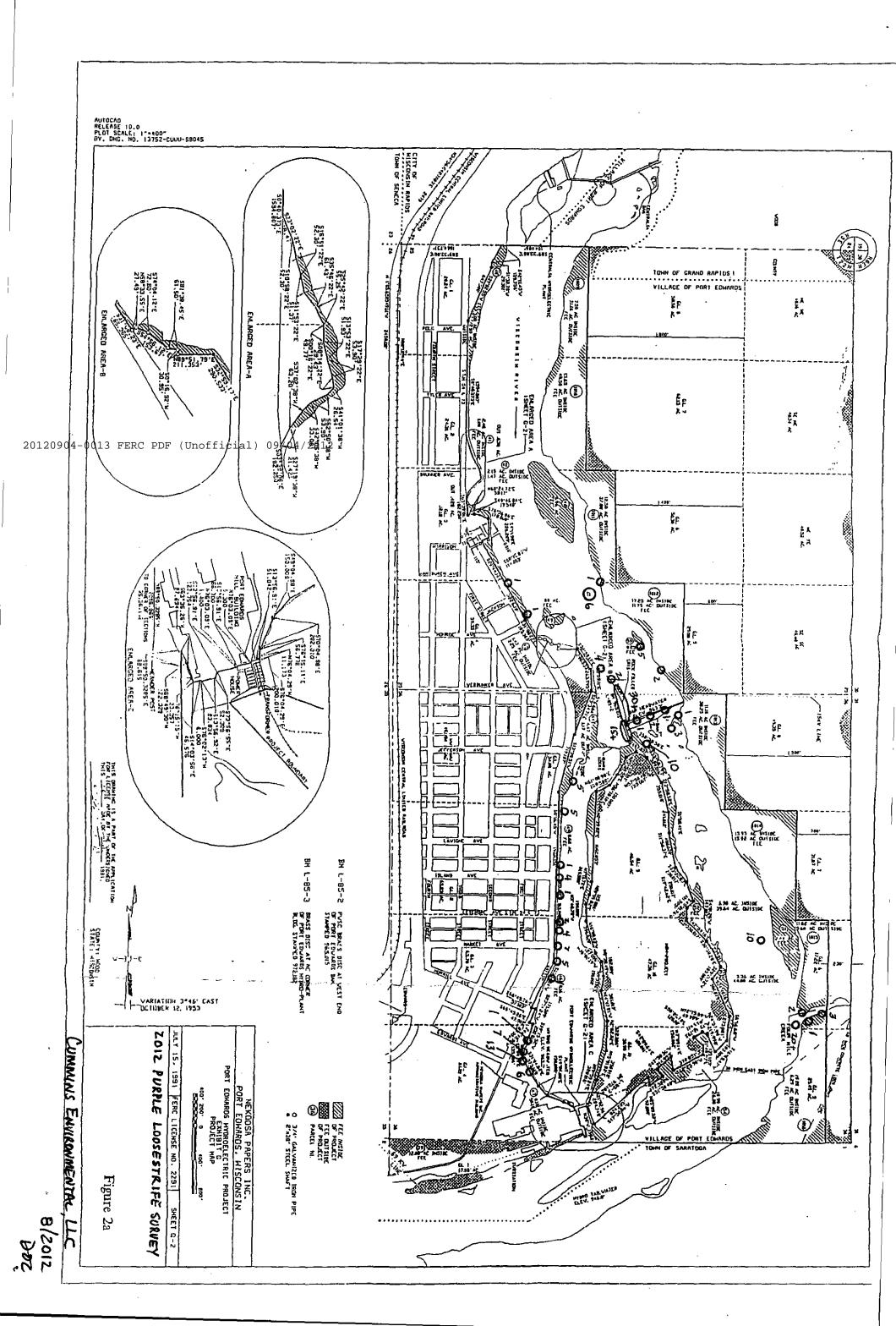
.

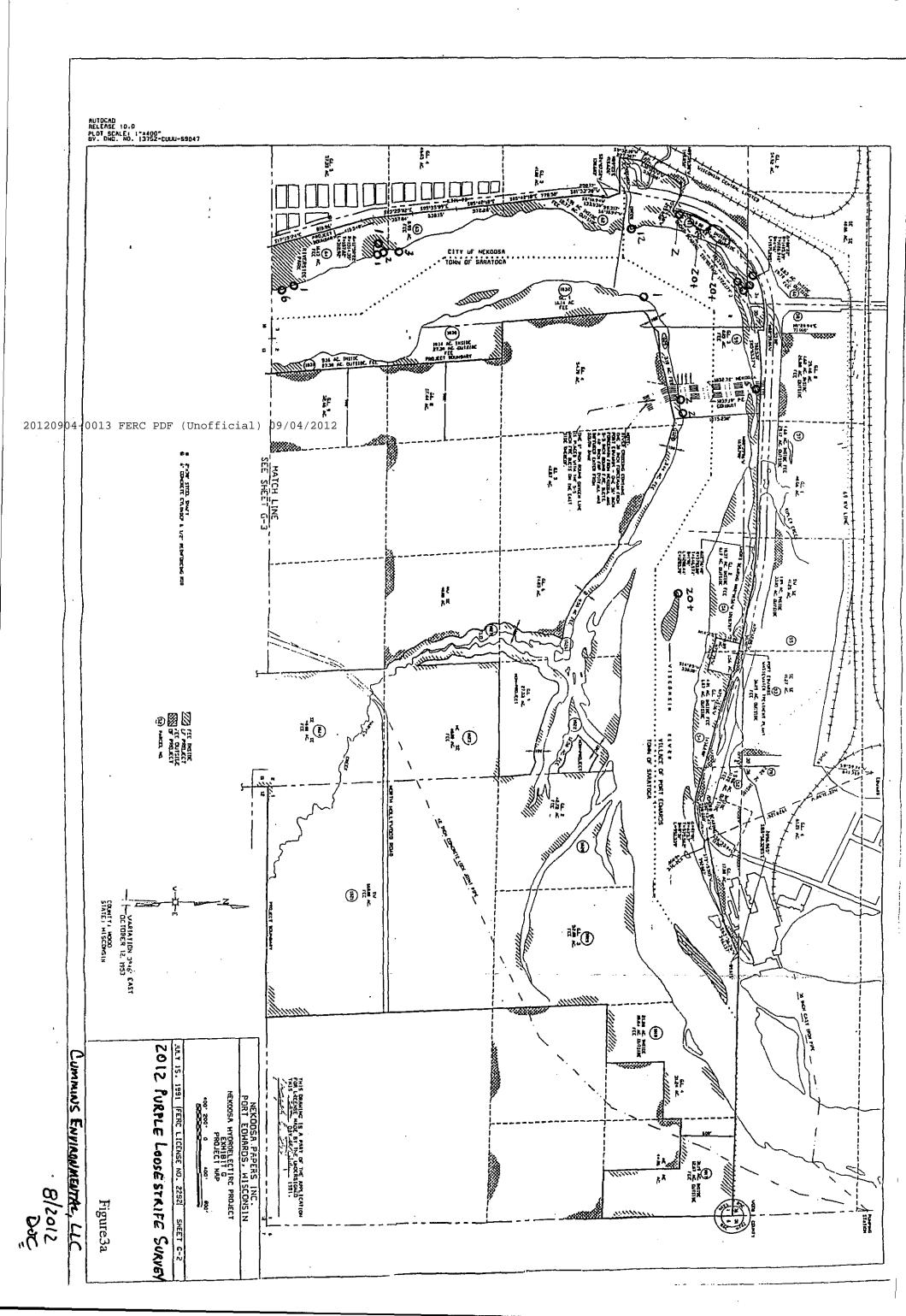
		22									
i	Figure 1a	AUGUST 24.1990 FERC LICENSE NO. 2255 SHEET G-2 2012 FURPLE LOOSESTRIFE SURVEY	NEKODSA PAPERS INC. PORT EDMARDS, MISCONSIN CENTRALIA MYDROELECTRIC PROJECT : EXHIBIT 0 PROJECT MAP 400' 200' 0 200' 100' 1400' 100'	THIS DRAWING IS A PART OF THE REPLICATION FOR LIFERSE MARE BY THE UNCLUSIONED THIS JELL DUL OF JUNCTUSIONED THIS JELL DUL OF THE UNCLUSION	NOTE: BULLE ISLAND IS CLAINED BY THE SUBERVIEW CAN AND NONIMISTERED BY THE SUBERVIEW CAN MONDEMENT. THIS CLAIM IS SEPURED.	FLOVAGE RIGHTS	SPEET S-4	SPEEL C-3	STATE: WISCONSIN	V-J-E V-J-E VARIATION 3°46: EAST	

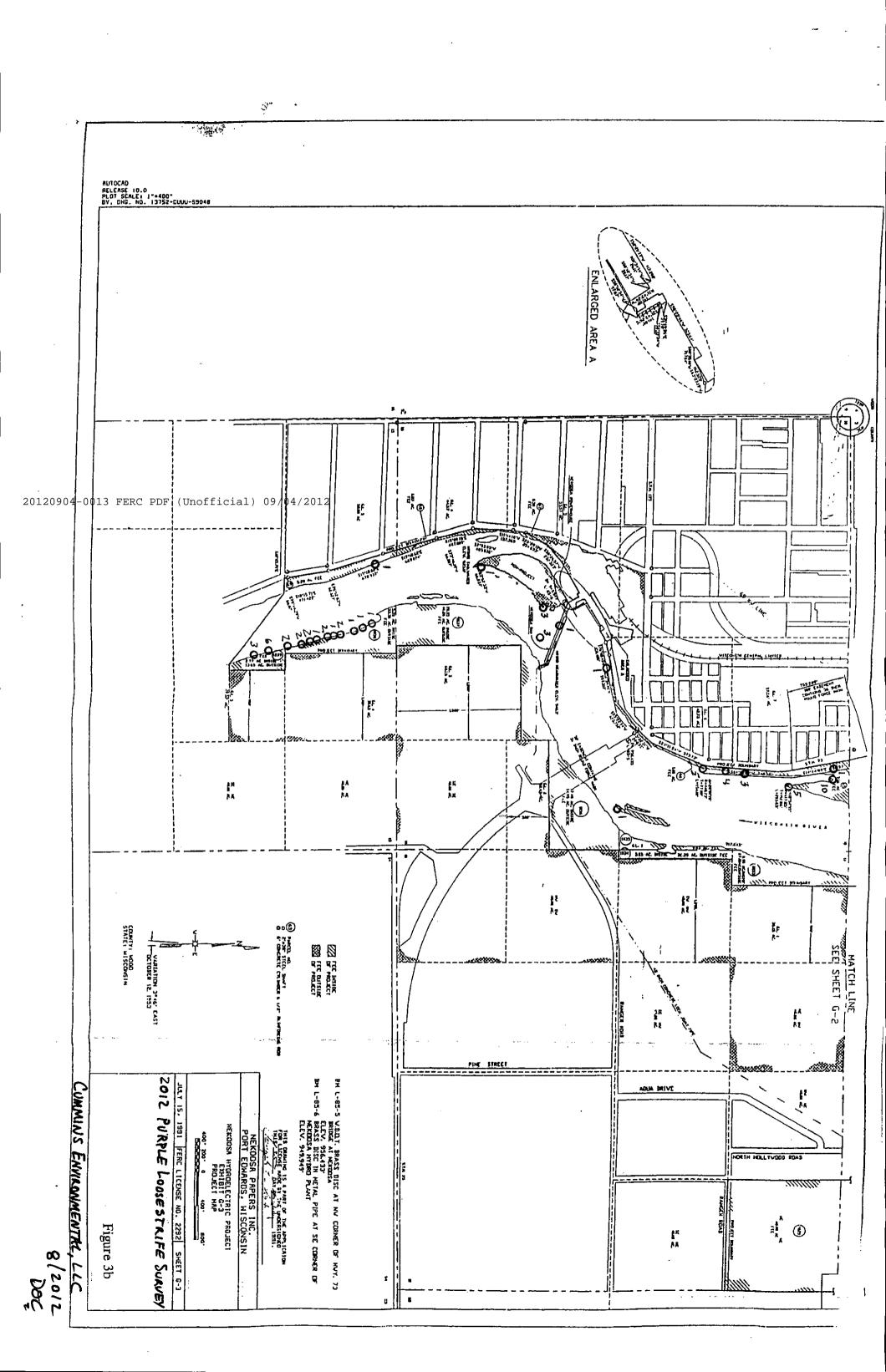
ł











20120904-0013 FERC PDF (Unofficial) 09/04/2012
Document Content(s)
13058332.tif