2011 Aquatic Plant Management Plan End of Year Summary

Rice Lake Aquatic Plant Management Plan Implementation

Rice Lake, Barron County

DNR No. ACEI-095-11 SEH No. RICLI 120323

April 26, 2012

2011 Aquatic Plant Management Plan End of Year Summary

Rice Lake Aquatic Plant Management Plan Implementation Rice Lake, Barron County

Prepared for: Rice Lake Protection and Rehabilitation District Rice Lake, WI

> Prepared by: Short Elliott Hendrickson Inc. 1701 West Knapp Street, Suite B Rice Lake, WI 54868-1350 715.236.4000

> > Lake Scientist

Date

Distribution List

No. of Copies

2

Sent to

Doug Pitts, Chair Rice Lake Protection and Rehabilitation District 2083 22-1/2 Avenue Rice Lake, WI 54868

2

Pamela Toshner Wisconsin Department of Natural Resources 810 W. Maple Street Spooner, WI 54801

Table of Contents

Letter of Transmittal Certification Page Title Page Distribution List Table of Contents

| | | Page |
|-----|---|------|
| 1.0 | Introduction | 2 |
| 2.0 | Curly-leaf Pondweed (CLP) Control Work | 2 |
| | 2.1 Landowner Removal of CLP | 4 |
| | 2.2 CLP Turion Density Monitoring | 4 |
| 3.0 | Native Plant Management | 4 |
| 4.0 | Purchase of two Handheld Garmin 76csx GPS Units | 5 |
| 5.0 | AIS Education and Public Information | 5 |
| 6.0 | Final Notes | 5 |

List of Figures

| Figure 1 – Pre Post CLP Reduction in the 2011 Chemical Treatment (EIS) | 3 |
|--|---|
| Figure 2 – 2011 Turion Density Results (EIS) | 4 |

List of Appendices

| Appendix A | Maps |
|------------|---|
| Appendix B | 2011 EIS Pre Post and CLP Turion Density Report |
| Appendix C | 2011 RLPRD Harvesting Report |

2011 Aquatic Plant Management Plan End of Year Summary

Rice Lake Aquatic Plant Management Plan Implementation

Prepared for Rice Lake Protection and Rehabilitation District

1.0 Introduction

The Rice Lake Protection and Rehabilitation District (RLPRD) was awarded a three year (2011-13) Aquatic Invasive Species Established Population Control grant in February of 2011 to continue implementation of their 2009 Aquatic Plant Management (APM) Plan. The project includes curly-leaf pondweed treatment with herbicides and harvesting; native plant removal; watercraft inspection; aquatic invasive species monitoring; plant density monitoring; surface water quality sampling, and purchase of two hand held GPS units to support management activities. The following document is a summary of the activities completed during the 2011 season, and should be considered a final document for year one (2011) of WDNR Project ACEI-095-11, and a final document for SEH/RLPRD agreement for 2011 services (RICLI 116510). This document should accompany the next reimbursement summary to be submitted by the RLPRD to the WDNR.

2.0 Curly-leaf Pondweed (CLP) Control Work

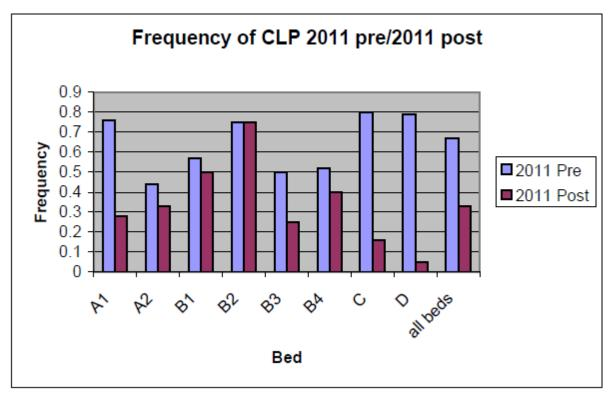
As recommended in the 2009 APM Plan, the RLPRD concentrated its 2011 early season efforts on removing as much as 80% of the annual growth of CLP (a non-native aquatic invasive species) from the lake using a combined approach of chemical herbicides in strategic areas, and large-scale aquatic plant harvesting. The RLPRD currently owns and operates three large weed harvesters and all three were used to remove approximately 139 tons of CLP from approximately 110 acres of the lake in 2011. Harvesting began on May 31, 2011 and continued through July 5th.

Aquatic herbicides are used to treat CLP along Lakeshore Drive (Appendix A, Map 1) in the main basin and at two locations in the south basin. South basin herbicide use allows the RLPRD to keep all three harvesters on the main basin of the lake during the active CLP harvesting period. Three harvesters allow for faster removal, better clean up of fragments, and less wear and tear on all three machines. Herbicide use along Lakeshore Drive improves the aesthetics of the lake shore area for visitors and during the mid June Aquafest Events.

Based on 2010 post treatment survey work and historic areas of CLP growth, SEH proposed an 2011 early season CLP chemical treatment of 58.55 acres along lake shore drive in the main basin of the lake and in two smaller beds in the south basin of the lake (Appendix A, Map 2). Pre-treatment survey work completed by Steve Schieffer of Ecological Integrity Service, LLC (EIS) in early May 2011, reduced the proposed treatment area to 41.56 acres (Appendix A, Map 3). The purpose of a pre treatment aquatic plant survey is to determine if the target plant (CLP) in present in enough quantity to warrant treatment. EIS evaluated 252 points within and near the proposed treatment area (Appendix A, Map 4).

Aquathol Super K, a granular formulation of the active ingredient endothall was applied by licensed pesticide applicators from Midwest Aquacare on May 19th, 2011. The herbicide was applied at 0.75 ppm in shallow water less than 5-ft deep, and at 1.0 ppm in deeper water. All pre treatment survey points and final herbicide application plans were completed by SEH. The total CLP removed from Rice Lake in 2011 was approximately 180 acres.

Post treatment survey work was completed by EIS approximately 4 wks later in late June. Survey results indicated a statistically significant reduction in CLP from pre treatment levels when all treatment areas are considered. However, only a couple of the beds had statistically significant changes when considered individually (Figure 1). Overall, the treatments were less effective in 2011 than in 2010 in several areas near Lakeshore Drive and additional CLP growth was documented outside of the 2011 treatment areas, in essence having been missed by the application.





Native plants did not appear to suffer greatly in 2011 as compared to the 2010 treatment. The frequency of occurrence was significantly lower from pre to post treatment for four species forked duckweed (*Lemna triscula*), wild celery (*Vallisneria Americana*), white water crowfoot (*Ranunculus aquatilis*), and Robbin's pondweed (*Potamogeton robbinsii*). This reduction could have been due to seasonal variations (plants still dormant) or sampling variation from one year to the next. It is unlikely due to herbicides (although could be) because the target species was not reduced very much in many areas. There was a significant increase in two species clasping pondweed (*Potamogeton richardsonii*) (clasping pondweed) and small pondweed (*Potamogeton pusillus*).

The concentrations used in 2011(0.75 and 1.0) were much lower than the concentration used in the 2010 treatment (1.50 ppm). It appears that the lower concentration in 2011 was less effective at killing CLP than in 2010. However, native plants in the treatment areas faired a bit better than they did in 2010. Recommended concentrations in the 2012 proposed treatment plan were modified accordingly (Appendix A, Map 5).

2.1 Landowner Removal of CLP

Several private landowners contributed a lot of time to physically remove CLP fragments washed ashore during the harvesting period.

2.2 CLP Turion Density Monitoring

Turion density sampling was completed by EIS in late July at 54 randomly generated points within the 41.5 acres chemically treated. Sediment samples were taken with a Ponar grab sampler. Turion densities were reduced in Bed C, remained essentially the same in Bed A, and increased slightly in Beds B and D (Figure 2). This is another indicator that the concentration used in 2011 was not high enough to provide the desired longer term reduction that is the goal of this project.

| Bed | Turion/m ² 2010 | Turions/m ² 2011 |
|---------------------|-------------------------------|--------------------------------|
| B (A1-A2 for 2011)) | 40.0 | 77.6 |
| A (B1-B4 for 2011) | 14.6 | 15.9 |
| C (same) | 140.0 | 80.0 |
| D (same) | 41.7 | 69.0 |

Figure 2 – 2011 Turion Density Results (EIS)

The EIS furnished report on the pre and post aquatic plant surveying that was done in support of this project, and results from the CLP turion monitoring are included in Appendix B.

3.0 Native Plant Management

A native plant/late season harvesting plan was completed by SEH for Rice Lake. It allowed nearly 65 acres of navigation channels varying in width from 20 to 160 ft. The total area harvested for navigation and nuisance relief was substantially less than what was planned for 2011. Several areas were not harvested including the west shore north of Lake Shore Drive,

the two narrower channels alongside the wider navigational channel again marked with buoys in 2011, and in Hanson's Bay in the south basin.

Due to excess growth of common waterweed (*Elodea Canadensis*) in the area between Fireworks Island and the west shore along Lakeshore Drive, an additional channel was established through that area midway through the season.

RLPRD employees and the AIS Coordinator monitored particularly dense areas of vegetation and tried to address land owner concerns. 287 hours were spent cleaning up shorelines and harvesting approximately 60 acre of navigational channels. Nearly 326 tons of aquatic plants were harvested from July 6th through September 15th, 2011. Wild celery, coontail, and elodea were the most frequently removed aquatic plants. Modifications were made to the 2012 native plant harvesting plan and can be seen in Appendix A on Map 5.

The final CLP and native plant harvesting report assembled by the RLPRD is included in Appendix C.

4.0 Purchase of two Handheld Garmin 76csx GPS Units

In order to support both harvesting and monitoring efforts, two handheld GPS units were purchased by the RLPRD in 2011. With the addition of these two devices, each harvester can now track it progress on the lake. In addition, the units are used to install and position the Channel Marking Buoys that mark the preferred route for high speed north-south traffic on the main body of the lake, and to track areas of dense aquatic plant growth or locations of plant samples taken from the lake.

5.0 AIS Education and Public Information

Several AIS education and information events were held by the RLPRD and attended by SEH. During Aquafest SEH participated in a panel discussion to answer question about the lake and its management. This discussion was scheduled as a part of a Lake Fair held at the Rice Lake City Park Band Shell off Lakeshore Drive. The Aquafest Parade was missed, but the Chetek Liberty Fest Parade was put in place of it. SEH participated in this parade along with the AIS Coordinator hired by the RLPRD. In 2011, the RLPRD was not allowed to be in the Rice Lake High School Homecoming Parade. SEH also participated in a radio interview with Sally B to support the 2011 Annual Meeting.

SEH was present at six RLPRD meetings in 2011, including the annual meeting. SEH was also present representing the RLPRD during a public meeting to discuss the newly formed City Stormwater Utility. Although not a part of this grant funded project, SEH also prepared two separate grant applications on behalf of the RLPRD in 2011, both were funded by the WDNR.

6.0 Final Notes

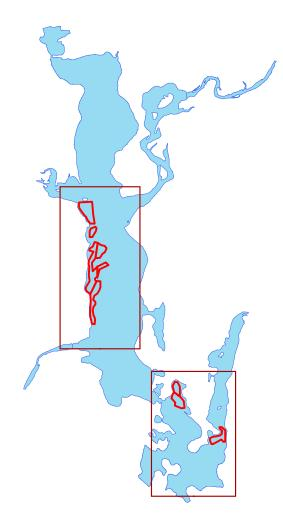
The role of SEH in this project is limited to providing the necessary aquatic plant chemical treatment and harvesting planning and recommendations to the RLPRD and assisting the RLPRD when they have questions and concerns. These services are complete for the 2011 season, but SEH will continue to provide these services in 2012.

DLB

Appendix A

Maps





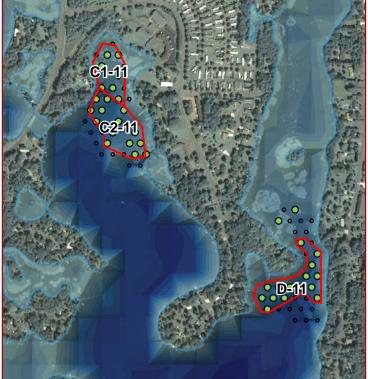
EXPLANATION



2011 Spring Treatment Area

2011 Spring Pre-treatment Survey

- Absent
- Present



| | | Mean | | Treatment | | |
|---------------------------|-------------------|--|---|--------------------------------|----------|--|
| Bed | Acreage | Depth (ft) | Substrate | Rate ^a (Ibs/acre) | Density | |
| A1-11 | 7.52 | 5.2 | Rock, sand | 17 | High | |
| A2-11 | 1.59 | 4.4 | Sand | 15 | High | |
| B1-11 | 10.08 | 4.5 | Rock and muck | 15 | Moderate | |
| B2-11 | 3.47 | 4.8 | Muck, rock | 16 | High | |
| B3-11 ^a | 1.60 | 9.0 | Muck, rock | 40 | Moderate | the flow of the second |
| B4-11 | 6.49 | 5.4 | Muck, rock | 18 | High | |
| C1-11 | 2.56 | 3.7 | Muck | 12 | High | 0 0.125 0.25 0.5 Miles |
| C2-11 | 4.18 | 7.1 | Muck | 23 | High | |
| D- 11 ^a | 4.07 | 8.1 | Muck | 36 | High | Ν |
| TOTAL | 41.56 | | | | | |
| ^a Treated at | 1.0 parts per | r million (ppi | n), all others at 0. | 75 ppm | | Ń |
| 11 | | (NAPP STREET, SUI LAKE, WI 54868 | | oject: RICLI Date: 5/9/2011 | 0044 | Rice Lake |
| SEH | PHO FAX WAT | NE: 715.236.4000 X: 715.234.4069 TS: 800.903.6970 ww.sehinc.com | Map by: JAM Projection: NAD 8 Source: WDNR, S | | | Curly-Leaf Pondweed Treatment Areas |
| | | | his map is a compilation of records, informati | | Barr | on County, Wisconsin |

This map is neither a legally recorded map nor a survey map and is not intended to be used as one. This map is a compilation of records, information, and data gathered from various sources listed on this map and is to be used for reference purposes only. SEH does not warrant that the Geographic Information System (GIS) Data used to prepare this map are error free, and SEH does not represent that the GIS Data can be used for navigational, tracking, or any other purpose requiring exacting measurement of distance or direction or precision in the depiction of geographic features. The user of this map acknowledges that SEH shall not be liable for any damages which arise out of the user's access or use of data provided.

Appendix B

Ecological Integrity Services 2011 Pre Post and CLP Turion Monitoring Report

Rice Lake, Barron County Wisconsin WBIC: 2103900

Herbicide Treatment Analysis Potamogeton crispus-(Curly-leaf pondweed)

2011

Prepared by: Ecological Integrity Service, LLC Amery, Wisconsin

Abstract

On May 17, 2011 an herbicide application targeting <u>Potamogeton crispus</u> (CLP) was completed on 41.56 acres on Rice Lake, Barron County Wisconsin. The dosage ranged from 0.75 ppm to 1.0 ppm. The effectiveness was mixed. A frequency and density increase occurred in all beds when compared to 2010, which had a highly effective treatment in 2010. A frequency reduction occurred in each bed when comparing the pre-treatment 2011 frequency to the post treatment 2011 frequency. Only two of the beds had a statistically significant reduction, but all bed frequencies combined also had a statistically significant reduction. A turion analysis showed an increase in turion density in 3 of 4 beds. Also, four species of native plants had a frequency reduction from 2010 to 2011.

Introduction

On May 17, 2011 eight beds of *Potamogeton crispus*-curly leaf pondweed (CLP) totaling 41.56 acres were treated with herbicide (endothall) (see figure 1). Prior to treatment, a pre-treatment survey was conducted at 252 predetermined sample points. The presence of CLP was recorded at each sample point, along with depth.

Approximately 4 weeks after treatment took place, a post-treatment survey was conducted. Each of the sample points used in the pre-treatment survey was used. The CLP density was recorded as well as the density of each native plant species found. Also, a turion analysis was completed at 52 random points within the eight beds (Beds A1-A2 and Beds B1-B4 were combined into two beds). A sediment sampler was used with one sample obtained at each sample point and screened for CLP turions. The turion density was then calculated on a per square meter basis.

To examine the effectiveness of an herbicide treatment, data collected one year prior to the treatment (post treatment of previous year) is compared to the post treatment survey of the treatment year. Because the treatment was very successful in 2010, the frequency and density of the CLP beds was minimal. Turions still remained in the treatment areas and after they germinate, the CLP can fill back into the treatment sites that the 2010 post treatment survey would not reflect. However, if the pre-treatment presence is compared to the post-treatment presence, effectiveness of treatment on that new growth can be evaluated. This is based on the premise that if the CLP frequency is high early in the season, this frequency should at the very least stay the same, or could possibly increase by post treatment survey time (with no treatment). If the frequency decreases or the CLP is gone from that sample point, we could deem the herbicide successful at that point. As a result, the CLP survey results from the post treatment survey in 2011 will be compared both to the 2010 post treatment survey and the 2011 pre-treatment survey.





| | | Mean | | Treatment | |
|--------|---------|------------|---------------|------------------|----------|
| Bed | Aoreage | Depth (ft) | Substrate | Rate* (Ibs/acre) | Density |
| A1-11 | 7.52 | 5.2 | Rock, sand | 17 | High |
| A2-11 | 1.59 | 4.4 | Sand | 15 | High |
| B1-11 | 10.08 | 4.5 | Rock and muck | 15 | Moderate |
| B2-11 | 3.47 | 4.8 | Muck, rock | 16 | High |
| B3-11* | 1.60 | 9.0 | Muck, rock | 40 | Moderate |
| B4-11 | 6,49 | 5.4 | Muck, rock | 18 | High |
| C1-11 | 2.56 | 3.7 | Muck | 12 | High |
| C2-11 | 4.18 | 7.1 | Muck | 23 | High |
| D-11* | 4.07 | 8.1 | Muck | 36 | High |
| TOTAL | 41.56 | | | | |

Figure 1: Treatment beds on Rice Lake for 2011 (created by Jake Macholl,SEH, Inc)

Pre-treatment survey

The pretreatement survey results are shown in figure 2. The green polygons are the treatment areas that were initially proposed. The survey resulted in many sample points where no CLP was found. As a result, the treatment areas were adjusted based upon this lack of CLP growth.

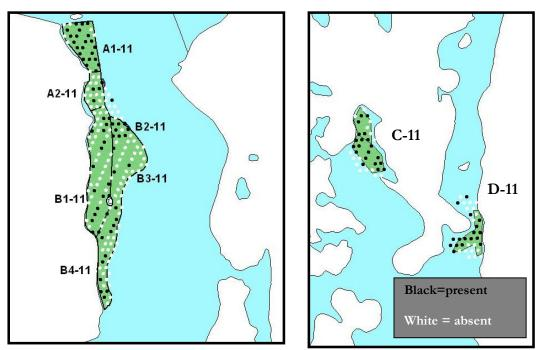


Figure 2: Maps with pre-treatment absence/presence data-initial proposed treatment.

Figure 3 shows the adjusted treatment areas with the pretreatment survey results included. This map shows the justification of the treatment adjustments.

Due to the adjustments, many sample points were now out of the treatment areas. The points inside of the treatment areas were the only ones used for the CLP treatment analysis. The points outside of the treatment areas can be used to help determine treatment areas in 2012, especially since many ended up having CLP growth in them.

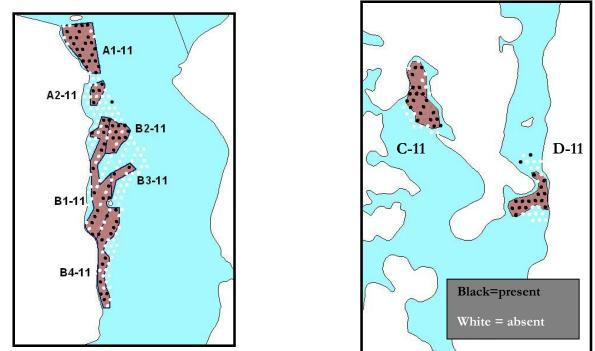


Figure 3: Maps with adjusted treatment beds based upon pre-treatment survey data.

Post treament survey

The post treatment survey shows an increase in CLP growth in beds A1, A2 and B1 thru B4 as compared to 2010. Beds C and D showed minor increases compared to 2010. However, there was frequency decreases in all beds when comparing the presence of CLP in the pre-treatment survey of 2011 to the post treatment survey of 2011.

An interesting observation is that there are a number of sample points outside of the adjusted treatment beds that had growth of CLP in the post treatment survey, that had no CLP present in the pre-treatment survey. There was a concern that the CLP may be missed in the pre-treatment survey, resulting in not treating areas that should be treated. However, based upon the water temperature of 52.7 to 53.7 degrees F as well as the size of the CLP sampled, the CLP that was going to grow should have been out of dormancy. However, it is obvious that the CLP appeared later even though it wasn't sampled. It is possible that the rake sample missed possible CLP. To reduce this chance an underwater camera is used in the pretreatment survey, but apparently this method missed the CLP also. Suggestions for avoiding this in the future are addressed in the discussion section.

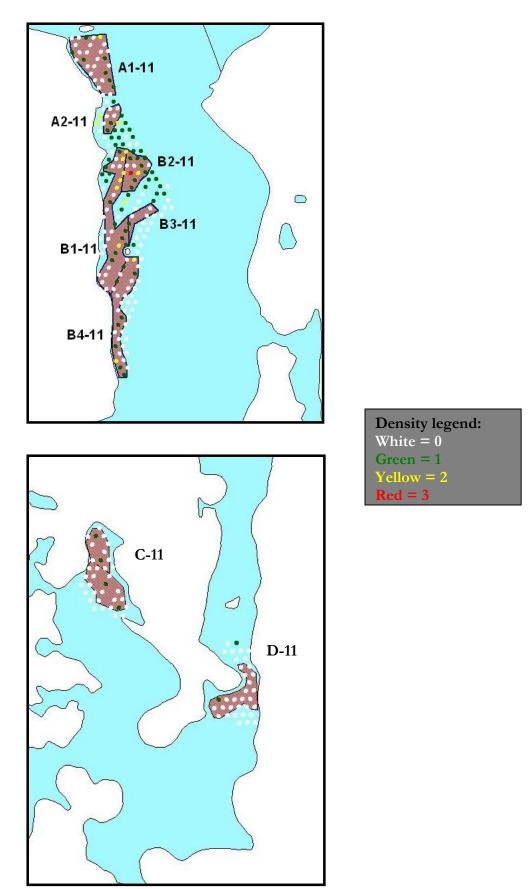


Figure 4: Map of post treatment survey with CLP density at each sample point.

| Bed | 2010 Freq | 2011 Freq* | Change |
|-----|-----------|------------|----------|
| Α | 0.02 | 0.49 | increase |
| В | 0.03 | 0.29 | increase |
| С | 0 | 0.16 | increase |
| D | 0 | 0.05 | increase |

*Bed A and Bed B for 2011 include points in Beds A1-A2 and B1-B4. *Table 1: Frequency data comparing beds in 2010 to 2011.*

As can be seen in table 1, the frequency increase in each bed from 2010 to 2011. However, since the frequency was so low following the 2010 treatment, the frequency couldn't really decrease much if at all.

| Bed | 2011 Pre | 2011 Post | Change | *Significant? |
|----------|----------|-----------|-----------|---------------|
| A1 | 0.76 | 0.28 | decrease | yes |
| A2 | 0.44 | 0.33 | decrease | no |
| B1 | 0.57 | 0.5 | decrease | no |
| B2 | 0.75 | 0.75 | no change | n/a |
| B3 | 0.5 | 0.25 | decrease | no |
| B4 | 0.52 | 0.4 | decrease | no |
| С | 0.8 | 0.16 | decrease | yes |
| D | 0.79 | 0.05 | decrease | yes |
| all beds | 0.67 | 0.33 | decrease | yes |

*Significance based upon chi-square analysis (yes indicates p<0.05) Table 2: Frequency data comparing pre-treatment frequency from 2011 to the post treatment survey 2011.

Table 2 shows that there was a reduction in frequency between the before treatment survey (pre) and the post treatment survey in 2011. Only Beds A1, C and D had statistically significant reductions. However, all beds together showed a statistically significant reduction, showing some effectiveness of the treatment. Figure 5 shows the difference graphically.

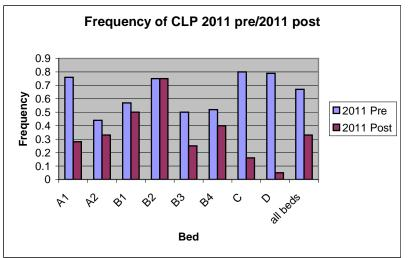


Figure 5: Graph showing frequency data comparison of pre and post treatment surveys 2011.

It is safe to assume that the density was higher in 2011 than in 2010, since the frequency was higher. Figure 6 shows this difference. The density is not recorded in the pre-treatment survey since the plants are so small and is not a valid comparison to when the CLP is at peak growth, thus potentially indicating invalid changes.

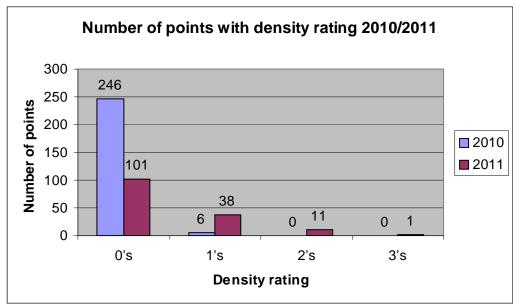


Figure 6: Graph showing the number of points with particular density rating 2010 and 2011.

| Native species | Number 2010 | Number 2 | 2011 | P value | Significant? | Change |
|--|-------------|----------|------|------------|--------------|--------|
| | | | | | | |
| Forked duckweed-Lemna triscula | 44 | | 6 | 1.5 X 10-8 | yes | - |
| Elodea- <i>Elodea canadensis</i> | 118 | | 132 | 0.21 | no | + |
| white-stem pondweed-Potamogeton praelongus | 0 | | 3 | 0.08 | no | + |
| water marigold-Bidens beckii | 1 | | 5 | 0.10 | no | + |
| Coontail-Ceratophyllum demersum | 106 | | 96 | 0.36 | no | - |
| Northern milfoil-Myriophyllum sibiricum | 18 | | 13 | 0.35 | no | - |
| Clasping pondweed-Potamogeton richardsonii | 2 | | 12 | 0.007 | yes | + |
| Wild celery-Vallesneria americana | 64 | | 31 | 0.0002 | yes | - |
| filamentous algae | 53 | | 33 | 0.017 | yes | - |
| flat stem pondweed—Potamogeton zosteriformis | 2 | | 5 | 0.25 | no | + |
| white water crowfoot-Ranunculus aquatilis | 14 | | 3 | 0.007 | yes | - |
| Robbin's pondweed-Potamogeton robbinsii | 19 | | 5 | 0.003 | yes | - |
| Nitella sp. | 1 | | 2 | 0.56 | no | + |
| water stargrass-Heteranthera dubia | 2 | | 1 | 0.56 | no | - |
| White water lily-Nymphaea odorata | 1 | | 3 | 0.32 | no | + |
| Chara sp. | 0 | | 2 | 0.16 | no | + |
| Slender elodea- <i>Elodea nutalli</i> | 0 | | 3 | 0.08 | no | + |
| small pondweed-Potamogeton pusillus | 0 | | 4 | 0.04 | ves | + |
| large leaf pondweed-Potamogeton amplifolius | 0 | | 1 | 0.32 | - | + |
| Sago pondweed-Stuckenia pectinatus | 0 | | 1 | 0.32 | no | + |
| Spatterdock-Nuphar variegata | 0 | | 3 | 0.08 | | + |

 Table 3: Frequency comparison and statistical analysis on native species 2010 and 2011.

Table 3 shows that there was a reduction in frequency (that was statistically significant) in four native species from 2010 to 2011. These species were *Lemna triscula* (forked duckweed), *Vallisneria Americana* (wild celery), *Ranunculus aquatilis* (white water crowfoot), and *Potamogeton robbinsii* (Robbin's pondweed) (we will not consider filamentous algae). This reduction could be due to seasonal variations (plants still dormant) or sampling variation from one year to the next. It is unlikely due to herbicides (although could be) because the target species was not reduced very much in many areas.

There was an increase in two species that was statistically significant. These were *Potamogeton richardsonii* (clasping pondweed) and *Potamogeton pusillus* (small pondweed).

Turion analysis

The turion analysis reveals that there was a reduction in turion density in Bed C. In Beds A, B and D there was actually an increase in turion density (only very slight in Bed A, which remained almost the same). A reduction in Bed C is a good sign of after two years of treatment. Bed A remains relatively the same after the third year of treatment. An increase in turions reinforces that treatment did not stop turion production in this year in these beds.

| Bed | Turion/m ² 2010 | Turions/m ² 2011 |
|---------------------|-------------------------------|--------------------------------|
| B (A1-A2 for 2011)) | 40.0 | 77.6 |
| A (B1-B4 for 2011) | 14.6 | 15.9 |
| C (same) | 140.0 | 80.0 |
| D (same) | 41.7 | 69.0 |

Table 4: Turion density for 2010 and 2011 by bed.

Discussion

The 2011 CLP treatment analysis shows the effectiveness of the herbicide treatment was mixed. When comparing the post treatment frequency in 2010 to the post treatment frequency in 2011, there was a substantial increase. Since the frequency in 2010 was so low in each bed, it would be invalid to expect a reduction in 2011. However if the treatment were more effective, the frequency in 2011 would be closer to 2010. The pre-treatment survey 2011 did show that the CLP growth returned, since the frequency of CLP increased from the summer of 2010. This is common since turions germinate from the previous years plants. When comparing the post treatment 2011 to the pre-treatment of the same year, there was a reduction in all beds, with only three beds showing a statistically significant reduction. The reduction was also statistically significant when considering all beds, largely due to beds C and D substantial CLP reduction.

Another observation not shown in the data tables provided is the fact that numerous sample points (approximately 30) outside of the treatment area had no CLP present in the pre-treatment survey, only to be present in the post treatment survey. To avoid this happening in the future, the post treatment map from 2011 should be used in conjunction with the pre-treatment map in 2012 to determine treatment area. It is probably safe to assume that if a sample point has CLP after treatment, that it will return in the vicinity in the spring of 2012.

Turion analysis shows a slight increase in turions in Bed A, a larger increase in Bed D and and larger increase in Bed D. Bed C was the only bed that showed a decrease in turion density. A reduction in turions should reduce new CLP growth the following year. An increase in turion density would predict an increase in CLP growth the next year. Since the CLP reduction was less substantial in 2011, it would be consistent to see turion density to also increase since more plants survived and were able to produce new turions. This result is a setback in CLP treatment since there could now be more CLP to kill in the future. There appears to be a correlation between treatment effectiveness and turion density, with a long-term goal of reducing turion density to near zero.

The native plant community did have four species with a significantly lower frequency in 2011 than in 2010. Since the treatment was only somewhat effective on the target species, it is more likely that this is the result of seasonal variation and/or sample location differences. A whole lake PI survey may be a better indicator of any native plant changes in the future.

| | | | | | | | F | | uns | | | ino | | | | | ü | | | | | | ius | |
|----|----------|----------------------------|------------------------------|-------------|-----------|----------|------------------------|------------|------------------------|-----------------------|-------------------|--------------------------|----------------------|---------|-----------|----------------|-----------------------|----------------|------------------|------------------|--------------------|----------------------|-------------------------|----------------------|
| | | | | | | | Myriophyllum sibiricum | s | Ceratophyllum demersum | Vallesnaria americana | | Potamogeton richardsonii | Ranunculus aquatilis | | | | Potamogeton robbinsii | | | e | e | Potamogeton pusillus | Potamogeton amplifolius | tus |
| | | | | | | | idi | canadensis | de | eric | Filamentous algae | ich | luat | | | | ldo | - | ata | Nymphaea odorata | Heteranthera dubia | sno | dme | Stuckenia pectinatus |
| | | | | | | | E E | ade | m | am | s al | n r | aç | | | ij | n r | Lemna triscula | Nuphar variegata | oqc | ao | d uo | n é | ect |
| | | | | | | | Ę | ané | lý | ria | ino | etc | Ius | ġ | ~ | Elodea nutalli | etc | isc | ari | 9 8 (| her | etc | etc | a p |
| | | | | | e | ost | (ya | | /dc | ina | ent | ő | JCL | a sp. | sp | an | Jog | a tı | ar v | ha | ant | õ | ő | eni |
| | | | | | <u>с</u> | <u>с</u> | rio | de | rati | les | me | tan | Inu | ella | ara | de | tan | nn | phé | du | tera | tan | tan | ick |
| Pt | Lat | | Long | Depth | o CLP Pre | CLP Post | My | Elodea | Cel | Val | E | Po | Rai | Nitella | Chara sp. | Еo | Poi | гөл | NU | Ň | Hei | Po | δ | Stu |
| | 1 | 45.48893800 | -91.71027300 | 14.3 | 0 | 0 | | | | | | | | | | | | | | | | | | |
| | 2 | 45.48894400 | -91.70988300 | 14.4 | 0 | 0 | | | | | | | | | | | | | | | | | | |
| | 3 | 45.48895000 | -91.70949300 | 10.5 | 0 | 0 | | | | | | | | | | | | | | | | | | |
| | 4 | 45.48919800 | -91.71125600 | 9.9 | 1 | 0 | | | | | | | | | | | | | | | | 1 | | |
| | 5 | 45.48920400 | -91.71086600 | 12 | 0 | 0 | | | | | | | | | | | | | | | | | | |
| | 6 | 45.48921000 | -91.71047600 | 13.3 | 0 | 0 | | | | | | | | | | | | | | | | | | |
| | 7 | 45.48921500 | -91.71008600 | 13.1 | 0 | 0 | | 1 | | | | | | | | | | | | | | | | |
| | 8 | 45.48922100 | -91.70969600 | 8.7 | 0 | 0 | | | | | 1 | | | | | | | | | | | | | |
| | 9 | 45.48946900 | -91.71145900 | 5.1 | 1 | 0 | | 1 | | | | | | 1 | 1 | | | | | | | | | |
| | 10 | 45.48947500 | -91.71106900 | 8 | 1 | 0 | | | | | | | | | | | | | | | | | | |
| | 11 | 45.48948100 | -91.71067900 | 7 | 1 | 0 | | 2 | | | | | | | | | 1 | | | | | | | |
| | 12 | 45.48948700 | -91.71028900 | 10.2 | 0 | 0 | | | | | | | | | | | | | | | | | | |
| | 13 | 45.48949200 | -91.70989900 | 10.6 | 0 | 0 | | 1 | 1 | | | | | | | | | 1 | | | | | | |
| | 14 | 45.48949800 | -91.70951000 | 8.2 | 1 | 0 | | | 1 | | | | | | | | | | | | | | | |
| | 15 | 45.48974600 | -91.71127200 | 5.5 | 1 | 1 | | 2 | | | | | | | | | | | | | | | | |
| | 16 | 45.48975200 | -91.71088200 | 6.7 | 1 | 0 | | 1 | | | | | | | | 1 | | | | | | | | |
| | 17 | 45.48975800 | -91.71049300 | 6.6 | 1 | 0 | | 2 | | | | | | | | | | | | | | | | |
| | 18 | 45.48976400 | -91.71010300 | 8 | 1 | 0 | | 2 | | | 1 | | | | | | | | | | | | | |
| | 19 | 45.48977000 | -91.70971300 | 7.8 | 1 | 0 | | 1 | 1 | | 1 | | | | | | | | | | | | | |
| | 20 | 45.49004100 | -91.70991600 | 8.1 | 1 | 0 | | 2 | | | 1 | | | | | | 1 | | | | | | | |
| | 21 | 45.49004700 | -91.70952600 | 7.6 | 1 | 0 | | 1 | | | 1 | | | | | | | | | | | | | |
| | 22 | 45.49031800 | -91.70972900 | 7.7 | 1 | 0 | | 1 | | | | | | | | | | | | | | | | |
| | 23 | 45.49058900 | -91.70993300 | 6.8 | 0 | 0 | | 1 | | | | | | | | | | | | | | | | |
| | 24 | 45.49059500 | -91.70954300 | 6.2 | 1 | 0 | | | 1 | | | | | | | | | 1 | | | | 1 | | |
| | 25 | 45.49086100 | -91.71013600 | 7.3 | 1 | 0 | | | 1 | | | | | | | | | | | | | | | |
| | 26 | 45.49086700 | -91.70974600 | 5.3 | 0 | 0 | | 1 | 1 | 1 | | | | | | | | | | | | | | |
| | 27 | 45.49113200 | -91.71033900 | 4.9 | 0 | 0 | | 1 | 1 | | | | | | | | | | | | | | | |
| | 28 | 45.49113800 | -91.70994900 | 5.6 | 0 | 0 | | 2 | | | | | | | | | | | | | | | | |
| | 29 | 45.49139800 | -91.71093200 | 3.4 | 1 | 0 | 1 | | 1 | | | | | 1 | | | | 1 | 1 | | | | - | |
| | 30 | 45.49140300 | -91.71054200 | 3.7 | 0 0 | 0_0 | | 1 | 2 | | | | | | | | | | | | | | 1 | |
| | 31 | 45.49140900 | -91.71015200 | 5.3 | | | | 1 | | | | | | | | | | | | | | | | |
| | 32 | 45.49141500 | -91.70976300 | 5 | 0 | 0 | | | 1 | | | 4 | | | | | 1 | | | | | | | |
| | 33 34 | 45.49167500 45.49168100 | -91.71074600 -91.71035600 | 3.3 3.8 | 0 1 | 0 | 1 | 2 | 1 | | | 1 | | | | | 1 | | | | | | | |
| | 34 | 45.49168100 | -91.71035600 | 3.8 | 1 | · · · | - 1 | 1 | | | | | | | | | 1 | | | | | | | |
| | | 45.49269000 | -91.71584800 | | 0 | - | | | | | | | | | | | | | | | | | | |
| | 37 | 45.49269600 | -91.71584800 | 10 1 | 0 | 0 | | | | | | | | | | | | | | | | | | |
| | 37 38 | 45.49294900 | -91.71683100 | 13.1 6.3 | 0 | 0 | | | | | | | | | | | | | | | | | | |
| | 38 | 45.49295500 | -91.71683100 | 6.3 | 0 | 0 | | 3 | | | | | | | | | | | | | | | | |
| | 40 | 45.49296100 | -91.71605100 | 5.7 | 1 | 1 | | 3 | 1 | | | | | | | | | | | 1 | | | | |
| L | 40 | +0.+9280100 | -31.71005100 | 5.7 | | 1 | | I | | | | | | | | | | | | 1 | | | | |

| Lat Long Depth 1 | Heteranthera dubia Heteranthera dubia Potamogeton pusillus Potamogeton amplifolius Stuckenia pectinatus |
|---|---|
| $ \begin{array}{ c c c c c c c c c c c c c c c c c c c$ | |
| $ \begin{array}{ c c c c c c c c c c c c c c c c c c c$ | |
| $ \begin{array}{ c c c c c c c c c c c c c c c c c c c$ | |
| $ \begin{array}{ c c c c c c c c c c c c c c c c c c c$ | |
| $ \begin{array}{ c c c c c c c c c c c c c c c c c c c$ | |
| 46 45.49349200 -91.71762700 11.6 0 0 1 | |
| $ \begin{array}{c c c c c c c c c c c c c c c c c c c $ | |
| 48 45.49350400 -91.71684700 5.8 1 0 3 1 1 1 1 | |
| 49 45.49351500 -91.71606800 3.8 1 0 1 1 0 1 0 1 0< | |
| 50 45.49376300 -91.71783100 9.9 0 0 1 1 0 1 0 1 0 1 0< | |
| 51 45.49376900 -91.71744100 9.1 1 0 1 0< | |
| 52 45.49378100 -91.71666100 8 1 <td></td> | |
| 53 45.49404000 -91.71764400 6.8 1 0 2 1 0< | |
| 54 45.49404600 -91.71725400 7.7 1 0 1 1 0< | |
| 55 45.49405800 -91.71647400 3.3 1 0 3 1 0< | |
| 56 45.49431800 -91.71745700 6.5 1 0 1 1 0< | |
| 57 45.49432300 -91.71706700 7.6 1 0 1 1 0 0 0 58 45.49432900 -91.71667800 5.5 1 0 1 1 0 | |
| 58 45.49432900 -91.71667800 5.5 1 0 1 | |
| | |
| 59 45.49433500 -91.71628800 2.5 0 0 1 1 1 1 | |
| | |
| 60 45.49459500 -91.71727100 5 1 0 2 1 | |
| 61 43.49400100 -91.71680100 4.6 1 1 1 1 62 45.49460600 -91.71649100 2.4 0 0 1 <td< td=""><td></td></td<> | |
| | |
| | |
| 64 45.49514300 -91.71728700 3.2 1 0 2 1 <td></td> | |
| 65 45.49515500 -91.71650600 1.9 0 0 0 1 <th1< th=""> <th1< th=""> <th1< th=""></th1<></th1<></th1<> | 1 |
| 66 45.49541400 -91.71749100 2.1 0 0 1 <td></td> | |
| 67 45.49542000 -91.71710100 2.4 1 1 1 1 1 68 45.49542600 -91.71671100 2.2 1 0 1 1 1 1 1 | |
| 68 43.49342000 -91.71671100 2.2 1 0 1 <td></td> | |
| 69 45.49569700 -91.71691400 2.5 0 0 1 <th1< th=""> <th1< th=""> <th1< th=""></th1<></th1<></th1<> | |
| 70 45.50181300 -91.72978000 3.7 0 1 2 1 <th1< th=""> <th1< th=""> <th1< th=""> <th1< th=""></th1<></th1<></th1<></th1<> | |
| 71 45.50208500 -91.72998500 4.3 1 <th1< th=""> <th1< th=""> <th1< th=""> <th1< th=""></th1<></th1<></th1<></th1<> | |
| 72 45.50209100 -91.72959500 9.2 0 <th0< td="" th<=""><td></td></th0<> | |
| 73 45.50235000 -91.73018700 2.6 1 2 1 <td></td> | |
| 74 45.50236200 -91.72979700 7.9 1 0 1 1 75 45.50263300 -91.73000000 7.9 0 0 1 <td< td=""><td></td></td<> | |
| 75 45.50263300 -91.73000000 7.9 0 <td></td> | |
| 76 45.50285900 -91.72961000 10.7 0 <th0< t<="" td=""><td></td></th0<> | |
| 17 45.50290500 -91.73020400 3 1 <th1< th=""> <th1< th=""> 1 <th1< th=""></th1<></th1<></th1<> | |
| 78 45.50291000 -91.72981400 10 0 0 1 <th1< th=""> 1 <th1< th=""> <th1< th=""></th1<></th1<></th1<> | |
| 80 45.50318800 -91.72962700 10.7 0 0 | |

| | | | | | | | ibiricum | sis | Ceratophyllum demersum | ricana | ae | Potamogeton richardsonii | latilis | | | | ibbinsii | | ta | 'ata | ıbia | usillus | Potamogeton amplifolius | natus |
|----|-----|-------------|--------------|-------|-----------|----------|------------------------|--------------|------------------------|-----------------------|-------------------|--------------------------|----------------------|---------|-----------|----------------|-----------------------|----------------|------------------|------------------|--------------------|----------------------|-------------------------|----------------------|
| | | | | | Ð | ost | Myriophyllum sibiricum | a canadensis | mllyhdo | Vallesnaria americana | Filamentous algae | ogeton ri | Ranunculus aquatilis | ı sp. | sp. | Elodea nutalli | Potamogeton robbinsii | Lemna triscula | Nuphar variegata | Nymphaea odorata | Heteranthera dubia | Potamogeton pusillus | logeton a | Stuckenia pectinatus |
| Pt | | Lat | Long | Depth | o CLP Pre | CLP Post | Myriol | Elodea | Cerato | Valles | Filame | Potam | Ranur | Nitella | Chara sp. | Elode | Potam | Lemna | Nupha | Nymp | Hetera | Potam | Potam | Stuck |
| | 81 | 45.50345300 | -91.73022000 | 2.4 | 0 | 0 | - | | | 1 | - | | 1 | - | - | | | | - | | - | | | - |
| | 82 | 45.50345900 | -91.72983000 | | 0 | 0 | | | | | | | | | | | | | | | | | | |
| | 83 | 45.50373000 | -91.73003400 | | | 1 | | 1 | | 1 | | | | | | | | | | | | | | |
| | 84 | 45.50373600 | -91.72964400 | | 0 | 0 | | | | | | | | | | | | | | | | | | |
| | 85 | 45.50400700 | -91.72984700 | | 1 | 1 | | | | 1 | | | | | | | | | | | | | | |
| | 86 | 45.50401300 | -91.72945700 | | | 0 | | | 1 | | | | | | | | | | | | | | | |
| | 87 | 45.50427900 | -91.73005100 | | 0 | 0 | 1 | 1 | | | | | | | | | | | | | | | | |
| | 88 | 45.50428500 | -91.72966100 | 6.9 | 0 | 0 | | | | | | | | | | | | | | | | | | |
| | 89 | 45.50429000 | -91.72927100 | | | 0 | | | | | | | | | | | | | | | | | | |
| | 90 | 45.50455600 | -91.72986400 | 6.5 | 0 | 0 | | | | | | | | | | | | | | | | | | |
| | 91 | 45.50456200 | -91.72947400 | | | 0 | | | | | | | | | | | | | | | | | | |
| | 92 | 45.50456800 | -91.72908400 | | | 0 | | | | | | | | | | | | | | | | | | |
| | 93 | 45.50482700 | -91.73006700 | | | 0 | 1 | 1 | 1 | | | | | | | | | | | | | | | |
| | 94 | 45.50483300 | -91.72967700 | | | 0 | | 1 | 1 | | | | | | | | | | | | | | | |
| | 95 | 45.50483900 | -91.72928700 | 7.3 | 0 | 0 | | 1 | 1 | | | | | | | | | | | | | | | |
| | 96 | 45.50509200 | -91.73066100 | 2.6 | | 0 | | 3 | | | | | | | | | | | | | | | | |
| | 97 | 45.50509800 | -91.73027100 | 3.6 | 1 | 0 | | 3 | | | | | | | | | | | | | | | | |
| | 98 | 45.50511000 | -91.72949100 | 6.9 | 1 | 0 | | 1 | | | | | | | | | | | | | | | | |
| | 99 | 45.50511600 | -91.72910100 | | | 0 | | | | | | | | | | | | | | | | | | |
| | 100 | 45.50536400 | -91.73086400 | | | 0 | | 3 | | | | | | | | | | | | | | | | |
| | 101 | 45.50537600 | -91.73008400 | | | 1 | | | | | | | | | | | | | | | | | | |
| | 102 | 45.50538700 | -91.72930400 | | 1 | 0 | | | | | | | | | | | | | | | | | | |
| | 103 | 45.50539300 | -91.72891400 | | | 0 | | | 1 | | | | | | | | | | | | | | | |
| | 104 | 45.50563500 | -91.73106800 | | | 0 | | 3 | | | | | | | | | | | | | | | | |
| | 105 | 45.50564100 | -91.73067800 | | 1 | 0 | | 2 | | | 1 | | | | | | | | | | | | | |
| | 106 | 45.50565300 | -91.72989800 | | 0 | 0 | | 2 | 1 | | | | | | | | | | | | | | | |
| | 107 | 45.50566500 | -91.72911800 | 6.8 | | 1 | | | | | | | | | | | | | | | | | | |
| | 108 | 45.50591800 | -91.73049100 | | | 0 | | 3 | | | | | | | | | | | | | | | | |
| - | 109 | 45.50593000 | -91.72971100 | | | 1 | | | | 1 | | 1 | | | | | | | | | | | | |
| | 110 | 45.50594200 | -91.72893100 | | | 0 | | 1 | 1 | | | | | | | | | | | | | | | |
| | 111 | 45.50619500 | -91.73030400 | | 1 | 1 | | 1 | | 1 | | | | | | | | | | | | | | |
| | 112 | 45.50620700 | -91.72952400 | | 0 | 0 | | | | | | 1 | | | | | | | | | | 1 | | |
| | 113 | 45.50621300 | -91.72913400 | | | 2 | | | 1 | | | | | | | | | | | | | | | |
| | 114 | 45.50621900 | -91.72874400 | | | 0 | | | | | | | | | | | | | | | | | | |
| | 115 | 45.50646100 | -91.73089800 | | | 0 | | 2 | | | | | | | | | | | | | | | | |
| | 116 | 45.50647200 | -91.73011800 | | | 1 | | 1 | | 1 | | | | | | | | | | | | | | |
| | 117 | 45.50649000 | -91.72894800 | | | 0 | | 1 | | | | | | | | | | | | | | | | |
| | 118 | 45.50673800 | -91.73071100 | | | 0 | | 2 | | 1 | 1 | | | | | | | | | | | | | |
| | 119 | 45.50675000 | -91.72993100 | | | 2 | | 2 | | | | | | | | | | | | | | | | |
| | 120 | 45.50675600 | -91.72954100 | | | 1 | | 1 | | 1 | | | | | | | | | | | | | | |

| Ī | | | | | | | icum | | Ceratophyllum demersum | ana | | Potamogeton richardsonii | lis | | | | insii | | | | | lus | Potamogeton amplifolius | sr |
|---|-----|-------------|--------------|-------|-----------|----------|------------------------|------------|------------------------|-----------------------|-------------------|--------------------------|----------------------|---------|----------|---------|-----------------------|----------------|------------------|------------------|--------------------|----------------------|-------------------------|----------------------|
| | | | | | | | Myriophyllum sibiricum | canadensis | m den | Vallesnaria americana | Filamentous algae | ı richa | Ranunculus aquatilis | | | į | Potamogeton robbinsii | la | gata | Nymphaea odorata | Heteranthera dubia | Potamogeton pusillus | Idme | Stuckenia pectinatus |
| | | | | | | t. | yllun | anac | hyllu | ıria a | snou | jetor | ilus à | ġ | Ġ | nutalli | jetor | Lemna triscula | Nuphar variegata | ea 0(| thera | jetor | jetor | ia pe |
| | | | | | o CLP Pre | CLP Post | ioph | lea c | atopi | esna | men | Some | nncı | lla sp. | Chara sp | lea r | gome | ma t | har | pha | erant | Some | Some | ken |
| F | Pt | Lat | Long | Depth | CLP | CLP | Myr | Elodea | Cera | Vall | Fila | Pot | Ran | Nitella | Cha | Elodea | Potz | Lem | Nup | Nyn | Hett | Poté | Pot | Stuc |
| | 121 | 45.50676100 | -91.72915100 | 8 | 0 | 1 | | | | | | | | | | | | | | | | | | |
| | 122 | 45.50676700 | -91.72876100 | | 0 | 0 | | 1 | | | | | | | | | | | | | | | | - |
| | 123 | 45.50700900 | -91.73091500 | | 0 | 0 | | 1 | | | | | | | | | | | | | | | | |
| | 124 | 45.50701500 | -91.73052500 | | | 0 | | 3 | | | | | | | | | | | | | | | | |
| | 125 | 45.50702700 | -91.72974500 | 2.5 | 0 | 1 | 1 | 1 | | 1 | | | | | | | | | | | | | | |
| | 126 | 45.50703900 | -91.72896500 | 9.7 | 0 | 0 | | | | | | | | | | | | | | | | | | |
| | 127 | 45.50704500 | -91.72857500 | | | 0 | | | | | | | | | | | | | | | | | | |
| | 128 | 45.50728600 | -91.73072800 | 3.2 | 0 | 0 | | 2 | | | | | | | | | | | | | | | | |
| | 129 | 45.50729200 | -91.73033800 | 2.6 | 0 | 0 | | 3 | 1 | | | | | | | | | | | | | | | |
| | 130 | 45.50730400 | -91.72955800 | 6.4 | 1 | 1 | | 1 | 1 | | | | | | | | | | | | | | | |
| | 131 | 45.50731600 | -91.72877800 | 9.7 | 0 | 0 | | | | | | | | | | | | | | | | | | |
| | 132 | 45.50732200 | -91.72838800 | 10.6 | 0 | 0 | | | | | | | | | | | | | | | | | | |
| | 133 | 45.50756900 | -91.73015100 | 3.3 | 0 | 1 | | 3 | 1 | | | | | | | | | | | | | | | |
| | 134 | 45.50758100 | -91.72937100 | 6.9 | 0 | 1 | | 1 | 1 | | | | | | | | | | | | | | | |
| | 135 | 45.50759300 | -91.72859100 | 9.8 | 0 | 0 | | | | | | | | | | | | | | | | | - | |
| | 136 | 45.50759900 | -91.72820100 | 10.6 | 0 | 0 | | | | | | | | | | | | | | | | | | |
| | 137 | 45.50783500 | -91.73074500 | 3.3 | 0 | 0 | | 3 | | | | | | | | | | | | | | | | - |
| Γ | 138 | 45.50784700 | -91.72996500 | 5.1 | 0 | 0 | | 1 | 1 | | | | | | | | | | | | | | | |
| | 139 | 45.50785800 | -91.72918500 | 7.1 | 1 | 0 | | | | | | | | | | | | | | | | | | - |
| | 140 | 45.50787000 | -91.72840500 | | 0 | 0 | | | | | | | | | | | | | | | | | | |
| - | 141 | 45.50787600 | -91.72801500 | | | 0 | | | | | | | | | | | | | | | | | - | |
| | 142 | 45.50788200 | -91.72762500 | | 0 | 0 | | | | | | | | | | | | | | | | | - | - |
| | 143 | 45.50811200 | -91.73055800 | 2.1 | 1 | 0 | | 3 | 1 | | | | | | | | | | | | | | | |
| | 144 | 45.50812400 | -91.72977800 | 5.8 | 0 | 1 | | 1 | 1 | | | | | | | | | | | | | | | |
| Ē | 145 | 45.50813600 | -91.72899800 | | 0 | 0 | | | 1 | | | | | | | | | | | | | | | |
| F | 146 | 45.50814700 | -91.72821800 | | 1 | 0 | | 1 | | | | | | | | | | | | | | | | |
| F | 147 | 45.50815900 | -91.72743800 | 10.4 | 0 | 0 | | | | | | | | | | | | | | | | | | |
| F | 148 | 45.50816500 | -91.72704800 | | | 0 | | | | | | | | | | | | | | | | | | |
| F | 149 | 45.50838900 | -91.73037200 | | 0 | 1 | | 2 | | | | | | | | | | | | | | | | |
| Ē | 150 | 45.50840100 | -91.72959200 | | 0 | 2 | | | | | | | | | | | | | | | | | | |
| | 151 | 45.50841300 | -91.72881200 | | | 0 | | | | | | | | | | | | | | | | | | |
| F | 152 | 45.50842500 | -91.72803200 | | | 1 | | 1 | | | | | | | | | | | | | | | | |
| F | 153 | 45.50843600 | -91.72725200 | | 0 | 0 | | | | | | | | | | | | | | | | | | |
| F | 154 | 45.50866600 | -91.73018500 | | | 0 | 1 | 2 | | | | | | | | | | | | | | | | |
| F | 155 | 45.50867800 | -91.72940500 | | | 1 | | 1 | 2 | | | | | | | | | | | | | | | |
| F | 156 | 45.50869000 | -91.72862500 | | | 0 | | 1 | 1 | | | | | | | | | | | | | | | |
| F | 157 | 45.50870200 | -91.72784500 | | | 1 | | 1 | | | | | | | | | | | | | | | | |
| F | 158 | 45.50870800 | -91.72745500 | | | 1 | | 1 | 1 | | | | | | | | | | | | | | | |
| F | 159 | 45.50893200 | -91.73077800 | | | 0 | | 1 | 3 | | | | | | | | | | | | | | | |
| F | 160 | 45.50894300 | -91.72999800 | | | 2 | | | 2 | | | | | | | | | | | | | | | |

| | | | | | | | una | | Ceratophyllum demersum | na | | Potamogeton richardsonii | ,s | | | | ısii | | | | | SI | Potamogeton amplifolius | s |
|----|-----|-------------|--------------|-------|-----------|----------|------------------------|------------|------------------------|-------------|-------------------|--------------------------|----------------------|---------|----------|---------|-----------------------|----------------|------------------|----------|--------------------|----------------------|-------------------------|----------------------|
| | | | | | | | Myriophyllum sibiricum | canadensis | dem | americana | gae | ichar | Ranunculus aquatilis | | | | Potamogeton robbinsii | | ta | odorata | Heteranthera dubia | Potamogeton pusillus | mpli | Stuckenia pectinatus |
| | | | | | | | m s | Iap | E S | ame | Filamentous algae | u u | aq | | | III | 2 4 | ula | Nuphar variegata | opo | ad | du | na | ecti |
| | | | | | | | 'nĮ | ana | ll/ | ia | sno | eto | lus | ċ | | nutalli | eto | Lemna triscula | ari | 5a C | her | eto | eto | a p |
| | | | | | Ð | ost | (ho | | 4dc | nai | ente | bou | ncu | i sb | ds | a n | bo | a tr | ar v | hae | anti | bo | bou | eni |
| | | | | | <u>с</u> | Č. | io | dei | atc | les | ž | am | Inc | ella | ara | dei | am | nné | ohe | du | era | am | am | cke |
| Pt | La | t L | ong | Depth | L CLP Pre | CLP Post | ١Ŋ | Elodea | Cer | Vallesnaria | Fila | Pot | Rar | Nitella | Chara sp | Elodea | Pot | Len | luγ | Nymphaea | Het | Pot | Pot | Stu |
| | 161 | 45.50895500 | -91.72921800 | | 1 | 1 | | | - | 1 | _ | - | | | - | | - | 1 | - | - | - | _ | | |
| | 162 | 45.50896700 | -91.72843800 | 7.1 | 0 | 1 | | | 1 | | | | | | | | | | | | | | | |
| | 163 | 45.50897900 | -91.72765800 | 7.5 | 0 | 1 | | | | | | | | | | | | | | | | | | - |
| | 164 | 45.50898500 | -91.72726800 | 10.1 | 0 | 0 | | | | | | | | | | | | | | | | | | |
| | 165 | 45.50920900 | -91.73059200 | 3.2 | 0 | 1 | | | 2 | | | | | | | | | | | | | | | |
| | 166 | 45.50922100 | -91.72981200 | 2.9 | 1 | 2 | | | 1 | | | | | | | | | | | | | | | |
| | 167 | 45.50923200 | -91.72903200 | 2.3 | 0 | 1 | | 1 | | | | 1 | | | | | | | | | | | | |
| | 168 | 45.50924400 | -91.72825200 | 7 | 0 | 1 | | 1 | | | | | | | | | | | | | | | | |
| | 169 | 45.50925000 | -91.72786200 | 6.7 | 0 | 1 | | 1 | | | | | | | | | | | | | | | | |
| | 170 | 45.50948000 | -91.73079500 | 2.6 | 0 | 1 | 1 | 1 | | | | 1 | | | | | | | | | | | | |
| | 171 | 45.50948600 | -91.73040500 | 3.2 | 0 | 1 | | | 2 | | | | | | | | | | | | | | | |
| | 172 | 45.50949800 | -91.72962500 | 3 | 0 | 2 | | | 1 | | | | | | | | | | | | | | | |
| | 173 | 45.50950400 | -91.72923500 | 2.9 | 1 | 3 | | | | | | | | | | | | | | | | | | |
| | 174 | 45.50951000 | -91.72884500 | 3.8 | 1 | 2 | | | 2 | 1 | | | | | | | | | | | | | | |
| | 175 | 45.50951600 | -91.72845500 | 5.8 | 1 | 1 | | | 1 | | | | | | | | | | | | | | | |
| | 176 | 45.50952100 | -91.72806500 | 6.6 | 0 | 1 | | | | | | | | | | | | | | | | | | |
| | 177 | 45.50975700 | -91.73060900 | 2.6 | 1 | 1 | | | 1 | | | | | | | | | | | | | | | |
| | 178 | 45.50976300 | -91.73021900 | 4.2 | 0 | 0 | | | | | 1 | | | | | | | | | | | | | |
| | 179 | 45.50976900 | -91.72982900 | 4 | 1 | 0 | | 1 | 2 | | | | | | | | | | | | | | | |
| | 180 | 45.50977500 | -91.72943900 | 4.8 | 0 | 0 | | | 2 | | | | | | | | | | | | | | | |
| | 181 | 45.50978100 | -91.72904900 | 3.9 | 1 | 0 | | | | | | | | | | | | | | | | | | |
| | 182 | 45.50978700 | -91.72865900 | 3.8 | 0 | 1 | | 1 | 1 | | | | | | | | | | | | | | | |
| | 183 | 45.50979300 | -91.72826900 | 4.8 | 1 | 0 | 1 | 1 | | 1 | | | | | | | | | | | | | | |
| | 184 | 45.51003400 | -91.73042200 | 3.3 | 0 | 1 | | 1 | 1 | | 1 | | | | | | | | | | | | | |
| | 185 | 45.51004000 | -91.73003200 | 4.1 | 0 | 0 | | 1 | 1 | | 2 | | | | | | | | | | | | | |
| | 186 | 45.51004600 | -91.72964200 | 3.1 | 1 | 2 | | | | | | | | - | | | - | | - | | | | | |
| | 187 | 45.51005200 | -91.72925200 | 6 | | 1 | | | 2 | | | | | | | | | | | | | | | |
| | 188 | 45.51005800 | -91.72886200 | 3.2 | 1 | 1 | | 1 | | | | | | | | | | | | | | | | |
| | 189 | 45.51006400 | -91.72847200 | 4.5 | 1 | 1 | | 1 | 2 | | | | | | | | - | | - | - | | | | |
| | 190 | 45.51031200 | -91.73023500 | 3.6 | 0 | 0 | | | | | | | | | | | | | | | | | | |
| | 191 | 45.51031800 | -91.72984500 | 3.6 | 1 | 1 | 2 | 1 | | | | | | | | | | | | | | | | |
| | 192 | 45.51032300 | -91.72945500 | 4.6 | 1 | 2 | | | 1 | | | | | | | | | | | | | | | |
| | 193 | 45.51032900 | -91.72906500 | 8.3 | 0 | 1 | | | 1 | | | | | | | | | | | | | | | |
| | 194 | 45.51033500 | -91.72867500 | 8 | | 1 | | 1 | 1 | | | | | | | | | | | | | | | |
| | 195 | 45.51058300 | -91.73043900 | 4 | | 0 | | | | | 1 | | | | | | | | | | | | | |
| | 196 | 45.51058900 | -91.73004900 | 3.5 | | 1 | | | | | 1 | | | | | | | | | | | | | |
| | 197 | 45.51059500 | -91.72965900 | 2.8 | 0 | 1 | 1 | | 2 | | | | | | | | | | | | | | | |
| | 198 | 45.51060100 | -91.72926900 | 4.7 | 0 | 0 | | | 3 | | | | | | | | | | | | | | | |
| | 199 | 45.51060700 | -91.72887900 | 8.8 | | 0 | | | | | | | | | | | | | | | | | | |
| | 200 | 45.51085400 | -91.73064200 | 2.2 | 0 | 0 | | | 1 | | 1 | | | | | | | | | | | | | |

| | | | | | | | oiricum | sis | Ceratophyllum demersum | icana | æ | Potamogeton richardsonii | atilis | | | | binsii | | 1 | Ita | bia | sillus | amplifolius | atus |
|----|------------|-------------|--------------|-------|-----------|----------|------------------------|------------|------------------------|-----------------------|-------------------|--------------------------|----------------------|-------------|----------|----------|-----------------------|----------------|------------------|------------|--------------------|----------------------|-------------|----------------------|
| | | | | | | | Myriophyllum sibiricum | canadensis | yllum d | Vallesnaria americana | Filamentous algae | leton ric | Ranunculus aquatilis | Ġ | r. | nutalli | Potamogeton robbinsii | iscula | Nuphar variegata | ea odorata | Heteranthera dubia | Potamogeton pusillus | leton an | Stuckenia pectinatus |
| | | | | | o CLP Pre | CLP Post | riophy | Elodea c | ratopł | llesna | ament | tamog | nnun | Nitella sp. | Chara sp | Elodea n | tamog | Lemna triscula | phar v | Nymphaea | terant | tamog | Potamogeton | ıckeni |
| Pt | | Lat | | Depth | CL | СL | W | Щ | ပိ | Va | Fil | Ъо | Ra | Nił | чэ | Ĕ | οд | Le | Nn | ٨Ŋ | Не | Ро | Ро | Sti |
| | 201 | 45.51086000 | -91.73025200 | | 0 | 1 | | 1 | | 1 | | | | | | | | | | | | | | |
| | 202 | 45.51086600 | -91.72986200 | | 0 | 1 | | | 2 | | | | | | | | | | | | | | | |
| | 203 | 45.51087200 | -91.72947200 | 2.9 | | 0 | | | 3 | | | | | | | | | | | | | | | |
| | 204 | 45.51087800 | -91.72908200 | | | 1 | | | | | | | | | | | | | | | | | | |
| | 205 | 45.51112500 | -91.73084600 | 2 | | 0 | | | | | 1 | | | | | | | | | | | | | |
| | 206 | 45.51113100 | -91.73045600 | 3.2 | | 1 | | | | | 1 | | | | | | | | | | | | | |
| | 207 | 45.51113700 | -91.73006600 | | | 1 | | 1 | | 1 | | | | | | | | | | | | | | 1 |
| - | 208 | 45.51114300 | -91.72967600 | | | 1 | | | 1 | | | | | | | | | | | | | | | |
| | 209 | 45.51114900 | -91.72928600 | 4.8 | | 1 | | _ | 3 | 1 | | | | | | | | | | | | | | |
| | 210 | 45.51139700 | -91.73104900 | | | 2 | | 1 | | | | 1 | | | | | | | | | | | | |
| | 211 | 45.51140300 | -91.73065900 | | | 0 | | | | | 1 | | | | | | | | | | | | | |
| | 212 | 45.51140900 | -91.73026900 | 3 | | 1 | | | | | 1 | | | | | | | | | | | | | |
| | 213 | 45.51141400 | -91.72987900 | | | 2 | | | 1 | | | | | | | | | | | | | | | |
| | 214 | 45.51142000 | -91.72948900 | | 0 | 1 | | | 1 | | | | | | | | | | | | | | | |
| | 215 | 45.51167400 | -91.73086300 | | | 2 | | | | | 1 | | | | | | | | | | | | | |
| | 216 | 45.51168000 | -91.73047200 | | | 0 | | | 1 | | 1 | | | | | | | | | | | | | |
| | 217 | 45.51168600 | -91.73008200 | | | 0 | | | | | | | | | | | | | | | | | | |
| | 218 | 45.51169200 | -91.72969200 | 5 | | 1 | | | | | | | | | | | | | | | | | | |
| | 219 | 45.51195100 | -91.73067600 | | | 0 | | 1 | | | 2 | | | | | | | | | | | | | |
| | 220 | 45.51195700 | -91.73028600 | | | 0 | | | _ | | 1 | | | | | | | | | | | | | |
| | 221 | 45.51196300 | -91.72989600 | | 1 | 0 | | | 1 | | | | | | | | | | | | | | | |
| | 222 | 45.51222800 | -91.73048900 | | | 0 | | | | | 1 | | | | | | | | | | | | | |
| | 223 | 45.51223400 | -91.73009900 | | | 1 | | | | | _ | | | | | | | | | | | | | |
| | 224 | 45.51250000 | -91.73069300 | | | 0 | | | 1 | | 2 | | | | | | | | | | | | | |
| | 225 | 45.51250500 | -91.73030300 | | | 0 | | 1 | | | 1 | | | | | | | | | | | | | |
| | 226 | 45.51277100 | -91.73089600 | | | 0 | | 1 | - | | 1 | | | | | | | | | | | | | |
| | 227 | 45.51278300 | -91.73011600 | 3 | | 1 | | 4 | 1 | 1 | | | | | | | | | | | | | | |
| | 228 | 45.51304200 | -91.73110000 | 3.9 | | 0 | | 1 | - | | 1 | | | | | | | | | | | | | |
| | 229 | 45.51304800 | -91.73071000 | 4.6 | | 0 | | 2 | 1 | | | | | | | | | | | | | | | |
| | 230 | 45.51305400 | -91.73032000 | 3.4 | | 1 | 1 | 1 | 1 | | 4 | | | | | | | | | | | | | |
| | 231 | 45.51331300 | -91.73130300 | 3.3 | | 0 | | 1 | - | | 1 | | | | | | | | | | | | | |
| | 232 | 45.51332500 | -91.73052300 | | | 1 | | 4 | 1 | 1 | | | | | | | | | | | | | | |
| | 233 | 45.51358500 | -91.73150600 | | | 0 | | 1 | 1 | | | | | | | | | | | | | | | |
| | 234 | 45.51359100 | -91.73111600 | | | 0 | | | 1 | 1 | | | | | | | | | | | | | | |
| _ | 235 | 45.51360200 | -91.73033600 | | | 0 | | 2 | | | | | | | | | | | | | | | | |
| | 236 | 45.51385000 | -91.73210000 | | | 0 | | 3 | | | | | | | | | | | | | | | | |
| | 237 | 45.51385600 | -91.73171000 | | | 1 | | 1 | 2 | | | | | | | | | | | | | | | |
| | 238 239 | 45.51386800 | -91.73093000 | | | 0 | | 4 | 1 | | | | | | | | | | | | | | | |
| | | 45.51387400 | -91.73054000 | 5.6 | | 1 | | 1 | 1 | | | 4 | | | | | | | | | | | | |
| | 240 | 45.51412100 | -91.73230300 | 2.5 | 0 | 1 | | 2 | | | | 1 | | | | | | | | | | | | |

| Pt | I | | | Depth | CLP Pre | CLP Post | Myriophyllum sibiricum | Elodea canadensis | Ceratophyllum demersum | Vallesnaria americana | Filamentous algae | Potamogeton richardsonii | Ranunculus aquatilis | Nitella sp. | Chara sp. | Elodea nutalli | Potamogeton robbinsii | Lemna triscula | Nuphar variegata | Nymphaea odorata | Heteranthera dubia | Potamogeton pusillus | Potamogeton amplifolius | Stuckenia pectinatus |
|----|-----|-------------|--------------|--------|---------|----------|------------------------|-------------------|------------------------|-----------------------|-------------------|--------------------------|----------------------|-------------|-----------|----------------|-----------------------|----------------|------------------|------------------|--------------------|----------------------|-------------------------|----------------------|
| | 241 | 45.51412700 | -91.73191300 | 3.5 | 1 | 0 | | 1 | | | 1 | | | | | | | | | | | | | |
| | 242 | 45.51413300 | -91.73152300 | | 1 | 0 | | 1 | 3 | | | | | | | | | | | | | | | |
| | 243 | 45.51414500 | -91.73074300 | | 1 | 0 | | 2 | 1 | | | | | | | | | | | | | | | |
| | 244 | 45.51415100 | -91.73035300 | | 0 | 0 | | | 1 | 1 | | | | | | | | | | | | | | |
| | 245 | 45.51439800 | -91.73211700 | | 1 | 0 | | 2 | 1 | | 1 | | | | | | | | | | | | | |
| | 246 | 45.51441000 | -91.73133700 | 3.2 | 1 | 0 | | 2 | | | | | | | | | | | | | | | | |
| | 247 | 45.51442200 | -91.73055700 | | 0 | 0 | | | 1 | | | | | | | | | | | | | | | |
| | 248 | 45.51467000 | -91.73232000 | | 0 | 0 | | 1 | 1 | | 1 | | | | | | | | | | | | | |
| | 249 | 45.51467600 | -91.73193000 | | 0 | 0 | | 1 | 1 | | | | | | | | | | | | | | | |
| | 250 | 45.51468200 | -91.73154000 | | 1 | 1 | | 2 | 1 | | | | | | | | | | | | | | | |
| | 251 | 45.51468700 | -91.73115000 | | 1 | 0 | | 2 | | | | | | | | | | | | | | | | |
| | 252 | 45.51469300 | -91.73076000 | 2.5 | 1 | 2 | | 1 | 1 | 1 | | | | | | | | | | | | 1 | | |
| | | | | | | | | | | | | | | | | | | | | | | | | |
| | | | | Number | 104 | 83 | 13 | 132 | | 31 | 33 | 12 | 3 | 2 | | 3 | - | 6 | 3 | 3 | 1 | 4 | 1 | 1 |
| | | | | Freq. | 0.41 | 0.33 | 0.05 | 0.53 | 0.38 | 0.12 | 0.13 | 0.05 | 0.01 | 0.01 | 0.01 | 0.01 | 0.02 | 0.02 | 0.01 | 0.01 | 0.00 | 0.02 | 0.00 | 0.00 |

| Beds B1-B4 | | | Bed C | | | | Bed D | | | |
|------------|--------|------------|-------|--------|------------|---|-------|--------|------------|---|
| | Number | Density/m2 | Pt | Number | Density/m2 | | Pt | Number | Density/m2 | > |
| 1 | 0 | | 1 | | 172 | - | 1 | 0 | 0 | |
| 2 | 0 | | 2 | | | | 2 | | 172 | |
| 3 | 0 | 0 | 3 | | | | 3 | 0 | | |
| 4 | 0 | 0 | 4 | 3 | | | 4 | 3 | 129 | |
| 5 | 0 | | 5 | 2 | | | 5 | 1 | 43 | |
| 6 | 0 | | 6 | | 43 | | 5 | Mean | 69 | |
| 7 | 0 | | 7 | | 43 | | | Weall | 03 | |
| 8 | 0 | | 1 | Mean | 43 80 | | | | | |
| 9 | 0 | | | mean | 00 | | | | | |
| 10 | 0 | | | | | | | | | |
| 11 | 0 | 0 | | | | | | | | |
| 12 | 0 | | | | | | | | | |
| 13 | 0 | 0 | | | | | | | | |
| 13 | 0 | | | | | | | | | |
| 15 | 0 | 0 | | | | | | | | |
| 16 | 0 | | | | | | | | | |
| 17 | 0 | | | | | | | | | |
| 18 | 2 | | | | | | | | | |
| 19 | 1 | 43 | | | | | | | | |
| 20 | 1 | 43 | | | | | | | | |
| 21 | 0 | 0 | | | | | | | | |
| 22 | 1 | | | | | | | | | |
| 23 | 1 | 43 | | | | | | | | |
| 24 | 1 | 43 | | | | | | | | |
| 25 | 0 | | | | | | | | | |
| 26 | 1 | 43 | | | | | | | | |
| 27 | 2 | | | | | | | | | |
| | Mean | 15.93 | | | | | | | | |
| Beds A1-A2 | | | | | | | | | | |
| 1 | 1 | 43 | | | | | | | | |
| 2 | 1 | | | | | | | | | |
| 3 | 0 | | | | | | | | | |
| 4 | 4 | | | | | | | | | |
| 5 | 3 | 129 | | | | | | | | |
| 6 | 1 | 43 | | | | | | | | |
| 7 | 1 | 43 | | | | | | | | |
| 8 | 5 | 215 | | | | | | | | |
| 9 | 3 | 129 | | | | | | | | |
| 10 | 2 | 86 | | | | | | | | |
| 11 | 1 | 43 | | | | | | | | |
| 12 | 1 | 43 | | | | | | | | |
| 13 | 2 | 86 | | | | | | | | |
| 14 | 1 | 43 | | | | | | | | |
| 15 | 1 | | | | | | | | | |
| | Mean | 77.4 | | | | | | | | |

Appendix C

Rice Lake Protection and Rehabilitation District 2011 Harvesting Report

October 18, 2011

Mark Sundeen Water Resources Specialist State of Wisconsin Department Natural Resources

Subject: Aquatic Plant Harvesting Report 2011

Dear Mr. Sundeen

Curly-leaf Pondweed season ended on Rice Lake in early July. Approximately Two Hundred One (201) hours were spent harvesting. Forty Seven (47) harvester loads equating to approximately One Hundred Thirty Nine (139) tons of Curly-leaf Pondweed harvested from May 31st to July 5th. Harvesting covered a total area of approximately One Hundred Five (110) acres.

Aquatic plant harvesting of navigational channels and cleanup of shorelines ended in September. Approximately Two Hundred Eighty Seven (287) hours were spent cleaning up shorelines and harvesting approximately Sixty (60) acres of navigational channels. One Hundred Fourteen (114) harvester loads equating to approximately Three Hundred Twenty Six (326) tons of aquatic plants harvested from July 6th to September 15th.

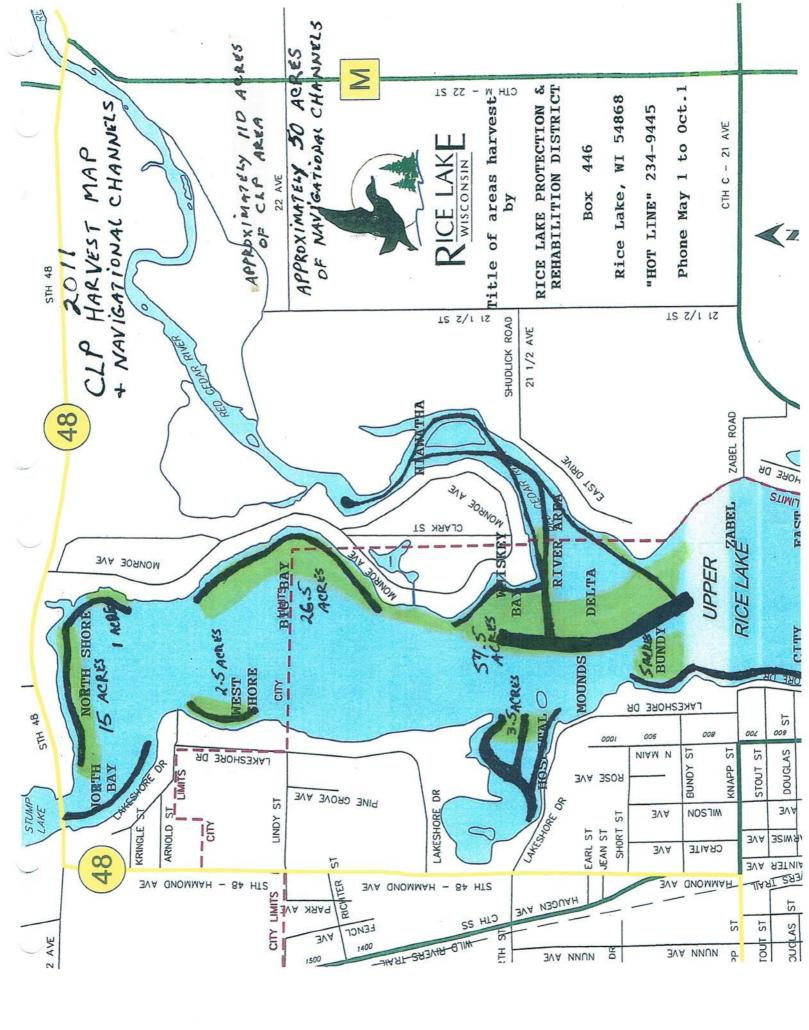
Totals for the year including Curly-leaf Pondweed season, Navigational Channels and Shoreline cleanup are as follows.

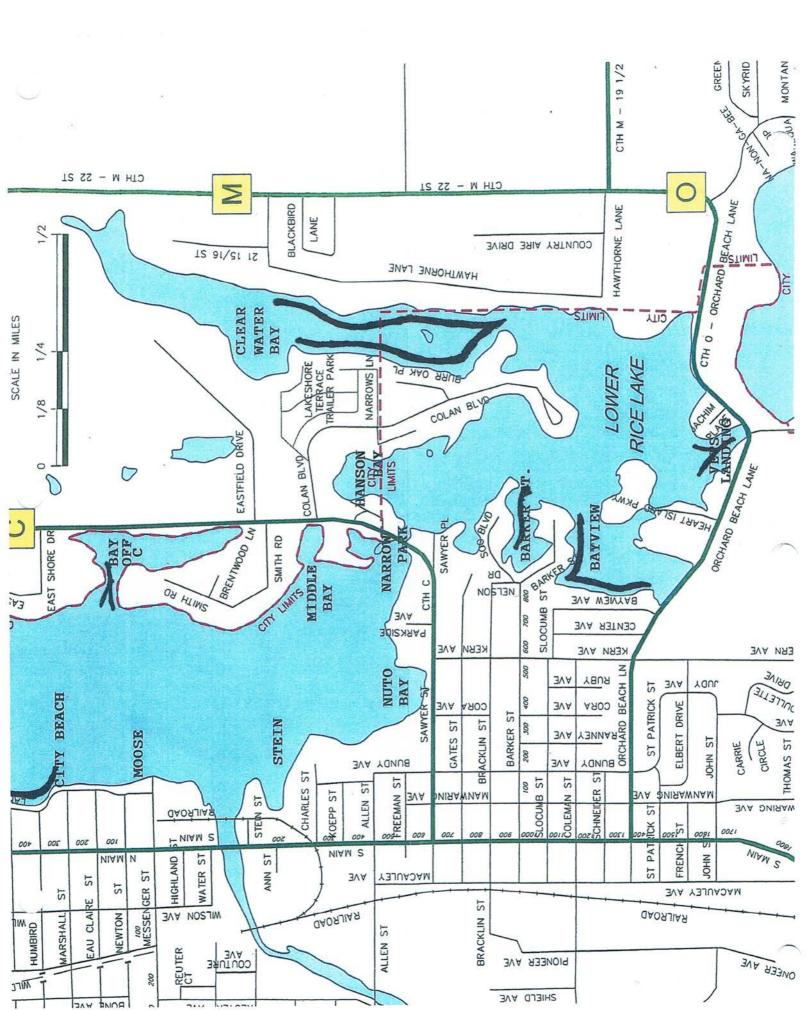
489 hours 161 harvester loads 465 tons of aquatic plants harvested.

(See attached Harvesting Log and Navigational Channel Map.)

Sincerely enni R. Trigg

Dennis Trigg, Operations Manager Rice Lake Protection and Rehabilitation District PO Box 446 Rice Lake, WI 54868





50020 a La 05 + coordin 4 countril 2 carley least mey centry leaf 4 coordail \$70 27 0 50% 4 coont 50% Estimated | Types of plant harvested 2 pojod 4. P.Y.S curty left 50070 coon teil curlet 50% coon til 50% unley (curley L 50 070 auter 50 070 % of plants 3 You 6 44 for 3 tor Weight ri ali 3 251 m loads 6 # of 3 acres Total 10 hrs 12 and Suchind Honoride Harp. to one when here way (Juran) Locations of Harvesting rent boy behind Kurs Whishus Rund V)al 3 CAN 6 405 5 hrs Hours 5 449 511 644 54 00 20 S Date 3 3 D 5 0 0

50% + company coorde 5.0% 50% 50% ceont Coon Rail a coor de 50% 50% curty led a coor tail くるやい du 9 Estimated | Types of plant harvested eurly hear 50% centry leave 50% Charles 50% 50% 50% 50% curlind curles k % of plants - Jon おとく 6 Jan often loads | Weight ce te 39 10 0 3 Q t 6 d 3 10 # 14 T acres Total Prea Bay Janner Locations of Harvesting A. 5 Dung p the 20x in or and 1 or Za Bieg D.el 2 Hours 46 8 20 T 5 8 00 0 Date a) 4 0 0 2 0 D

elodia, curly led a contril 20% curly leaf a coon lell cully ded & contail 30% curley leig & coortail 50% 50% curly leaf a coortail L'à 50% curly leaf a el elostia 50% Estimated | Types of plant harvested curley leaf contail 50% 70%0 30% % of plants 3 bar ste loads Weight 10- Yer 7an Ten 30 Tor Sh 3 9 6 6 01 fo # Total acres 74 out from Bundy in Middle Big Bary Dervery M mands Park St. w history bay Locations of Harvesting 1 of Somta Dulta orea Big Bay Heralol derold Durth 49.5 Hours 5 5 5 404 3 5 5 14 Date 14 0 0 12

elodion, coordoil, cougged curly led a sladin, contril a hey a coordine coorlack 30% 30% curly lest a coordand centy leaf & elodio curlyded coortail 30% ceantril, " milfail 50% 2 Estimated | Types of plant harvested curley heard 70% milpoil m ilpeil cauly 70% 70% % of plants 50% yton 3 Jan Star 6 Tar 3 Ton 3702 3 km loads Weight 52 74 8.5 fo # acres Total city out from Kriepp out two Knopp Locations of Harvesting Big boy north shore Big Bay out that Sama pure (out han by Pr-1 Jr. V Prof. mida Hours 0H 5 M 0 133 137 22 127 22 Date 6 0 0

10% 40% 30% coordine - culd les COTANL 20% center Varo coentail , curliplen 10% Jodia) curlip Un Coonlait 10% 40%0 50% 50% 50 20 40% elodia ounde Estimated | Types of plant harvested elodia 3 d 2 \$ eladia. 2 Codia 50% contril elodia ·r 50% 50% 40% 50% 40% 50% % of plants ro, Weight tom La, 25 200 5 X 0 M loads 2 12 3 50 47.5 # of 5 Total acres Sank Ront Jul prid run city Locations of Harvesting cital +oxla H ordered east shore Moends 1) on my H orgented hour Len GornoW Minu Bahin out O at. オフ ONA Hours 201.5 43 00 8 0 60 2 5 r 0 Date C 39 0

20% 2530 LA Coorla elodia 50% 50% 4, e Codia 50 30 50% 0% 30% Contail a Wood Celera elect Contrie Estimated | Types of plant harvested 9 2 Codia × LCK. coorder a 50% elshin. contail 70% 50% coorder 50% 50% ~ % of plants 1sh ZON Ler 20 Weight 10/ 20 LOT 20 20 0 loads 6 0 5 2.3 fo # 3 1 3 Total acres for ity 6 Locations of Harvesting Douth side of south side c lear water 2 Sara (the river Moun 53 n in th Am THO 2000 vir N 4. Hours 20 5 00 Į 02 13 C Date 5

28% ere 4 2000 5416 0 eladio, iel elodia. Jundharred. elodia, a 50% coortail a clodia 40% end 10% 30% 40% ELODIA & CELENY calent a Multon Cel 4 coonlate a elodia a Types of plant harvested contall evendail, 70% 5030 40% 50% counter some 0% % of plants Estimated 20 61 Tor ror 405 Weight 9 Teru m A 63 loads 6 5 5 # of Fb N 5 T acres Total ALV. W hister Bay OUT FROM CITY ter Ray Locations of Harvesting K ay cleanuatin out from citin northaided つよ DEPINIS times in his Kosh Kang Cleanuret S. in hist Hours 5 5 5 36 26 5 127 Date Ø V C 2 5 00

2.3

eng, coordail Ouck week a slop R , coundaril contrict 2gr Estimated Types of plant harvested elodia. coontwil Coontrail elodia 2 Lodia Celeary Colery Celer then yo Cel Coor % of plants 9 Jan TOT Zar Yer Weight FOR くのよ 0 5 8 たい 6 0 loads fo # N 3 00 3 3 m 2 acres Total Cequater buy cleanater lay Marth Where Locations of Harvesting Veta Landing 1-lospital Bay North Bay North Bay city pour Morrel Bundly with Pork mounds Hours 43 80 5 0 5 6 Date 60 00 60 ix 0 3

CERRY , CONSTRAIL, E-LOBIA Celery) election, compail ELDDIT 40 , COON 7.41 C ellordia , coontaid 50 % , COONTAIL, 000 0 M Estimated | Types of plant harvested cook lex contail pro! erry CELINY 50% CELREY alery % of plants 00 0 M Cek 2 el 30 17 2 C C101 8 6 700 For KON 5 2 Weight NON 6 5 9 loads 6 5 61 # of 6 M 2 3 J acres Total c Leanvaler Bang MOUNDS PARK HOBPITAL ISLAND DEMUSS 1. PASS 100415KEY RAX 1467400CNING PARK Mounds Park whickey bay MEMONIAL PARK Locations of Harvesting arist Moupuer DEPUNIS JEFF HUno 5 8.5 5 57.5 Hours 8 00 0 60 18/30 8/30 122 した X N Date 8 00 8 2

contail 0 celeny, out CONNES 9 dude were , coorton odia COUNT 40 55 000 29 1252 dr Types of plant harvested charlely glery Celeny 40 cilery oler aleny 506 50 Dect 29 % of plants P ach 30 Estimated 6 Jan Ton t. 1 an Weight 5 Ton Lar -C 5 loads eb fo # R) t 00 P 5 2 Total acres channel of river wer Burg Moore to Howitzl north a Swell Locations of Harvesting bouch wide a the riser Baylieus Br Hours à 9 0 0 5 5 0 10/8 Date 6 0 6 6 00

S'S

5.5

in etsa 010 , coorter contail 570 20 # ofEstimatedTypes of plant harvestedloadsWeight% of plants Celent Celery 20 00 30 200 20 465 Tous 139 You VILL 61 len See 241 50 47.5 ch 5 科学 161 00 7 acres Total equivier Bay NAVICATIONAL CHANNELS T CLEAN UP Locations of Harvesting Haspital Bay 707345 mo church Park 107465 Are 1108 CLP C 201.5 Schar 489 Hours 5 07 14 5 C Date Q

C