## IPS ENVIRONMENTAL AND ANALYTICAL SERVICES Appleton, Wisconsin

Ŋ

ij

ļ

Ļ

ļ

## LAKE MANAGEMENT PLAN WHITE LAKE WAUPACA COUNTY, WISCONSIN

1991

REPORT TO: WHITE LAKE PRESERVATION ASSOCIATION

December, 1991

# TABLE OF CONTENTS

-

-

-

-

-2

7

	<u>Paqe</u>
Acknowledgements	ii
List of Tables	iii
List of Figures	iv
List of Appendixes	v
Glossary of Terms	vi
Summary	1
Introduction	2
Description of Area	4
Methods	8
Field Program	8
Other Physicochemical Characteristics	12
Water Quality Information	12
Land Use Information	13
Public Involvement Program	13
Field Data Discussion	14
Baseline Conclusions	29
Management Alternatives Discussion	31
Water Quality	31
Macrophytes	33
Management Recommendations	39
Implementation	42
List of References	43

#### ACKNOWLEDGEMENTS

This document was prepared with guidance provided by the Advisory and Grant Committees of the White Lake Preservation Association. The Advisory Committee includes:

Joe Ginther - White Lake Preservation Association Pete Hazelwood - White Lake Preservation Association Hank Tank - White Lake Preservation Association Dan Thiel - White Lake Aeration-Conservation Club Alvin Thiel - Town of Royalton Bill Kramer - Waupaca County Conservation Committee Bruce Bushweiler - Waupaca County Conservation Department Tom Wilson - Waupaca County UW-Extension

Dave Rosenfeldt - Waupaca County Zoning Administration

Tim Rasman - Wisconsin Department of Natural Resources

The development of this plan was made possible with the funds provided by the Wisconsin Department of Natural Resources Lake Management Planning Grant Program, White Lake Preservation Association and Waupaca County's Water Quality Maintenance Grant Program. .

## LIST OF TABLES

<u>Table</u>		<u>Page</u>
1	Sampling Station Locations, White Lake, 1991	9
2	Water Quality Parameters, Station 0401, White Lake, 1991	16
3	Water Quality Parameters, Station 0402, White Lake, 1991	17
4	Macrophyte Species Observed, White Lake, 1991	22
5	Occurrence and Abundance of Macrophytes by Depth, White Lake, July 1991	23
6	Occurrence and Abundance of Macrophytes by Depth, White Lake, August 1991	24
7	Comparison of Occurrence as Percent of Total Abundance for Selected Macrophytes by Depth, White Lake, 1991	25
8	Abundance Distribution and Substrate Relations for Selected Macrophytes, White Lake, July and August, 1991	26
9	Comparison of Sum Abundance for Selected Macrophytes for Duplicated Transects, White Lake, 1989-1991	27

L,

## iii

## LIST OF FIGURES

## <u>Fiqure</u>

ļ

\_

Ĵ

1	Location Map, White Lake, Waupaca County, WI	5
2	Sampling Sites, White Lake, Waupaca County, WI	10
3	Land Uses in the Immediately Adjacent Watershed, White Lake, 1991	15
4	Trophic State Index for Chlorophyll <u>a</u> , White Lake, 1991	20
5	Trophic State Index for Total Phosphorous, White Lake, 1991	20
6	Trophic State Index for Secchi Depth, White Lake, 1991	21

## LIST OF APPENDIXES

<u>Appendix</u>		Page
Ĩ	Public Involvement Activities Summary	45
II	Historic Water Quality Data, White Lake, Waupaca County, WI	47
III	Macrophyte Survey Data, White Lake, July and August, 1991	48
IV	Sources of Information and Assistance	51
V	Summary of Pertinent Waupaca County Ordinances and Plans	55
VI	Sources of Funding for Lake Implementation Projects	57

ij

IJ

ij

**N** 

ij

ļ

## GLOSSARY OF TERMS (1, 2, 3)

- <u>Anoxic</u> Water that has extremely low or no dissolved oxygen.
- <u>Chlorophyll a</u> Green pigment present in all green plant life and needed in photosynthesis. The amount present in lake water is related to the amount of algae and is therefore used as an indicator of water quality.
- <u>Eutrophication</u> From Greek for "well nourished", describes the acceleration of a lake's aging by natural or manmade processes.
- <u>Fetch</u> The longest distance across a lake surface over which the wind can sweep unobstructed.
- <u>Groundwater</u> A lake having large amounts of groundwater as a <u>Drainage Lake</u> water source and a surface outlet.

ImmediatelyHere defined as the drainage area immediatelyAdjacentaround a lake i.e. within 1,000 feet of shoreWatershedand any inlet(s).

- <u>Littoral Zone</u> The zone bounded by the shore of a lake and by the maximum depth at which light can penetrate to the bottom of a lake.
- <u>Macrophyte</u> Commonly referred to as lake "weeds". Actually aquatic vascular plants found floating, emergent or submergent in a body of water.
- <u>Mesotrophic</u> A lake of intermediate photosynthetic activity and transparency.
- <u>N/P Ratio</u> The total nitrogen divided by the total phosphorous in a given water sample. A value greater than 15 indicates that phosphorous is the limiting nutrient for primary production.
- <u>Oligotrophic</u> "Poorly nourished" from the Greek. Describes a lake of low plant productivity and high transparency.
- <u>Residence Time</u> Commonly called the hydraulic residence time. The amount of time required to completely replace the lake's current volume of water with an equal volume of "new" water.

,

#### vii

### GLOSSARY OF TERMS (Continued)

- <u>Riparian</u> A landowner whose land lies on the shore of a particular body of water.
- Secchi Depth A measure of optical water clarity as determined by lowering a weighted Secchi disk (20 cm in diameter) into the water body to a point where it is no longer visible.
- <u>Year Class</u> A fisheries management term relating to any of the individuals of a species hatched during a particular year.

ļ

#### SUMMARY

White Lake, Waupaca County, Wisconsin, is a shallow relatively large groundwater drainage lake<sup>1</sup> which, despite its location in a primarily agricultural watershed, retains good water quality with respect to all parameters measured including transparency and water column nutrient content. These same qualities, however, provide excellent habitat for aquatic macrophyte growth. Macrophyte growth in White Lake currently occurs at nuisance levels during the open water season and causes, even with aeration, dissolved oxygen depletion over much of the lake during decomposition under ice in winter.

White Lake, even if subjected to costly and drastic habitat alteration (e.g., extensive dredging), will likely continue to be a very productive habitat for aquatic macrophytes. Riparian landowner diligence with respect to land use/care and septic tank maintenance should be emphasized to maintain water quality. This and physical or mechanical control of macrophytes, to best provide a recreationally usable and aesthetic resource, are recommended as realistic and achievable management objectives.

Water quality maintenance recommendations are common sense approaches aimed at control of nutrient and sediment inputs. Macrophyte control methods will eventually have to be intense and widespread, but must be designed to 1) minimize dispersal of current (bushy pondweed) and potential (Eurasian Milfoil) nuisance species and 2) maximize retrieval efficiency of cut organic debris.

A seasonal and localized harvest strategy is recommended for the near term. "Demonstration plots", with implications for a combination of control techniques, are recommended to evaluate and ultimately select cost-effective long term management that would minimize potential complications related to dispersal, succession, and higher competitiveness of nuisance species.

<sup>1</sup> Text terms in bold print defined in glossary (p. vi)

#### INTRODUCTION

White Lake is located two miles North of the City of Weyauwega in south-central Waupaca County, Wisconsin, and is the second largest (1,026 acres) lake in the county. The White Lake Preservation Association (WLPA) was formed in 1983 to provide leadership and coordination of lake preservation and educational activities pertinent to the resource. Its primary objectives have been to control excessive "weed" growth and, in general, to make the lake more desirable for all users. Currently, the WLPA has 154 members with a three member elected Board of Directors and four officers.

The WLPA formed a Grant Committee in 1990 to determine the actions that would be necessary to protect the lake and, further, to pursue the development of a long range management plan under the Wisconsin Department of Natural Resources (WDNR) Lake Management Planning Grant Program. This committee selected IPS Environmental & Analytical Services (IPS) of Appleton, Wisconsin as its consultant to develop the plan. A grant application, incorporating required or recommended program components and the following general objectives, was prepared, submitted, and approved in the Fall of 1990:

1. establishment of a monitoring study designed to track

-2-

long-term trends,

- acquisition of existing historic data and analysis, along with current data, to assess the current status of the resource,
- 3. identification of aquatic macrophyte control techniques appropriate to White Lake, and
- identification of property owner activities to help maintain the quality of the lake.

A Planning Advisory Committee, comprised of representatives from WLPA, IPS, Waupaca County Land Conservation Department, Waupaca County Board of Supervisors, WDNR, the White Lake Aeration-Conservation Club and the Town of Royalton, was formed and met initially in February, 1991 to provide program guidance and direction.

#### DESCRIPTION OF AREA

White Lake (T22N R13E S15, 16, 20, 21, 22) is a groundwater drainage lake located in the Town of Royalton, Waupaca County, Wisconsin (Figure 1). The general topography of Waupaca County is related to glacial activity; that adjacent to the White Lake basin is level (presumably outwash plain) to the west, north, and east, with higher moderately sloped topography to the south. Low-lying areas immediately adjacent to the lake on the southwest and northeast shores are comprised primarily of Seelyeville and Cathro/Markey mucks; these are very poorly drained soils not generally suitable for septic tank drainage fields or dwellings. Predominant soils on the north and south shores are loamy sands; those on the north shore are rather poorly drained Meehan and Roscommon soils whereas those on the south shore are moderately to well-drained Plainfield soils ( $\underline{4}$ ).

White Lake has a surface area of 1,026 acres, an average depth of 6.0 feet, and a maximum depth of 11 feet. The fetch is 2.0 miles and lies in a east-west orientation; maximum width is 1.2 miles and lies in an northeast-southwest orientation. An inlet exists on the west shore and an intermittent outlet, tributary to the

-4-

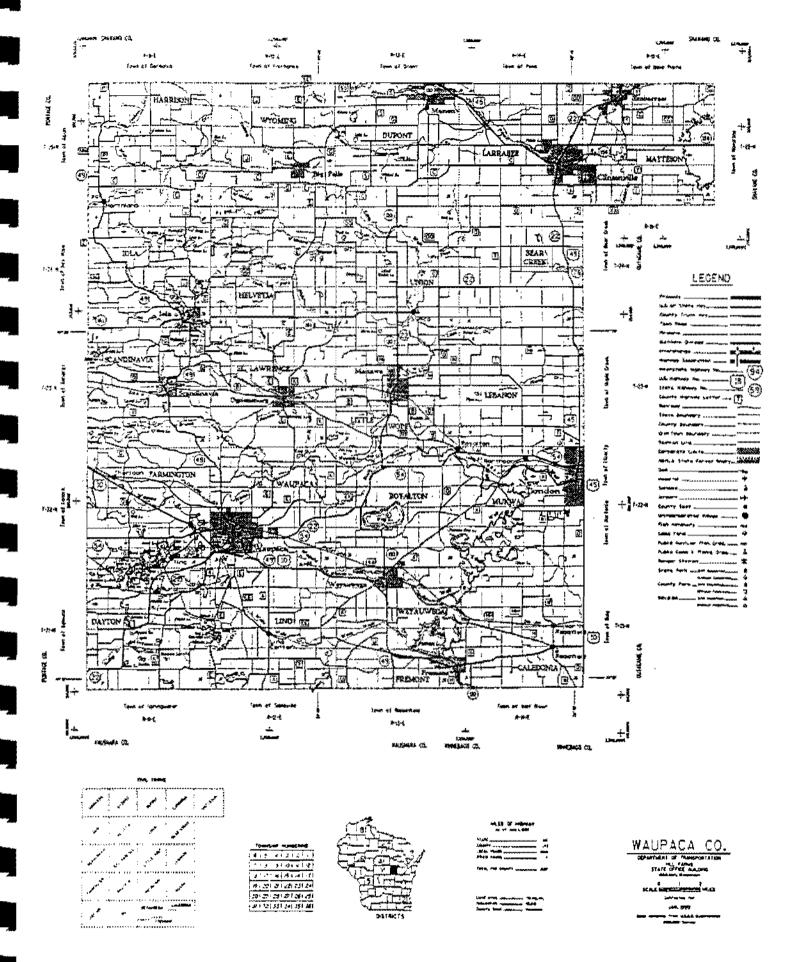




Figure 1. Location Map, White Lake, Waupaca County, WI.

-5-

South Branch of the Little Wolf River, exists on the east shore. Lake volume is about 6,200 acre feet with a residence time of about 7.4 years (5).

White Lake is a natural lake/wetland ecosystem which was, about 1970, partially drained (outlet) to create a cranberry marsh. A concrete dam with a four foot head was built in 1921 to restore and stabilize lake water level at about 96.25 feet (Railroad Commission Datum). The lake has experienced, currently and in the past, nuisance levels of macrophytes (aquatic plants) which, when the plants die and decompose under ice cover, contribute to severe dissolved oxygen (DO) depletion and fish kills in the winter. The White Lake Aeration-Conservation Club (WLACC) began winter aeration in 1973 in an attempt to alleviate this problem; partial kills, however, still occur ( $\underline{6}$ ). WLPA has operated a weed harvester through the open water season since 1983.

The watershed immediately adjacent to the lake, i.e. within 1,000 feet of shore, is about 1,011 acres. Land use within this immediate watershed is predominantly agricultural with areas of residential, forest and marsh. Primary watershed inflow is via the inlet which drains the lowland area on the southwest side of the lake. Groundwater flow is also in a southwest to northeast direction (7). Residential development is primarily along the north and south shores; all residences are on septic systems or holding tanks.

-6-

White Lake supports a moderate sport fishery for largemouth bass (<u>Micropterus salmoides</u>), northern pike (<u>Esox lucius</u>), walleye (<u>Stizostedion vitreum</u>) and catfish (<u>Ictalurus sp.</u>) (<u>5</u>). Other species present in a WDNR fish survey conducted in 1984 included yellow perch (<u>Perca flavescens</u>), black crappie (<u>Pomoxis nigro-maculatus</u>), bluegill (<u>Lepomis macrochirus</u>), black bullhead (<u>Ictalurus melas</u>) and common sunfish (<u>Lepomis sp.</u> prob. gibbosus). Northern pike, walleye, largemouth bass, perch or bluegill were stocked in 1974-1976, 1978-1979, 1982-1984 by either WDNR or WLACC (<u>6</u>).

Three points of public access are located on the south shore. Parking facilities are available at the landing near the southwest corner of the lake.

### METHODS

### FIELD PROGRAM

Water sampling in 1991 was conducted in Winter (March 7), late Spring (May 23), mid-Summer (August 1) and late Summer (August 26) at one or two sites (Table 1, Figure 2). Station 0402 (near inlet) was sampled at mid-depth (designated "S"), and Station 0401 (mid-lake deepest point) was sampled near surface (designated "S") and near bottom (designated "B").

Physicochemical parameters measured in the field were Secchi depth, water temperature, pH, dissolved oxygen (DO), and conductivity. Field measurements were taken using a standard Secchi disk and either a Hydrolab Surveyor II or 4041 multiparameter meter; Hydrolab units were calibrated prior and subsequent to daily use.

Samples were taken for laboratory analyses with a Kemmerer water bottle. Samples were labelled, preserved if necessary, and packed on ice in the field; samples were delivered by overnight carrier to the laboratory. All laboratory analyses were conducted at the State Laboratory of Hygiene (Madison, WI) using WDNR or APHA (8) methods.

-8-

Table 1. Sampling Station Locations, White Lake, 1991.

## WATER QUALITY

<u>Site</u>	Latitude/I	Depth	
0401	44° 22.06′	88° 55.53′	10.0 ft.
0402	44° 21.78'	88° 57.29′	3.0 ft.

### MACROPHYTE TRANSECTS

Transect	Latitude/L <u>Origin</u>	ongi <b>tude</b> <u>End</u>	Transect Length (m)	Bearing (Degrees)	Depth <u>Range<sup>1</sup></u>	Interval <u>End (m)</u>
А*	44° 21.95' 88° 55.89'	44° 21.98' 88° 55.68'	280	84	1/2/3	15/222/280
B*	44° 21.49' 88° 56.35'	44° 22.15' 88° 56.02'	168	330	1/2/3	6/ 76/168
C.	44° 22.01' 88° 55.95'	44° 21.89' 88° 56.05'	280	204	1/2/3	12/122/280
$\mathbf{D}^{\star}$	44° 21.53' 88° 56.36'	44° 21.68' 88° 56.35'	320	358	1/2	6/320
E*	44° 21.56' 88° 56.94'	44° 21.66° 88° 57.03'	220	22	1/2a/2b	6/ 12/220
F	44° 21.84' 88° 57.82'	44° 22.03' 88° 56.83'	370	180	1/2/3	5/ 24/370
G	44° 22.16' 88° 56,42'	44° 22.07' 88° 56.16'	320	155	1/2/3	5/ 30/320
Н	44° 21.60' 88° 55.26'	44° 21.77' 88° 55.57'	500	320	1/2a/2b	5/ 61/500
I	44° 21.60' 88° 55.78'	44° 21.48' 88° 55.63'	220	342	1/2	6/220

\* Indicates transect also sampled by WDNR-LMD in 1989

ant the

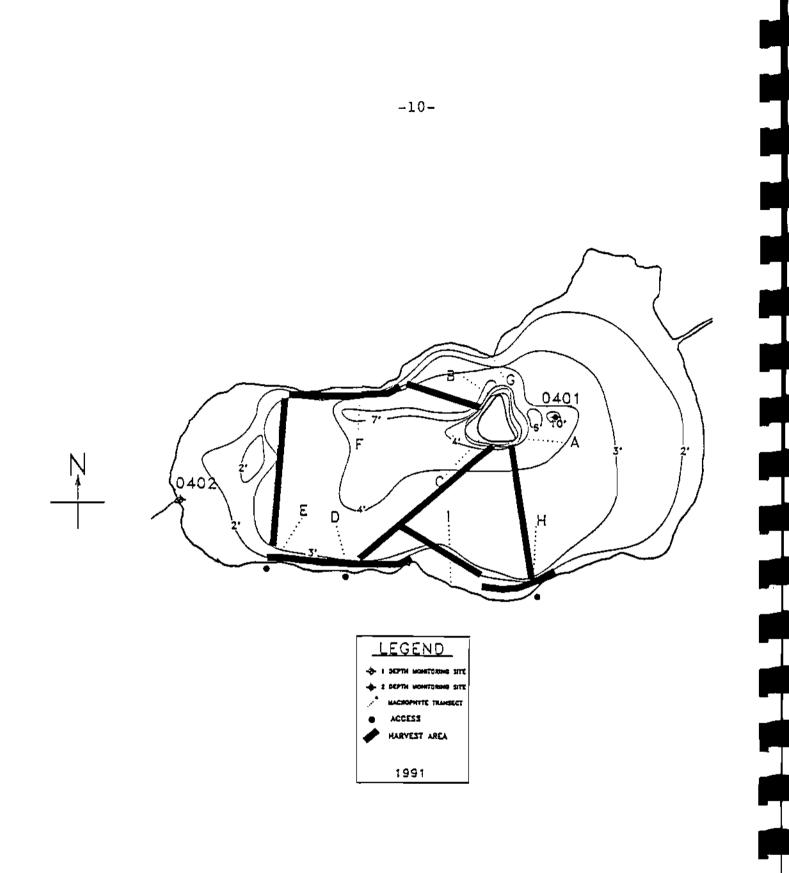


Figure 2. Sampling Sites, White Lake, Waupaca County, Wisconsin.

Winter water quality parameters determined in the laboratory included laboratory pH, total alkalinity, total Kjeldahl nitrogen, ammonia nitrogen, nitrate/nitrite nitrogen, total phosphorous and dissolved phosphorous. Spring parameters included laboratory pH, total alkalinity, total Kjeldahl nitrogen, ammonia nitrogen, nitrate/nitrite nitrogen, total phosphorous, dissolved phosphorous, suspended solids and chlorophyll <u>a</u>. Summer and late Summer laboratory analyses included total Kjeldahl nitrogen, ammonia nitrogen, nitrate/nitrite nitrogen, total phosphorous, dissolved phosphorous, dissolved phosphorous, and nitrogen,

Macrophyte surveys were conducted in early Summer and again later in the season using a method developed by Sorge <u>et al</u> and modified by the WDNR-Lake Michigan District (WDNR-LMD) for use in the Long Term Trend Lake Monitoring Program (<u>9</u>). The method utilizes established transect endpoints on and off shore for use as reference from one sampling period to the next. These points were determined using a Loran Voyager Sportnav latitude/longitude locator and recorded with bearing and distance of the transect (line of collection) for future surveys. Five of the nine transects (A - E) sampled in 1991 were sampled by WDNR-LMD in July, 1989, and thus provided some historical trend information. The remaining four transects sampled in 1991 were chosen to provide information from areas of local importance (i.e. boat landings, harvesting zones, residential areas, etc.).

-11-

Data were recorded from three depth ranges, i.e., 0 to 0.5 meters (1.7 feet), 0.5 to 1.5 meters (5.0 feet), and 1.5 to 3.0 meters (10.0 feet), as available along each transect. Plants were identified (collected for verification as appropriate), density ratings assigned (see below), and substrate type recorded along a six foot wide path on the transect using a garden rake, snorkeling gear or SCUBA where necessary. Macrophyte density ratings, assigned by species, were: 1 = Rare, 2 = Occasional, 3 = Common, 4 = Very Common, and 5 = Abundant. These ratings were treated as numeric data points for the purpose of simple descriptive statistics in the results and discussion section of this report.

## OTHER PHYSICOCHEMICAL CHARACTERISTICS

## Water Quality Information

Historic Secchi and water chemistry information was obtained from Hank Tank, WLPA water quality coordinator. Secchi readings dated back to August, 1985 and were measured about every two weeks through 1990 (when the lake was accessible). Additional Secchi data were taken from the 1990 WDNR Self Help Monitoring Program report (<u>10</u>). Spring and Fall water chemistry data (analyses performed by the University of Wisconsin-Stevens Point Environmental Task Force) were also obtained from the WLPA and dated back to November, 1985. Additional lake information was retrieved from the WDNR Surface Water Inventory (<u>11</u>) and from the WDNR <u>Wisconsin Lakes</u> publication (<u>5</u>).

## Land Use Information

Details of zoning and specific land uses were obtained from the Waupaca County Zoning Administrator's Office zoning maps, United States Soil Conservation Service soil maps  $(\underline{4})$  and United States Geological Survey quadrangle maps. This information, when considered questionable or out-dated, was confirmed by field reconnaissance.

Ordinance information was taken from Waupaca County Zoning Ordinance, Waupaca County Floodplain Zoning Ordinance, and Waupaca County Erosion Control and Animal Waste Management Plans which were acquired from the Waupaca County Land Conservation Department.

## Public Involvement Program

A summary of public involvement activities coordinated with the lake management planning process is outlined in Appendix I.

### FIELD DATA DISCUSSION

The three major land uses in the immediately adjacent watershed are agriculture (45%), open-natural (36%) and residential (19%) (Figure 3). Past and current water quality monitoring data showed no significant nutrient inputs even though the overall watershed (i.e. all land draining to the lake) is predominately agricultural. White Lake has historically had low DO problems in the winter. This was observed again in the 1991 monitoring data (Tables 2 and 3). This problem apparently reflects the massive macrophyte growth rather than the occurrence and subsequent dieoff/decomposition of algal blooms. When the macrophytes die, their decompositional oxygen demand depletes most of the available dissolved oxygen.

Phosphorus is most often the limiting factor in algal and plant production in lakes. Nitrogen to phosphorous ratios (N/P ratio) consistently greater than 15 also indicate White Lake to be phosphorous limited. Total phosphorus during past monitoring in White Lake (lake center surface) ranged from .002 to .032 mg/l (parts per million) with a mean value of .011 mg/l (Appendix II). Monitoring in 1991 showed total phosphorous in the range of .013 to .021 mg/l (mean = .016) at the in-lake site (0401). These in-

-14-

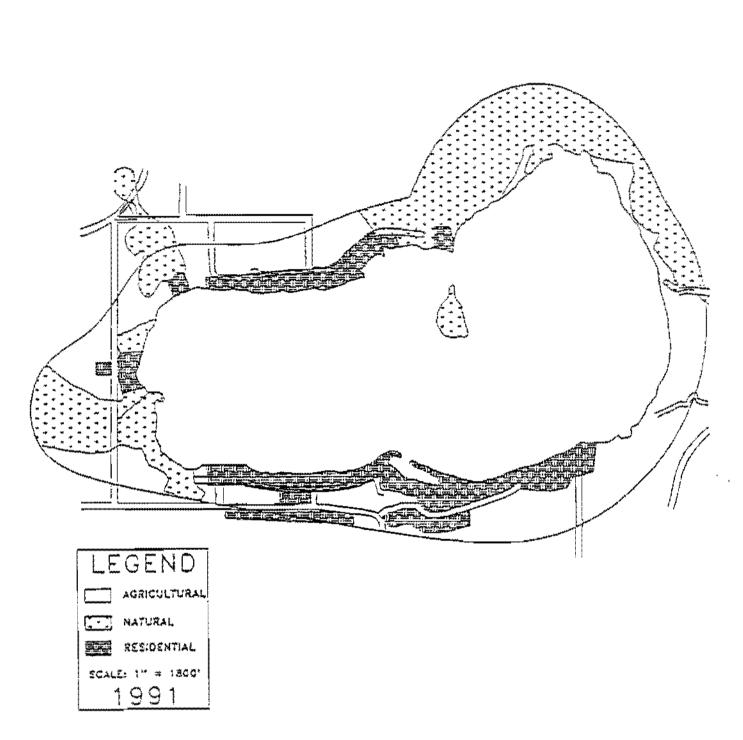


Figure 3. Land uses in the Immediately Adjacent Watershed, White Lake, 1991.

Ŋ

		-		·			
<u>PARAMETER</u> Secchi (feet)	$\frac{\text{SAMPLE}^1}{\text{S}}$	<u>MAR 7</u> –	<u>MAY 23</u> 7.5	<u>AUG 1</u> 9.0	<u>AUG 26</u> 9.0		
Temperature (°C)	S B	_ 4.13	22.00 15.80	24.08 22.63	25.58 24.91		
pH (S.U.)	S B	- 6.64	8.30 9.30	8.91 8.59	8.98 8.92		
D.O. (mg/l)	S B	32	4.00 7.10	9.16 7.71	9.19 9.21		
Conductivity (µmhos/cm)	S B		202 215	192 195	186 186		
Laboratory pH (S.U.)	S B	- 7.6	8.3 8.2	-	-		
Total Alkalintiy (mg/l)	S B	_ 163	95 98	-	-		
Total Kjeldahl N (mg/l)	S B	_ 1.7	1.2 1.2	1.0 1.2	1.0 1.1		
Ammonia Nitrogen (mg/l)	S B	-	.045 .198	.068 .079	.017 .035		
NO <sub>2</sub> +NO <sub>3</sub> Nitrogen(mg/l)	S B	- <.015	.012 .008	<.007 <.007	<.007 <.007		
Total Phosphorous (mg/l	) S B	016	.021 .017	.013 .014	.019 .014		
Diss. Phosphorous (mg/l	) S B	- .005	.004 .005	.005 .006	<.002 .002		
Suspended Solids (mg/l)	S B	-	2 2		-		
Chlorophyll <u>a</u> (µg/l)	S	_	11	2	2		
Total Nitrogen (mg/l)	S B	_ 1.7	1.212 1.208	1.0 1.2	1.0 1.1		
N/P Ratio	S B	_ 106.3	57.7 71.1	76.9 85.7	52.6 78.6		
<sup>1</sup> S = Near Surface: B = Near Bottom							

Table 2. Water Quality Parameters, Station 0401, White Lake, 1991.

<sup>1</sup> S = Near Surface; B = Near Bottom

\_\_\_\_

.

· .

	······			
PARAMETER	SAMPLE	<u>MAY 23</u>	AUG 1	AUG 26
Secchi (feet)	$S^1$	$\mathbf{b}^2$	b	b
Temperature (°C)		22.70	23.15	25.03
pH (S.U.)	S	8.50	7.28	7.23
D.O. (mg/l)	5	5.60	5.29	2.63
Conductivity (µmhos/cm)		275	281	270
Laboratory pH (S.U.)	S	7.4	***	*****
Total Alkalintiy (mg/l)	S	134	-	-
Total Kjeldahl N (mg/l)	Ş	2.0	2.3	2.2
Ammonia Nitrogen (mg/l)	S	.052	.030	.249
NO <sub>2</sub> +NO <sub>3</sub> Nitrogen(mg/l)	S	.012	.013	.008
Total Phosphorous (mg/l)	~	.121	.111	.128
Diss. Phosphorous (mg/l)	5	.048	.040	.021
Suspended Solids (mg/l)	S	8		
Chlorophyll <u>a</u> ( $\mu$ g/l)	S	6	13	22
Total Nitrogen (mg/l)	S	2.012	2.313	2.208
N/P Ratio	0	16.6	20.8	17.3

Table 3.	Water	Quality	Parameters,	Station	0402,	White	Lake,
	1991.	-					· ·

 ${}^{1}$  S = Near Surface  ${}^{2}$  b = Secchi disk visible to bottom

L....

-74\*

according to a recent compilation of summer total phosphorus levels in upper midwestern lakes  $(\underline{12})$ , were lower than typical for the region in which White Lake is located.

Significantly higher concentrations of total phosphorous were observed near the inlet at Station 0402 (range of .111 to .128 mg/l; mean = .120). This inlet area receives little wind driven mixing and has very low flow which allows the water to become anoxic. Phosphorous release from the sediments, similar to that observed in deeper stratified lakes, occurs under anoxic conditions. Wetland areas adjacent to the inlet should filter out most of the runoff nutrients from adjacent agricultural lands before they reach the lake. Elevated phosphorous levels in this area, apparently related to agricultural runoff/sedimentation or long term organic buildup, are localized in this relatively stagnant area and do not appear to have significant impact on inlake levels, which remain relatively low.

Other indicators of lake eutrophication status include light penetration and algal production. Numerous summarative indices have been developed, based on a combination of these and other parameters, to assess or monitor lake eutrophication. The Trophic State Index (TSI) developed by Carlson (<u>13</u>) utilizes Secchi transparency, chlorophyll <u>a</u>, and total phosphorus. As with most indices, application is generally most appropriate on a relative and trend monitoring basis. This particular index does

-18-

not account for natural, regional variability in total phosphorus levels nor in Secchi transparency reduction unrelated to algal growth (e.g., that associated with color).

TSI numbers for White Lake (lake center surface) chlorophyll <u>a</u> and total phosphorus levels range from those indicative of an oligotrophic to eutrophic condition, but overall suggest an early mesotrophic classification (Figures 4-5). TSI numbers for transparency indicate a mesotrophic to early eutrophic classification (Figure 6). Oligotrophic and early mesotrophic lakes are often relatively deep, cool, clear, and stratify in the summer. White Lake TSI values, therefore, indicate good water column quality; the lake, however, is very shallow and warm.

As would be expected given relatively clear, warm and shallow water over soft substrate, White Lake provides a habitat very conducive to macrophyte growth. During past (<u>14</u>) and recent macrophyte surveys (Appendix III), macrophytes (Table 4) were found at 77 of 78 sample sites (sample sites = number of depth ranges).

Bushy pondweed (<u>Najas</u> sp.) is widely distributed and, overall, the most abundant macrophyte (Tables 5-7). This plant is found completely submerged and mostly on mucky substrates in the second and third depth ranges (greater than .5 meters) (Table 8). <u>Najas</u> is an annual (which reproduces solely by seeds), is most commonly

-19-

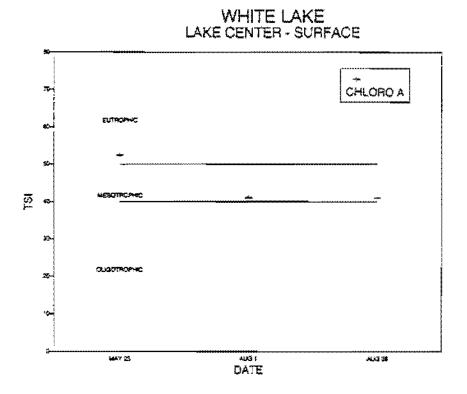


Figure 4. Trophic State Index for Chlorophyll <u>a</u>, White Lake, 1991.

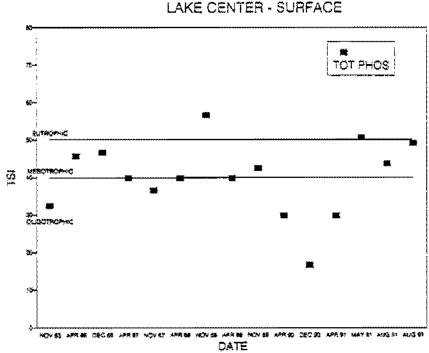


Figure 5. Trophic State Index for Total Phosphorous, White Lake, 1991.

WHITE LAKE LAKE CENTER - SURFACE

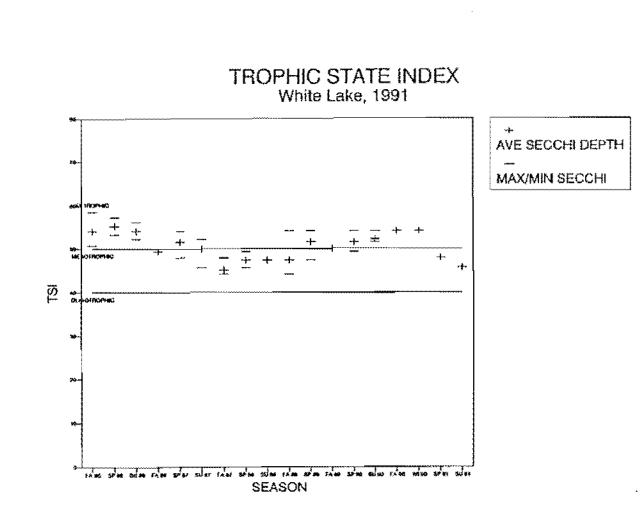


Figure 5. Trophic State Index for Secchi Depth, White Lake, 1991.

	•
Taxa Code	
	ERDE
(Ceratophyllum demersum)	
	HASP
( <u>Chara</u> sp.)	
	SLOCA
( <u>Elcdea canadensis</u> )	
	FILAL
	.EMMĭ
( <u>Lemna minor</u> )	
	RSPE
( <u>Myriophyllum</u> sp.)	
	(RSPI
( <u>Myriophyllum spicatum</u> )	
	IAJSP
( <u>Nejas</u> sp.)	
Nitella	ITFL
( <u>Nitella</u> sp.)	
	IUPSP
(Nuphar sp.)	
	IYMSP
(Nymphaea sp.)	
	IOPLT
	ONCO
( <u>Pontedaria cordata</u> )	
<b>1</b>	POTAM
(Potamogeton amplifolious)	
$\mathbf{I}_{\mathbf{i}}$	POTIL
(Potamogeton illinoensis)	1/3m35m
	POTPE
(Potamoqeton pectinatus)	NAME OF T
	POTPU
( <u>Potamogeton pusillus</u> ) White-stem pondweed	NORDO
	POTPR
(Potamogeton praelongus)	POTZO
	0120
( <u>Potamoqeton zosteriformís</u> ) Water Crowfoot	RANSP
	<i>Curot</i>
( <u>Ranunculus</u> sp.) Rush	CISP
$(\underline{Scirpus sp.})$	λ <sup>ε</sup> ν Τ Ο Γ.
	YPAN
(Typha angustifolia)	. 1 1 7 7 811
	YPLA
(Typha latifolia)	, <b></b>
	ALAM
(Vallisneria americana)	· * ****
	CANFA
(Zannichellia palustris)	
( CILLISSE VIEW & I ILE PICE IS W FILSE )	

Table 4. Macrophyte Species Observed, White Lake, 1991 (15).

\* Observed by WDNR in 1989

-22-

\_\_\_\_\_

Table 5.	Occurrence and Abundance of Macrophytes by Depth, White Lake, July 1991.
	ниуу —

Depth Ranges

.....

* of	(N=9) ∑ Abun- dance es (range)	2_(1 % of <u>Sites</u>	N=11) E Abun- dance (range)	<u>3 (N</u> % of <u>Sites</u>	<u>=5)</u> E Abun- dance <u>(range)</u>
CERDE 0 CHASP 11 ELOCA 0 FILAL 33 LEMMI 11 MYRSPE 33 NAJSP 44 NITSP 33 NUPSP 11 NYMSP 56 NOPLT 11 PONCO 56 POTAM 0 POTIL 11 POTPE 22 POTPU 11 POTPE 22 POTPU 11 POTPE 22 POTPU 11 POTPE 22 POTPU 11 POTPE 22 POTPU 11 POTPE 22 POTPU 11 VALAM 55 ZANPA 0	$\begin{array}{c} 0\\ 1(1)\\ 0\\ 4(1-2)\\ 2(2)\\ 6(1-3)\\ 10(2-3)\\ 6(1-3)\\ 1(1)\\ 8(1-2)\\ 0\\ 11(1-3)\\ 0\\ 1(1)\\ 2(1)\\ 1(1)\\ 2(2)\\ 1(1)\\ 2(2)\\ 1(1)\\ 0\\ 7(1-2)\\ 0\\ 5(5)\\ 9(1-3) \end{array}$	0 9 9 0 18 90 9 0 18 0 27 0 36 9 0 27 0 36 9 0 90 18 0 55 9 9 18 0 55 9 9	$0 \\ 1(1) \\ 1(1) \\ 0 \\ 4(2) \\ 38(1-5) \\ 2(2) \\ 0 \\ 3(1-2) \\ 0 \\ 5(1-2) \\ 0 \\ 9(2-3) \\ 1(1) \\ 0 \end{bmatrix}$	20 0 0 20 80 0 0 0 0 0 0 0 0 0 0 0 0 0 0	$\frac{1211(de)}{1(1)}$ $0$ $0$ $1(1)$ $20(4-5)$ $0$ $0$ $0$ $1(1)$ $0$ $12(2-4)$ $0$ $0$ $0$ $0$ $0$ $0$ $0$ $0$ $0$ $0$

			Dept	h Ranges		
CODE	% of	(N=9) E Abun- dance	% of	<u>(N=9)</u> E Abun- dance	<u>3 (N</u> % of	Σ Abun- dance
	<u>Sites</u>	<u>(range)</u>	<u>Sites</u>	<u>(range)</u>	<u>Sites</u>	<u>(range)</u>
CERDE CHASP	0 0	0 0	11 0	1(1) 0	0 0	0 0
ELOCA		2(2)	11	1(1)	0	0
FILAL LEMMI	0 0	0 0	0 0	0	0 0	0 0
MYRSP		0	11	1(1)	20	1(1)
NAJSP	78	15(1-4)	89	26(1-5)	60	11(3-5)
NITSP	22	3(1-2)	22	5(2-3)	0	0
NUPSP	0	0	0	0	0	0
NYMSP NOPLT	11 0	1(1) 0	22 0	3(1-2) 0	0 0	0 0
PONCO	44	9(2-3)	56	10(1-3)	Ő	0
POTAM	33	6(1-3)	44	7(1-2)	ō	õ
POTIL	11	2(2)	89	13(1-3)	40	6(3)
POTPE	44	4(1)	11	1(1)	0	0
POTPU	0	0	0	0	0	0
POTPR POTZO	11 22	1 271 27	56 67	9(1-3) 9(1-2)	40 40	5(2-3)
RANSP	0	3(1-2) 0	11	l(l)	0	2(1) 0
SCISP	22	3(1-2)	33	5(1-3)	Õ	õ
TYPAN	Ũ	0	0	0	0	0
TYPLA	11	5(5)	11	3(3)	0	0
VALAM	78	17(1-3)	89	14(1-3)	40	4(2)
ZANPA	0	0	0	e	0	0

Occurrence and Abundance of Macrophytes by Depth, White Lake, August 1991. Table 6.

> \*\* 3

.

.....

.....

**.** 

Table 7.	Comparison	of Occuri	cence as Per	rcent of	Total
	Abundance f	or Select	ed Macrophy	ytes by	Depth, White
	Lake, 1991.				· · ·

Species Code		Depth Range				
	1	-	ž	2		3
	JULY	<u>AUG</u>	JULY	<u>AUG</u>	TULA	<u>AUG</u>
NAJSP	13	21	31	25	48	38
POTFR	3	1	21	7	29	17
VALAM	12	24	4	14	0	14
PONCO	14	13	4	10	2	0
MYRSPE	8	0	3	1	2	3
POTIL	1	3	7	13	7	21
SCISP	9	4	7	5	0	0
TYPLA	6	7	1	3	0	0
NITSP	6	4	2	5	0	0
NYMSP	10	1	2	3	0	0

found in non-turbid water with hard substrates (15), and is rated as an excellent source of waterfowl food, but can reach nuisance levels. Bushy pondweed densities appear to have reached nuisance levels in White Lake and also to a point where they are detrimental to a more diverse plant community which typically provides a stable supply of forage organisms for fish and other aquatic organisms.

White-stem pondweed (<u>Potamogeton praelongus</u>) is the second most prevalent plant in White Lake (Tables 5-8). This plant typically does not reach nuisance levels and is a fair waterfowl food source which also provides fish with food and cover (<u>15</u>).

Table 8. Abundance Distribution and Substrate Relations for Selected Macrophytes, White Lake, July and August, 1991.

Transect	Substrate				Species Code		
		<u>najsp</u> 1 <u>A</u>	POTPR 1 A	VALAM PONCO	) <u>MYRSPE POTIL</u> I A I A	SCIEP TYPLA	N <u>TISP NYMSP</u> IA IA
A1	SAND	02	0 0	1 3 0 0	1000	000000	32 I 0
A2	MUCK	50	3 0	0 3 0 0	000	1100	00 0 0
AJ	MUCK	53	2 3	0 2 0 0	0103	00000	00 0 0
B1 B2 B3	SAND MUCK MUCK	0 1 5 3 5 5	0 0 3 0 4 2	2         1         3         2           0         I         0         3           0         I         0         3           0         I         0         3           0         2         0         0	00000 0001 0003	00000000000000000000000000000000000000	21 00 00 00 00 00
0	SAND		0 0	0 0 2 2	0 0 0 0	20 \$5	001010
0	Muck/Sand		2 1	0 1 0 1	0 0 0 2	03 03	02001
0	Muck/Sand		2 0	0 0 0 0	0 0 0 0	20 00	00000
D1	SAND	3 2	0)	2 3 0 0	3 0 0 0	10 Ŭ Û	0 0 0 0
D2	MLICK	3 2	41	0 ū 0 0	0 0 2 1	D0 DD	0 0 0 0
E1	SAND/MUCK		20	0210	2000	0200	0020
E2a	SAND/MUCK		23	0110	2002	00000	0020
E2b	MUCK		20	0010	0020	1010	0010
F1	SAND	2	0 0	0333	0 0 1 2	2100	00220
F2	SILT/SAND	5 3	4 3	0202	2 0 3 2	00000	000000
F3	SILT/MUCK	4 3	3 0	0010	0 0 2 0	00000	00000
G1	SAND	0 ()	0 0	0300	0 0 0 0	0000000	0 0 0 0 0
G2	SAND	1 4	0 0	2300	0 0 0 3	000000	2 0 0 0
G3	MUCK	4 ()	2 0	00000	1 1 2 0	00000	0 0 0 0
H1	SAND	32	0 0	1 2 0 0	0 0 0 0	000000	000000
H2a	Sa/MU/SI	32	3 0	0 2 1 1	0 0 0 0	00000	00000
H2b	MUCK/SILT	30	1 0	3 0 0 0	0 0 0 0	20000	00000
11	SAND/MUCK	(23	9 0	3 0 2 2	00000	2000	0 0 2 0
12	MUCK/SILT	53	2 1	0 1 2 3	0021	2100	0 3 0 2

.....

White Lake also has established areas of cattail (<u>Typha latifolia</u> and <u>Typha angustifolia</u>), purple loosestrife (<u>Lythrum salicaria</u>) and water milfoil (<u>Myriophyllum</u> sp.). These species can reach nuisance levels under certain conditions (<u>15</u>).

A dense stand of cattails is found on the south side of the island as well as along the shore. These stands, according to WLPA, appear to have been increasing for the last 20 years and concern has been expressed about this occurrence. Otherwise, overall macrophyte species dominance in White Lake does not appear to have changed substantially since 1989 (Table 9).

Table 9.	Comparison of Sum Abundance of Selected Macrophytes
	for Duplicated Transects, White Lake, 1989-1991.

	Sum Abu	ndance
Species Code	Ye	ar
	<u> 1989</u>	<u>1991</u>
NAJSP	32	36
POTPR	23	26
VALAM	9	5
PONCO	5	8
MYRSPE	1	8
POTIL	0	4
SCISP	5	7
TYPLA	5	6
NITSP	11	5
NYMSP	0	7

Species determination for water milfoil (<u>Myriophyllum</u> sp.) was not possible because of lack of distinguishing flower parts during the time of survey. The WDNR-LMD 1989 macrophyte survey, however, showed only Eurasian Milfoil (<u>Myriophyllum spicatum</u>) present in White Lake. This species is an exotic (not native to Wisconsin) and has shown the capability to outcompete native vegetation and reach nuisance levels quickly; this has not yet been observed in White Lake. Purple loosestrife which occurs on shore, adjacent to White Lake, is also an invader which tends to displace native vegetation in marsh areas along shores.

-28-

#### BASELINE CONCLUSIONS

- 1. White Lake proper water quality during the open-water season is good with respect to all parameters. Transparency is good, i.e., to bottom over most of this shallow lake, and total phosphorous is lower (.013 to .021 mg/l) than that normally found (.030 to .050) in lakes in this region. Higher phosphorous levels and lower DO occur in and near the usually rather stagnant inlet, but effects of this inflow on lake proper water quality do not appear significant.
- 2. White Lake, due to physical habitat conditions including shallow depth, high transparency, and predominantly soft substrate materials, supports prolific macrophyte growth which repeatedly reaches, despite rather intensive harvesting efforts (16), nuisance levels. Bushy pondweed (Najas sp.) and white-stem pondweed (Potamogeton praelongus) are dominant and the exotic Eurasian Milfoil (Myriophyllum spicatum) is present.
- 3. Dissolved oxygen depletion during winter has been and continues to be a major problem in White Lake. Partial fish kills still occur (last documented in 1986) and severe kills are anticipated during years with thick snow

-29-

cover. The aeration system is reported to only affect areas within 500 feet of the aeration units. The major cause of this problem appears to be related to decomposition of macrophytes rather than algae  $(\underline{6})$ .

 Long term management efforts should concentrate on water quality maintenance and effective practical macrophyte control.

-----

#### MANAGEMENT ALTERNATIVES DISCUSSION

Water Quality

White Lake is a rather large shallow lake with a small watershed. Direct agricultural influence is minimal and water quality is good during the open-water season. Riparian land use practices can have a major influence on this small lake and land owner diligence should be strongly emphasized and encouraged to maintain this condition. Major concerns are sediment and nutrient inputs; common sense approaches are relatively easy and can be very effective in minimizing these inputs.

Proper septic upkeep is especially important in White Lake because predominant soils are either too mucky to permit required flow-through or too sandy to permit effective filtration by soil particles. An improperly functioning septic system can cause excessive bacterial or nutrient input and cause algal and macrophyte growth in the near-shore areas of the lake. Owners should also use phosphate- or phosphorous-free detergents, curb unnecessary water use, and avoid dumping chemicals down drains.

Land practices can minimize both nutrient and sediment inputs. Lawn fertilizers should be used sparingly, if at all. If used,

-31-

the land owner should use phosphate-free fertilizers and apply small amounts more often instead of large amounts at one or two times. Composting lawn clippings and leaves can reduce nutrient inputs to the lake. If leaves are burned, it should be done in an area where the ash cannot wash directly into the lake (<u>17</u>).

Creation of a buffer strip with diverse plants at least 20 feet wide immediately adjacent to the lake can control wave erosion, trap soil eroded from the land above, increase infiltration (to filter out nutrients and soil particles), shade areas of the lake to reduce macrophyte growth (especially on south shores), and provide fish cover. Placement of a low berm in this area can enhance effectiveness of the buffer strip by further retarding runoff during rainfalls. A buffer zone not only protects lake water quality but creates habitat for wildlife and provides privacy.

Placement of rock rip-rap can also retard erosion and soil loss related to wave erosion, ice expansion and wind-thrown ice. A rip-rapped area two feet wide over filter cloth with rocks about 4-7" in diameter can be a very effective barrier. A WDNR permit is required for rip-rapping.

There are numerous informational sources available to land owners with questions regarding land management practices. Some sources are outlined in Appendix IV.

-32-

Dissolved oxygen depletion under ice is, and will probably continue (as long as prolific macrophyte growth continues), to be a major problem in White Lake. Aeration, through maintenance of open water and direct introduction of oxygen to the water column, can be very effective in better maintaining numerous year classes of fish. Continued operation of the existing aerator, at least, is strongly recommended, though steps should be taken to assess its effectiveness. SCUBA observation of fish concentrations and activity in aerated areas of the lake may give insight as to possible system upgrades.

#### Macrophytes

Control of dense macrophyte growth should be the major management objective on White Lake. Existing macrophytic growth affects the resource not only aesthetically, but physically (e.g. organic sediment build-up) and biologically (e.g. winter fish stress, critical habitat reduction) as well. Numerous methods of macrophyte control ranging from radical habitat alteration to more subtle habitat manipulation are available and are discussed below relative to White Lake applicability.

Dredging is a drastic form of habitat alteration. Dredging could range from massive whole-lake sediment removal to a depth (about 14 feet) at which macrophyte growth would be retarded due to reduced sunlight (<u>16</u>) to spot dredging of limited (high priority) areas with subsequent in-lake deposition of sediment to create islands. Large scale sediment removal is very costly; a previous estimate in 1986 for this on White Lake was about \$60 million. Spot dredging, because of lower cost is a reasonable alternative in some cases. The success potential for spot dredging in White Lake is very low, however, due to the shallow water habitat and high potential for wind-driven sediment redistribution (<u>18</u>). Neither form of dredging presently appears appropriate for White Lake in the near term.

Chemical treatment has been shown to eradicate some undesirable species and leave others intact. The WDNR strongly discourages the use of chemicals because of nutrient release, oxygen depletion, sediment accumulation, bioaccumulation, unknown environmental hazards and the provision of a potential avenue for invasion of exotic species. Chemical treatment should not be considered for White Lake at this time.

Partial drawdown can be an effective macrophyte control method and is implementable to some degree in White Lake. Lowering the water level 12-18" would expose littoral area roots, tubers and rhizomes of macrophytes to freezing conditions in the winter and could eliminate some of the near-shore species. A summer drawdown could aid the mechanical harvester in reaching macrophytes

-34-

in deeper areas of the lake. The partial drawdown still permits some recreational use of the lake and may, within regulatory constraints, be implemented by the lake association (<u>19</u>). Potential problems with this method are that some species are reported to increase in density after drawdown (including bushy pondweed) and that restoration of lake level may be difficult and take several years during dry years or seasons.

Aquatic plant screens have been shown to reduce plant densities in other lakes and may be applicable here. A fiberglass screen or plastic sheet is placed and anchored on the sediment to prevent plants from growing. This may also make some sediment nutrients unavailable for algal growth. Screens have to be removed each fall and cleaned in order to last a number of years.

A newer technique consists of rototilling sediments to destroy plant roots and appears to be effective in controlling plant growth for a relatively longer period than harvesting. The process is about the same cost per hour as a contracted mechanical macrophyte harvester. A potential problem is disturbance of the sediments and resuspension of nutrients or toxics.

Installation of floating platforms (black plastic attached to wooden frames) just after ice-out can shade the sediments, restrict plant growth and help to open corridors for swimming or

-35-

boat navigation. Shading is usually required for three weeks to two months to significantly impact nuisance plant growth (20). Potential drawbacks include limited spatial applicability and elimination of use of the area while the platform is in place.

Remaining control methods consist, in one form or another, of macrophyte harvest. It is a commonly used technique which can be applied on a widespread or localized basis. Its efficiency, based on method of cut/harvest, can vary substantially with depth.

Several conditions should be considered with respect to macrophyte harvest in White Lake. Nuisance macrophyte growth on White Lake is widespread and would require intensive application to achieve lake-wide effect. Secondly, the most abundant macrophyte in the lake is bushy pondweed which spreads solely by seed dispersal. Thirdly, the exotic Eurasian Milfoil is present in White Lake and spreads easily by fragmentation; strong consideration should also be given to the potential of this species to invade areas where competing macrophytes have been removed.

Macrophyte harvesting is typically conducted with a mechanical harvester which cuts the vegetation and removes (harvests) it onto a platform for out-lake disposal. This type of harvester is currently operated throughout the open-water season on White

-36-

Lake. Over 100 "loads" (i.e. more than in any past year of effort) were removed in 1991. Despite this effort, only marginal success in maintenance of "boat lanes" was achieved and no long term improvement overall was observed. Given the previously mentioned precautions regarding bushy pondweed and Eurasian Milfoil dispersal, present harvest practices may even enhance the nuisance macrophyte problem through seed dispersal, fragmentation or incomplete removal. Indiscriminate power boat usage outside maintained boat lanes, through formation of "prop cut" floating weed masses, may also contribute to this problem.

Selective SCUBA assisted harvest has been shown to effectively manage some macrophytes in deeper areas where the harvester cannot reach bottom. It can also be used to target only desired species (bushy pondweed and Eurasian Milfoil). This method is labor intensive, but has proved to effectively reduce nuisance plant levels for up to two years (18).

Raking weeds (using an ordinary garden rake) in the frontage area can be a very effective localized plant control method when done on a regular basis. Such concentration on the shallow water areas would reduce efforts expended on mechanical or SCUBA assisted methods.

Macrophyte control techniques vary considerably with respect to cost-effectiveness. To ensure selection of the most cost-

-37--

-38-

effective implementational approach to White Lake macrophyte control, WLPA should consider a combination of techniques with localized and/or seasonal application "demonstration plots." These plots, to be most effective, need to be well documented and closely watched with respect to the many field variables present in White Lake.

#### MANAGEMENT RECOMMENDATIONS

WLPA should strongly encourage riparian land owner diligence with respect to septic tank operation/condition, creation of shoreline buffer strips and proper fertilization practices to maintain good existing water quality.

Winter aeration should be continued, at least, at its present level to provide some relief to the fishery during winter low dissolved oxygen stress. Additional monitoring to determine present spatial effect should be conducted and the potential need for expanded aeration assessed.

Macrophyte control, which eventually would have to be intense and widespread to achieve noticeable improvement, should heavily emphasize minimization of species at nuisance levels (bushy pondweed and Eurasian Milfoil dispersal) and the build-up of inlake organic sediments. Near-term procedure according to the following rationale is recommended:

Control of nuisance macrophytes should be implemented by riparian landowners in their immediate shoreline area extending out to a depth of about three feet. Macrophyte

-39-

control at these depths, where harvester efficiency is greatly reduced, can be accomplished relatively easily by the landowner through raking.

Existing mechanical harvesting may be intense and widespread, if desired, but only early in the season to minimize seed dispersal. Boat lanes should be well marked (buoyed) during this time frame. Later season mechanical harvesting should be confined to areas where harvester efficiency is high and to well marked "lanes", with emphasis on <u>complete and efficient removal</u> of cut macrophytes. Informational brochures/posters should be distributed or displayed at accesses to discourage unnecessary macrophyte disruption by power boats outside of lanes.

- Demonstration plots to evaluate efficiencies of various combinations of methods should be concurrently implemented. Experimental designs should include:
  - Shallow vs. deep water (depth related
     efficiency with draw-down implications)
  - Mechanical vs. SCUBA assisted harvest (relative species/time frame efficiency)
  - Documentation of taxonomic changes (successor species)

-40-

- Evaluation of transplanting/seeding (species competition/growth characteristics) and creation of edges around desirable species beds
- Eurasian Milfoil beds should be identified and selective SCUBA aided removal implemented.

Substrate characterization (specifically to determine depth of silt to sand) may be undertaken to evaluate potential for future localized dredging to expose less productive substrate; also has implication to partial drawdown alternative.

#### IMPLEMENTATION

\_\_\_.**}**\_\_

The success of any lake management plan relates directly to the ability of the association/district to obtain funds and regulatory approval necessary to implement the plan. The WLPA was formed in 1983 under provisions of Chapter 181, Wisconsin Statutes. The WLPA is a voluntary association that does not have a lake district's specific legal or financial powers (to adopt ordinances or levy taxes or special assessments) to meet plan objectives.

The White Lake watershed is located within the political jurisdictions of the Town of Royalton, County of Waupaca and the State of Wisconsin. These units have the power to regulate land uses and land use practices. Waupaca County ordinances and Plans possibly pertinent to the White Lake plan are summarized in Appendix V.

Potential sources of funding for implementation projects are listed in Appendix VI.

-42-

#### LIST OF REFERENCES

- 1. North American Lake Management Society. 1988. <u>The Lake</u> and <u>Reservoir Restoration Guidance Manual (First Ed.)</u>. EPA 440/5-88/1002. and N.A.C.M.S. 1988. EPA 445/5-88/002.
- 2. Shaw, Byron, and Chris Mechenich. 1987. <u>A Guide to</u> <u>Interpreting Water Quality Data</u>. Unpublished.
- 3. Wisconsin Department of Natural Resources, Bureau of Water Resource Management. 1983. Inland Lake Feasibility Studies. Unpublished.
- 4. United States Department of Agriculture, Soil Conservation Service. 1984. <u>Soil Survey of Waupaca</u> <u>County Wisconsin</u>.
- 5. Wisconsin Department of Natural Resources. 1991. <u>Wisconsin Lakes</u>. PUBL-FM-800 91.
- 6. Wisconsin Department of Natural Resources. Water Files on Aeration and Fish Surveys. Unpublished.
- 7. Lippelt, I.D. and R.G. Hennings. 1981. <u>Irrigable Land</u> <u>Inventory--Phase 1 Groundwater and Related Information</u>. Wisconsin Geological and Natural History Survey.
- APHA. 1989. <u>Standard Methods for the Examination of</u> <u>Water and Wastewater</u> (17th ED.). American Public Health Association. American Public Health Association Washington, DC 20005.
- 9. Wisconsin Department of Natural Resources. 1986. <u>Protocol for Monitoring Long Term Trend Lakes</u>. Draft. Unpublished.
- 10. Wisconsin Department of Natural Resources. 1990. <u>Self</u> <u>Help Monitoring Program With Specific Data from 1986-</u> <u>1988</u>. PUBL-WR-233 90.
- 11. Wisconsin Department of Natural Resources, Bureau of Research. 1987. <u>Wisconsin Lake Water Chemistry Summary</u> <u>File Data</u>. Unpublished.
- 12. Omernik, James M. et. al. 1988. <u>Summer Total</u> <u>Phosphorous in Lakes: A Map of Minnesota, Wisconsin, and</u> <u>Michigan, USA</u>. <u>Environmental Management</u> 12(6): 815-825.

# -44-

#### LIST OF REFERENCES (CONTINUED)

- 13. Carlson, R. E. 1977. <u>A Trophic State Index for Lakes</u>. Limnol. Oceanogr. 22(2): 361-9.
- 14. Wisconsin Department of Natural Resources-Lake Michigan District. 1989. <u>White Lake-Waupaca County Macrophyte</u> <u>Survey</u>. Unpublished.
- 15. Nichols, Stanley A., and James G. Vennie. 1991. <u>Attributes of Wisconsin Lake Plants</u>. University of Wisconsin-Extension.
- 16. White Lake Preservation Association. Miscellaneous notes--Water Quality and Lake History. Unpublished.
- 17. Wisconsin Department of Natural Resources. 1988. <u>Home</u> <u>and Garden Practices for Lake Protection</u>. PUBL-WR-188.
- Wisconsin Department of Natural Resources-Lake Michigan District. 1990. <u>Reconnaissance Report: Aquatic Plant</u> <u>Management</u>. Unpublished.
- 19. Personal contact with Tim Rasman (WDNR-LMD) and Sandy Engel (WDNR-Madison).
- 20. Moore, M. Lynn. 1987. <u>NALMS Mangement Guide for Lakes</u> and <u>Reservoirs</u>.
- 21. Wisconsin Department of Natural Resources. 1987. Becoming a Lake-Front Property Owner. PUBL-WR-171 87.

#### -45-

#### APPENDIX I PUBLIC INVOLVEMENT ACTIVITIES SUMMARY White Lake Management Plan

The White Lake Preservation Association (WLPA) initiated steps to develop a comprehensive lake management plan inder the Wisconsin Department of Natural Resources (WDNR) Lake Management Planning Grant Program in the fall of 1990. The grant was received on December 20, 1990. A public involvement program was immediately initiated as part of the planning process. The following is a summary of major public involvement efforts.

#### Planning Advisory Committee

A Planning Advisory Committee comprised of representatives from WDNR, IPS, the White Lake Aeration-Conservation Club, the Town of Royalton, the Waupaca County Conservation Department and Committee, Waupaca County UW-Extension and the Waupaca County Zoning was established at the start of the program. The committee provided direction during the planning program and served as main reviewer of the draft plan document,

#### Brochures

Í

ļ

A brochure entitled, "White Lake Management Planning Program", was developed initially to acquaint WLPA members and others about the objectives and elements of the program. The brochure also included a brief history of the lake and described how members of the WLPA could get involved. Approximately 600 copies of the brochure were produced and distributed.

A plan brochure will also be produced. It will be made available for WLPA use and distribution when the plan has been approved by the WDNR. The brochure will describe the main features of plan development, plan recommendations and pertinent information specific to implementation.

#### Newsletter

The WLPA newsletter, "White Lake Clipper", with a monthly distribution of about 200 copies, provided updates on the planning effort throughout the program.

#### <u>Meetings</u>

The WLPA conducted monthly meetings for its members and other interested parties. Meeting agenda included progress reports and guest speakers on various aspects of lake management (UW-Extension Waupaca County Resource Agent, UW-Stevens Point Extension Lake Specialist and IPS among others). All meetings

# APPENDIX I (Continued)

were open to the public. Information on the planning program was also available at WLPA's fisheree and annual cook-out.

#### Print Media

The "Weyauwega Chronicle", a local weekly newspaper, published articles on the planning effort throughout the course of the program.

#### <u>Other</u>

The WLPA played a key role in the development of the Waupaca County Lake Association. The overall objective of the association is to provide a forum to facilitate timely exchange of lake management planning information with emphasis on Waupaca County. The Waupaca County Lake Association conducted a half-day workshop on lake management planning, water sampling and lakeshore landscaping.

## APPENDIX II

L L

l J

j j

# HISTORIC WATER QUALITY DATA WHITE LAKE, WAUPACA COUNTY, WI 11/85 - 04/91

	* *	Date		~** * * * * <b>* * * * * * * * *</b> *	aaaaa bu naddaayy	~ + <b>*</b> * * <b></b>	Center L	ake Surfa	66			, Wain a v - r 4 trit it it i	**{	Oulet -	****
Parameter	Unit	11/85	04/86	12/86	04/87	11/87	04/28	11/38	04/89	11/89	04/90	12/90	04/91	10/84	11/85
pH1	SU	7.96	8.05	7.81	7,91	8.24	7.78	8,20	7.87	8.04	8.12	7.33	7.9%	830	7.96
Conductivity	umhos/cm	221	164	220	206	223	216	226	220	217	220	221	216	186	221
Alkalinity	mg/I CaCO <sub>a</sub>	130	86	1112	92	96	92	96	108	92	116	96	168	84	110
T. Hardness	mg/l CaCO <sub>a</sub>	103.5	86.9	166.3	96	108	104	116	116	112	120	104	112	86	103.5
T. React. Phos.	നെ പ്ര	< .002	0.10	.010	< .002	< .002	.002	010.	.002	< .002	< .002	.008	< .002	010	NA
T. Phos.	mg/l	.006	,016	.015	,010	.008	010.	.032	.010	.012	.005	.002	<b>.x.</b> 3	.015	.06
Aanooniam	mg/l	.17	.24	.30	.07	,11	Ð.	.06	< .02	.10	,05	.40	.10	.12	.17
NO <sub>2</sub> /NO <sub>3</sub>	тgЛ	<u>80.</u>	,12	.05	.01	.01	£0, >	.02	.20	.01	.05	.10	.05	80.	.08
Tor Kelj N	mg/l	1,70	1.17	1,45	1.12	1.22	.60	1.60	1.25	1.38	35	1.42	.7.	1,20	1.70
N/P Raiss		29.7	80.6	100.0	1120	153.8	60.0	50.6	145.0	115.8	80.0	69.1	166.0	85.3	29.7

-47-

## -48-

٠ ·

# APPENDIX III MACROPHYTE SURVEY DATA WHITE LAKE, JULY AND AUGUST, 1991

Transcel	Substrate				Species Code	
		<u>Najsp</u> J <u>A</u>	POTPR J A	VALAM PONCO	$\frac{MYRSPE}{I \Delta} \frac{POTIL}{I \Delta} \frac{SCISP}{I \Delta}$	<u>TYPLA NITSP</u> <u>NYMSP</u> <u>I A I A</u> <u>I A</u>
A1	SAND	02	0 0	1300	10000000	0 0 3 2 1 0
A2	MUCK	50	3 0	0300	0000111	0 0 0 0 0 0
A3	MUCK	53	2 3	0200	010305	0 0 0 0 0
81	SAND	0 1	00	21 32	0 0 0 0 0 0 0 0 0 0 0 0 0 0 0 0 0 0 0	002100
82	MUCK	5 3	30	01 03		00000000
81	MUCK	5 5	42	02 00		00000
€r Koz	Sand MUCK/Sand MUCK/Sand	0 0 5 4 2 0	0 0 2 1 2 0	0022 0101 0000	0 0 0 0 2 0 0 0 0 2 0 3 0 0 0 0 2 0	55000100 0302001 00000
D1	SAND	3 2	0 )	2 3 0 0	3000010	01 00 00
D2	MUCK	3 2	4 1	0 0 0 0	002100	04 00 04
E1	SAND/MUCK		2 0	0 2 1 0	2 0 0 0 0 0 2	0 0 0 0 2 0
E29	Sand/Muck		2 3	0 1 1 0	2 0 0 2 0 0	0 0 0 0 2 0
E25	Muck		2 0	0 0 1 0	0 0 2 0 1 0	1 0 0 0 7 0
рі	Sand	2 1	0 0	03333	0 0 1 2 2 1	0 0 0 0 2 0
F2	Silt/Sand	5 3	4 3	0202	2 0 3 2 0 0	0 0 0 0 0 0
F3	Silt/Muck	4 3	2 0	0010	0 1 2 0 0 0	0 0 0 0 0
G1	SAND	à 0	U Ĥ	0300	00000000000000000000000000000000000000	0 0 0 0 0 0 0
G2	Sand	1 4	U Ĥ	2300		0 0 2 0 0 0
G3	Muck	4 0	2 U	0000		0 0 0 0 0 0
142n 142n 1121	SAND Sa/MU/SI MUCK/SILT	3 2 3 2 3 0	0 0 3 0 1 0	1200 0211 3000	0 0 0 0 0 0 0 0 0 0 0 0 0 0 0 0 0 0 0	00000000000000000000000000000000000000
11	SAND/MUCK	23	$   \begin{array}{ccc}     0 & 0 \\     2 & 1   \end{array} $	3022	000020	00000020
12	MUCK/SILT	53		0123	002121	0000302

# APPENDIX III MACROPHYTE SURVEY DATA WHITE LAKE, JULY AND AUGUST, 1991

Transect	Substrate	Species Code							
		CERDE LA	<u>сназр</u> 1 д	ELOCA 2 A	$\frac{FILAL}{I}$	LEMMI NUP	<u>POTAM POTPE</u>	$\frac{POTPU}{\underline{J} \underline{A}} = \frac{POTZO}{\underline{J} \underline{A}}$	
A1 A2 A3	SAND MUCK MUCK	0 0 0 0 0 0	0 0 3 0 2 0	0 0 0 0 0 0	1 0 0 0 0 0	0 0 0 0 0 0 0 0 0 0 0 0 0	0300 0200 0000	00000000 00000000 000001	
B1 112 113	SAND MUCK MUCK	8 0 8 8 8 9	0 0 0 0 0 0	0 0 0 0 0 0	0 0 0 0 0 0	0 () () () 0 () () () 0 () () () () () () () () () () () () ()	02 00	00000000000000000000000000000000000000	
a G	SAND MUCK/SAND MUCK/SAND	0 0 0 0 0 0	0 0 0 0 0 0	0 0 0 0 0 0	2 0 0 0 0 0	2000 00000 00000	00 00	0000000 000000000	
D1 D2	SAND MUKIK	0 û 0 0	6 0 6 0	0 0 0 0	2 0 5 0	0 0 0 0 0 0 0 0		0 0 0 0 0 0 0 0 0 0 0 0 0 0 0 0 0 0 0	
ei E24 E26	SAND/MUCK Sand/Muck Muck		1 Û 1 I 0 Q	0 2 0 1 0 å	0 0 U U 0 C	000000 000000 000000	00 10	00 00 00 00 00 00	
F) F2 F3	SAND Silt/Sand Silt/MUCK	10 00 00	0 0 0 0	0 0 0 0 0 0	0 0 0 0 0 0	000000 000000 000000	• • • • • • • •	0010 0031 00000	
G1 G2 G3	SAND Sand Muck	0 0 0 D 0 D	0 0 0 0 0 0	0 0 1 0 0 0	0 0 0 0 0 0	0000000 000000 000000	06 00	0 0 0 0 0 0 1 0 0 0 0 0	
FX1 132,4 13204	SAND SA/MU/SI MUCK/SILT	0 0 0 0 0 0	0 0 0 0 0 0	0 0 0 0 0 0	$\begin{array}{ccc} 0 & 0 \\ 0 & 0 \\ 0 & 0 \end{array}$	0 0 0 0 0 0 0 0 0 0 0 0 0 0 0	0 0 0 0	(1 0     0     2       (1 0     0     1       (1 0     0     0	
1900 P2	SAND/MUCK MUCK/SILT	. () () () ()	0 0 0 0	0 0 U Ü	00 00	0000 0020		0 0 0 0 0 0 0 0 0	

ALC: NO.

# APPENDIX III MACROPHYTE SURVEY DATA WHITE LAKE, JULY AND AUGUST, 1991

Transect	Substrate	Species Code						
		<u>ransp</u> 1 <u>A</u>	<u>TYPAN</u> <u>J</u> <u>A</u>	<u>zanfa</u> I <u>A</u>	NOPLT JA			
A1 A2 A3	SAND MUCK MUCK	0 0 0 0 0 0	0 0 0 0 0 0	00 11 00	• • • •			
81 82 83	SAND MUCK MUCK	00 00 00	0 0 0 0 0 0	0 0 0 0 0 0				
	SAND MUCK/SAND MUCK/SAND	0 0 1 1 0 0	0 0 0 2 0 D	0 0 0 0 0 0	• • • •			
Dt D2	SAND MUCK	0 0 0 0	0 0 0 11	1) 1) () ()	• • • •			
E) E24 E24	SAND/MUCK Sand/Muck Muck	00 00 00	0 0 0 0 0 0	00 00 00	• • • •			
F) F2 F3	SAND SILT/SAND SILT/MUCK	0 0 0 0 0 0	0 0 0 0 0 0	0 0 0 0 0 0	* * * *			
(H (R (3)	SAND SAND MUCK	00 00 00	0 0 0 0 0 0	0 0 0 0 0 0	0 .			
112a 112a 112b	SAND Sa/MU/SI MUCK/SILT	0 0 0 0 0 0	09 00 00	0 0 0 0 0 0	• # • # • •			
1) 12	SAND/MUCK MUCK/SILT	00 00	0 0 0 0	0 0 0 0	к ~ к ~			

.

#### APPENDIX IV SOURCES OF INFORMATION AND ASSISTANCE (21) White Lake, Waupaca County

Department of Natural Resources:

Waupaca Area Office N2490 Hartman Creek Road Waupaca, WI 54981 715-258-2372 or

Lake Michigan District Office Tim Rasman Lakes-LMD 1125 N. Military Road, Box 10448 Green Bay, WI 54307-0448 414-497-6034

Can answer questions on lake management, groundwater, water quality, fisheries, regulations, zoning and wildlife or direct you to someone that can be of help.

East Central Wisconsin Planning Commission:

Ken Theine RP, ECWRPC 132 N. Main Street Menasha, WI 54952 414-729-4770

Has information regarding zoning and building planning information as well as information on land use.

Environmental Task Force:

Environmental Task Force College of Natural Resources UW-Stevens Point Stevens Point, WI 54481

Will test soils, lake water or well water.