



815 Prosper Road De Pere, WI 54115 920.338.8860 www.onterra-eco.com

Sources:
Data: Roads and Hydro: WDNR
Aquatic Plant Survey: Onterra, 2013
Map Date: October 9, 2013
Filename: Long(CalMan\_EWM\_PB\_Aug13.mxd)



## Eurasian water milfoil (August 2013)

Highly Scattered

Scattered (~2.2 acres)

Dominant (~2.7 acres)

Highly Dominant (~7.5 acres)

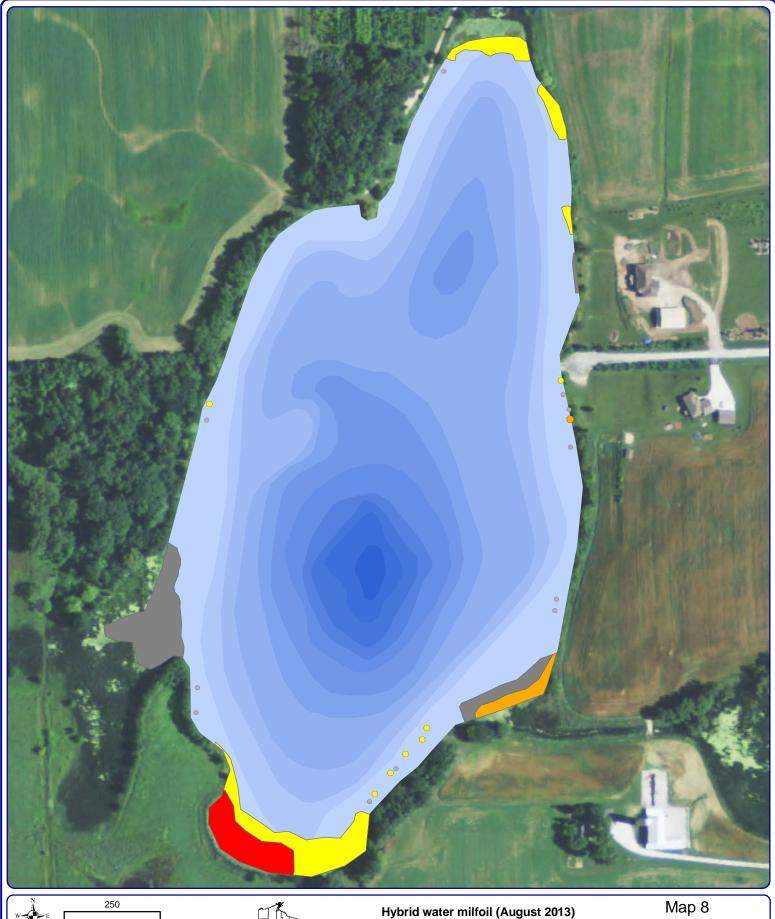
Surface Matting (~7.3 acres)

Single or Few Plants Clumps of Plants

Small Plant Colony

Map 7 Long Lake
Manitowoc County, Wisconsin

**2013 EWM Survey Results** 





815 Prosper Road De Pere, WI 54115 920.338.8860 www.onterra-eco.com

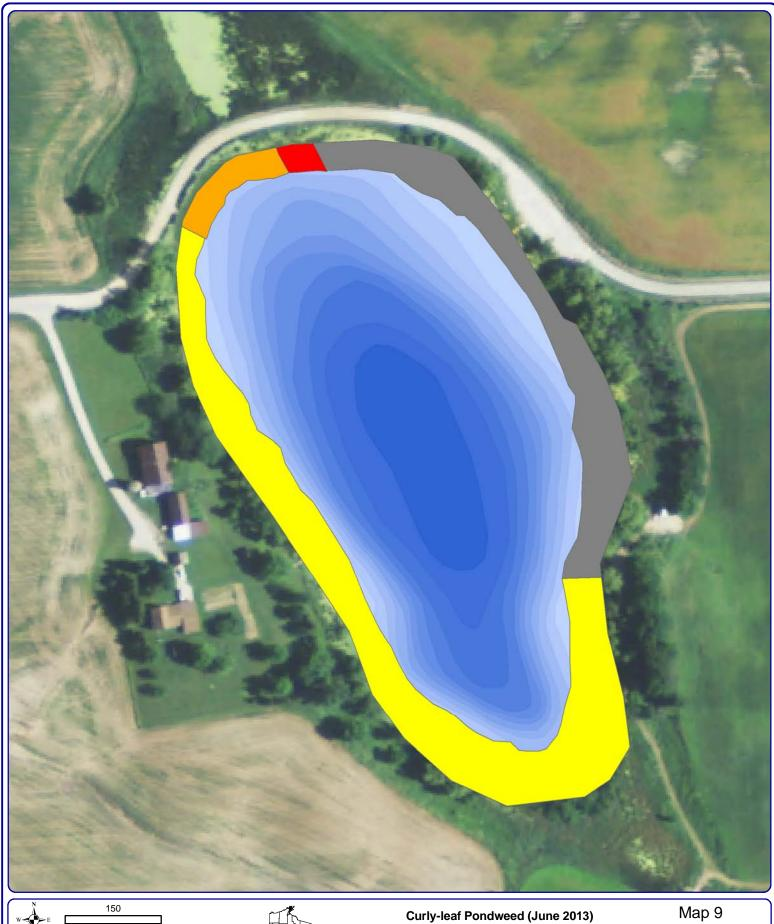
Sources: Data: Roads and Hydro: WDNR Aquatic Plant Survey: Onterra, 2013 Map Date: October 9, 2013 Filename: BeckerCalMan\_EWM\_PB\_Aug13.mxd



- Highly Scattered Scattered (~0.9 acres)
  - Dominant (~0.9 acres)
  - Highly Dominant (~0.2 acres) Surface Matting (~0.5 acres)
- Single or Few Plants
- Clumps of Plants
- Small Plant Colony

Becker Lake Calumet County, Wisconsin

2013 Hybrid EWM **Survey Results** 





815 Prosper Road De Pere, WI 54115 920.338.8860 www.onterra-eco.com

Sources:
Data: Roads and Hydro: WDNR
Aquatic Plant Survey: Onterra, 2013
Map Date: October 9, 2013
Filename: RoundCalMan\_CLP\_Jun13.mxd



Highly Scattered

Scattered (~1.1 acres)

Highly Dominant (~0.2 acres)

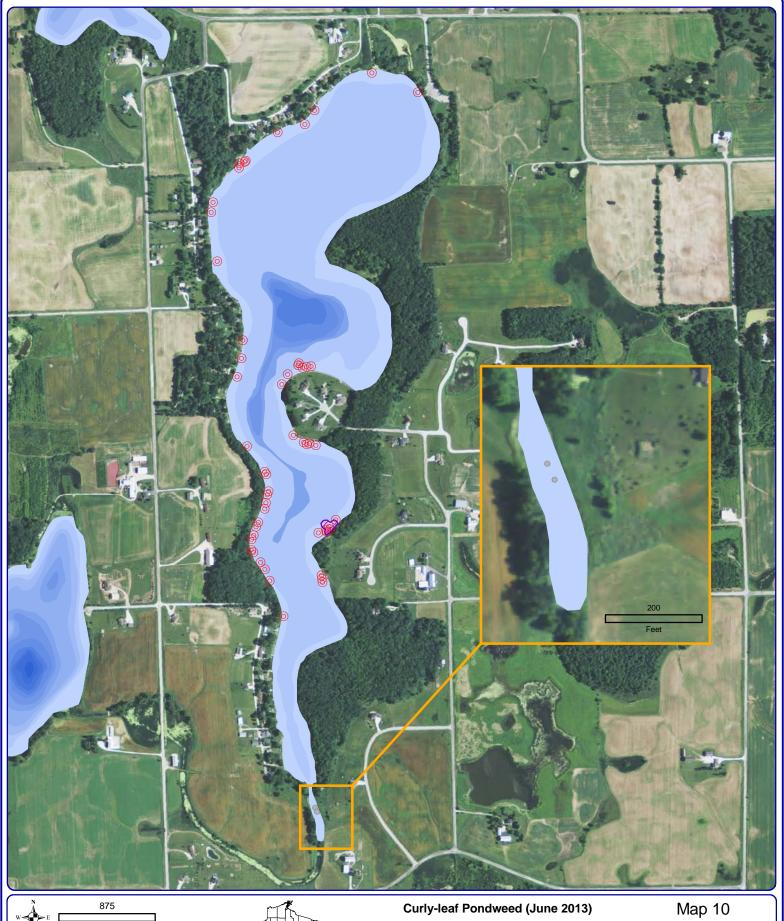
Surface Matting (~0.1 acres)

Dominant (~2.2 acres)

- Single or Few Plants Clumps of Plants
- Small Plant Colony

Round Lake Calumet County, Wisconsin

2013 CLP **Survey Results** 





Sources:
Data: Roads and Hydro: WDNR
Aquatic Plant Survey: Onterra, 2013
Map Date: October 9, 2013
Filename: LongCalMan\_CLP\_Jun13.mxd

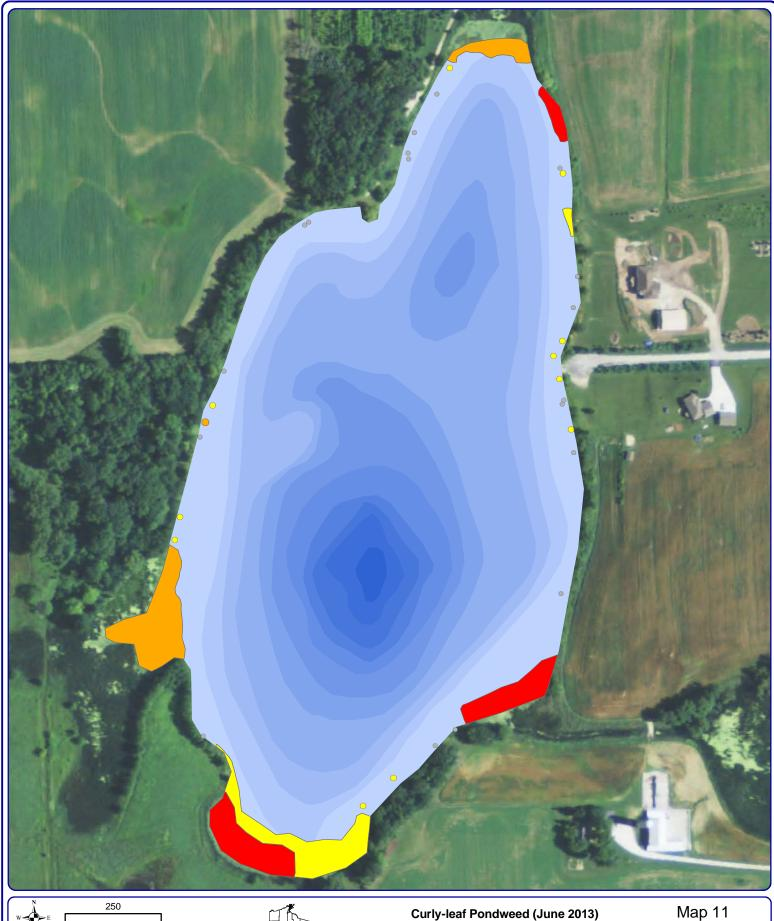


- Highly Scattered
- Scattered
- Dominant Highly Dominant Surface Matting
- Single or Few Plants
- Clumps of Plants
- Small Plant Colony

2009 CLP Location 2009 CLP Colony

Long Lake
Manitowoc County, Wisconsin

2013 CLP **Survey Results** 





815 Prosper Road De Pere, WI 54115 920.338.8860 www.onterra-eco.com

Sources: Data: Roads and Hydro: WDNR Aquatic Plant Survey: Onterra, 2013 Map Date: October 9, 2013 Filename: BeckerCalMan\_CLP\_Jun13.mxd



Highly Scattered

Scattered

- - Dominant (~0.7 acres) Highly Dominant (~0.9 acres)

Surface Matting (~1.0 acres)

- Single or Few Plants Clumps of Plants
- Small Plant Colony

Becker Lake Calumet County, Wisconsin

**2013 CLP Survey Results**