

Oconto Electric Cooperative "Owned by these we serve"

ORIGINAL

OFFICE THE SECRETARY

03 OCT 28 PM 2: 16

FEDERAL ENERGY REGULATORY COMMISSION

October 27, 2003

Ms. Magalie Roman Salas, Secretary Federal Energy Regulatory Commission Mail Code: CTCA, HL 21.3 888 First Street, N.E. Washington, D.C. 20426 FERC Project No. 1981 015

Dear Secretary Salas:

As per the Order Issuing New License for the Stiles Hydroelectric Project (FERC Project No. 1981) dated February 26, 2003, Oconto Electric Cooperative (OEC) is enclosing documentation of the recently completed Exotic Species Control Plan for 2003, required in Article 407 of the License.

The Exotic Species Control Plan specifically addresses purple loosestrife (Lythrum salicaria.) A copy of the plan is attached as Exhibit I.

Prior to conducting the required survey to map the occurrences of purple loosestrife, OEC consulted with Tom Meronek, Greg Sevener and Laura Herman of the Wisconsin Department of Natural Resources (WDNR) and with Judie Gowaski, Ken Tomansky and Sharon Seidl of the Machickanee Advancement Association (MAA). The MAA is the property owners association around the flowage that is created by the Stiles hydroelectric facility. Also contacted was the Wisconsin Wetlands Association (WWA). Sharon Seidl of the MAA attended a training workshop conducted by the WWA. It was agreed that OEC and MAA would cooperate in the survey work and that upon completion of the survey, results would be provided to the WWA as well as to FERC and the DNR.

The purpose of the survey was to identify and quantify possible colonies of purple loosestrife. If colonies of 1-5 plants were found on OEC owned land, removal or treatment was required. OEC owns only a total of about 14 acres around the

FERC Project No. 1981 Article 407 – Exotic Species Plan 10/24/03 Page 2

project. If colonies were found on private land, OEC was responsible for contacting the property owners and encouraging them to remove and destroy the plants.

On July 29, 2003 Kent Lyng and Jan Stranz of OEC conducted a shore survey of lands owned by OEC. Exhibit II (a) is a copy of the survey data sheet and Exhibit II (b) is a copy the map that together indicate the occurrences of purple loosestrife on OEC owned land. The surveyors noted GPS coordinates for the locations of the plants. Also recorded on the survey sheet are the treatment measures that were taken to eliminate the purple loosestrife colonies.

On August 19, 2003 Sharon Seidl and Judie Gowaski of the MAA conducted a survey by water of the shoreline of the Machickanee Flowage. They located only a few small colonies of the plant and were able to identify the property owners on whose land the purple loosestrife was found. The surveyors noted locations on a map and indicated the GPS coordinates for the plants they discovered. Their survey sheet is included as Exhibit III (a) and their map is Exhibit III (b).

After both surveys were completed, all results were sent to the WWA by the MAA for inclusion with statewide purple loosestrife survey data.

OEC and MAA prepared and jointly signed two different types of letters that went out to all property owners around the Machickanee Flowage. The letter directed to property owners on whose land purple loosestrife was found is included as Exhibit IV (a). Another letter, included as Exhibit IV (b), was sent to all other property owners around the flowage. Each letter contained brochures and wallet cards provided by the WDNR describing purple loosestrife and methods of controlling it. Exhibit V is a copy of the covers of the information brochures. A total of 123 letters were mailed to property owners on August 25, 2003.

In an effort to notify the public of the importance of controlling exotic species, OEC procured from the WDNR several dozen copies of brochures included as copies in Exhibit VI. These items were given to the MAA. That organization distributed the information at the county-owned boat landing during their July 12, 2003 fishing tournament on the Machickanee Flowage.

As an additional item within the scope of the Exotic Species Control Plan, signs will be posted at recreational areas owned by OEC as those facilities are developed in other Articles of the Order Issuing New License.

FERC Project No. 1981 Article 407 – Exotic Species Plan 10/24/03 Page 3

On May 13, 2003, Jan Stranz of OEC participated in a one-day conference in Green Bay, Wisconsin concerning the control of various exotic plant species. FERC personnel conducted the conference with input from WDNR staff, a U.S. Army Corps of Engineers scientist, the WWA and other experts. As a result of the conference and upon advice from the WDNR, OEC has purchased a Felco brand orchard-style pruning tool that has the capability of supplying an approved chemical control agent to the cut stem of purple loosestrife plants. Such treatment inhibits the plant's ability to continue spreading when treatment is applied prior to seed production. This pruning tool will be made available to homeowners and others to borrow if the need arises.

If you have questions about this report, please contact Jan Stranz, OEC's Vice President of Member Services, at (920) 846-2816.

Sincerely,

Byron C. Nolde

Chief Executive Officer

Attachments

Eight (8) Copies to FERC

CC: Mr. Tom Meronek, Wisconsin Department of Natural Resources

Ms. Janet Smith, U.S. Fish & Wildlife Service

Ms. Judie Gowaski, President-Machickanee Advancement Association

Exhibit I

Exotic Species Control Plan

General Guidelines

Oconto Electric Cooperative (OEC), along with appropriate local groups and resource agencies, will continually work to control/eliminate exotic species, such as purple loosestrife, Eurasian milfoil and zebra mussels, in the project area. The project area is defined as those lands owned by OEC and the shoreline observable from the flowage. Although OEC will be responsible for coordinating efforts to control and eliminate exotics occurring on its own property, it is limited to supplying information to neighboring property owners.

When exotics are classified and identified by local or state authorities, OEC will proceed with a plan to monitor the identified species. The plan elements include: 1) method of monitoring, 2) frequency of monitoring, 3) documentation of transmission of monitoring data to the Wisconsin Department of Natural Resources (WDNR), U. S. Fish & Wildlife Service (USFWS), and the Machickanee Flowage Advancement Association (MFAA), 4) procedures for obtaining technical assistance and input from the WDNR, or other appropriate agencies, and 5) specific information on how OEC will cooperate with the agencies to control/eliminate the exotic species.

Along with the plan, OEC will include documentation of consultation, copies of comments and recommendations on the completed plan after it has been provided to the agencies, and descriptions of how the agencies' comments are accommodated by the plan. OEC will allow thirty (30) days for the agencies to comment and make recommendations before filing the plan with the Federal Energy Regulatory Commission (FERC). If OEC does not adopt a recommendation, the filing will include OEC's reasons based on project-specific information.

Oconto Electric Cooperative will post signs at recreation facilities on its property describing identified exotic species and informing the public on the control of the species. OEC will distribute fact sheets provided by the WDNR, or other appropriate agencies, at the project.

Purple Loosestrife (Lythrum salicaria) Plan

OEC shall, in consultation with the MFAA, the WDNR, and the USFWS, monitor purple loosestrife (Lythrum salicaria) in specified project areas. The project lands, reservoir area, and ¼ mile downstream from the project will be surveyed by OEC during peak flowering stage, being mid July/mid August of each year. OEC will estimate and map the amount of infestation of purple loosestrife.

If small colonies of purple loosestrife consisting of 1-5 plants are found on OEC-owned land, OEC will remove it and all of its roots, or cut and then spray it with an appropriate aquatic herbicide. Larger colonies will be removed after consultation with the resource agencies. If purple loosestrife is found on lands NOT owned by OEC, then OEC, in conjunction with the MFAA, will contact the property owner and encourage the owner to remove the plants.

Oconto Electric Cooperative will post signs at recreation facilities on its property describing purple loosestrife and informing the public on the control of this plant. OEC will distribute fact sheets provided by the WDNR, or other appropriate agencies, at the project.

After survey results are compiled and any remedial actions are taken, a report detailing such results and actions will be submitted by OEC to the MFAA, WDNR, and USFWS, with a copy to FERC by October 31 of each year.

Eurasian Milfoil

There is no plan to monitor or map Eurasian milfoil in the Machickanee Flowage because of its prolific presence throughout the flowage. The MFAA, in cooperation with the WDNR and other groups, has been attempting for years to eradicate this exotic species. OEC agrees that Eurasian milfoil is undesirable. If any agency or group devises a cost-effective plan to control/eradicate this species. OEC will cooperate with that plan.

Exotic Species Control Plan: Finalized July 30, 1999

oĘ

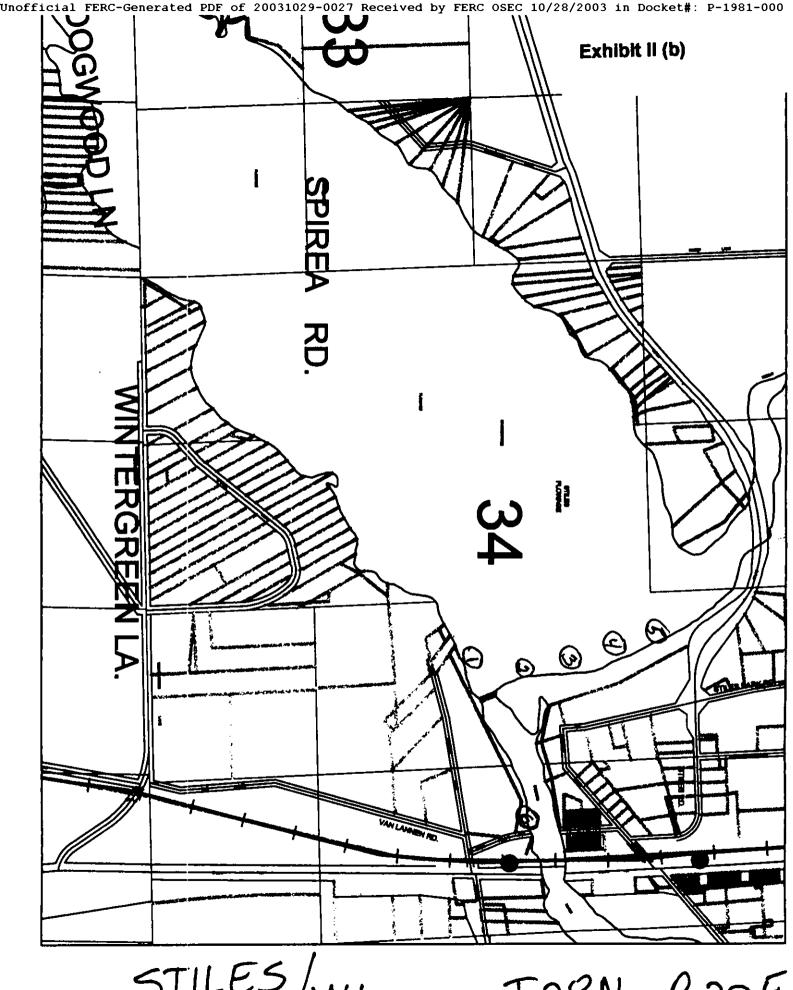
Unofficial FERC-Generated PDF

FERC OSEC 10/28/2003 in Docket#: P-1981-000

*hihit (a)
Ů
M

МА	sy dat	e: 1.	29-	-03	County	FOCUS	mto)	Nam	(s) of waterbody (ies): Machickane Flow		
John	nteer:		_		Addre	PS: 00	onto	Ele		Phone/e-mail: 20016 Fulls WI (920) 846-2816		
/oly	nteer:	STY	anz	2	Address: Same					5413/ Phone/e-mail: Same		
	nteer:									Phone/e-mail:		
only surveyed land anned									Oce	nto Electric Loop, near Still Hydroelectric Plant		
i	Number of Acreas plants = 1 foot			ge (1 acre ball field)	Dens PL I	ity of	Galerucella beetles		Hydroelectric Plant			
Site #	1-10	11-49	£95	Less than 1 acre	More than 1 acre	Sparse	Very dense	Leaf	Gal. beetles	NOTES		
17	_	X		X			X	X		If all of clear, It of they 44 brilgs. East annulad leaves, as beather.		
<u>/</u>	_X_			X						between So and of hydroplant + boot landing (Un		
2	- X -			X				·		along No. dike 44°51.49 N 88°03.26 W (1 plant)		
3	X		-	X						along No. dike 4451,55N 88°03,29W (10/aut)		
5	Ŷ			XX	 					along N. dika 44°51. 64N 88°03.32N (1 plant		
6	X			X	 					along No. dike 44°51.72 N 88°03.37 W (1 pkent)		
										at Iron Bridge Boat Landrag Gownstream) - (1 plant -1		
	·											
			-									
$\neg +$				·								
												
				:106 1	- 45 , 24	10 to	(A / A	0.0 (1	1/00	proved chemical (work Not in worlded in plastic bug for disposal.		

Mail this data sheet and your map to WWI, Purple Loosestrife Survey Data, 222 South Hamilton Street, Suite 1, Madison, Wisconsin 53703



STILES/WI

T.28N.-R.20.E

oĘ

FERC-Generated PDF

Unofficial

Purple Loosestrife Survey Data Sheet

-

Time spent surveying: \hr. 45min Page \(\) of \(\)

Survey date: 8/19/03	County Oconto	Name(s) of waterbody	(ies): Machickanee Flowage
Volunteer:Sharon Seidel	Lena. WII	10kanee Ln.	Phone/e-mail: () Azo) 848-3697
Volunteer: Judie ski	Address: 6104 Doc	jusped Chi	Phone/e-mail: (920) 836-5358
Volunteer:	Address:		Phone/e-mail:

	Site #		umber plants	_	Acreage (1 scre = 1 football field)		Density of PL plants		Galerucella beetles			
		1-10	11-49	÷95	Less than 1 acre	More than I acre	Sparse	Very dense	Leaf	Gal. beetles	NOTES	
$E \square$	17		X		X			X	X		W ails of river, Il of they 64 brilles. See marked theres, or beather.	
-		-X-			X		X				44°50.85N 088°04 86W (Ninehark	box
\vdash	3	\			<u> </u>		LX.				197 30.83 N 088 04 860 21486 H 3	_1_/
1	7				\ \ \ \ \ \ \ \ \ \ \ \ \ \ \ \ \ \ \ 			EYas	Bero	dt.	7431.24N 088 03.67W mest of Lock	2s/
\ <u>-</u>	~		₹		X		7	0	7- 1-	14 00	1 1 (4 (4 (4 (4 (4 (4 (4 (4 (4	
-	6		\$		Ŷ	•	Ŷ.		پ کدچیں	is hos	144051, 30N 08803, 50W (between 2 do	45
											Zingler west of and	
	7	X						•			1445/1690 088034/10/64 dack\0:	Tok
 -	8	y .			X		X				44051,58N 088 0369W (Stones pr	•
\vdash							-			<u> </u>		77
<u> </u>	i	i										
										-	· · · · · · · · · · · · · · · · · · ·	

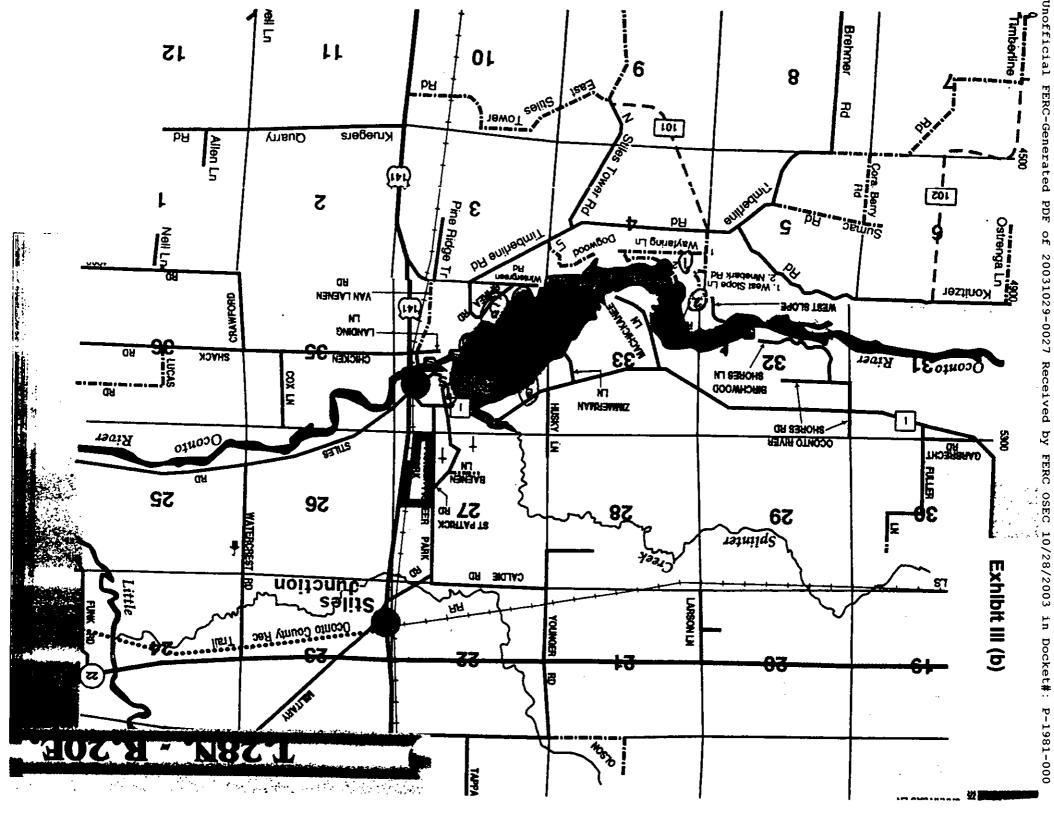


Exhibit IV (a)



Oconto Electric Cooperative

ouzer ty these we serve

August 25, 2003

Dear Machickanee Area Property Owner:

As you may know, Oconto Electric Cooperative recently received a new, 30-year operating license for the Stiles hydroelectric plant on the Machickanee Flowage. Various federal, state and local agencies have made recommendations as part of the licensing process to ensure that the environment around the hydro project is protected and enhanced for years to come.

One of the requirements of the license calls for annually monitoring the flowage area to track the occurrences of a non-native plant known as purple loosestrife. Purple loosestrife, though beautiful to view, is an exotic, invasive plant species. Left unchecked, it will gradually overrun all native vegetation and will cause deficiencies in the ecosystem. It especially likes moist soil so it commonly is found near waterways and in roadside ditches. Wisconsin state law actually bans the sale, distribution or cultivation of purple loosestrife.

The Machickanee Advancement Association recently conducted a survey of the Machickanee Flowage shoreline and reported some possible occurrences of this plant on or near your property. We ask that you review the enclosed brochure and pocket card describing purple loosestrife and the methods of controlling it. We encourage you to remove it. Control of purple loosestrife at this point when it is not yet prolific will sure help to minimize its ability to spread. If you would like assistance in removing it, please contact either the Machickanee Advancement Association or Oconto Electric Cooperative for more details. Our contact information is listed below.

Thank you for your help in this very important effort to enhance a healthy plant environment around the Machickanee Flowage by eliminating Purple Loosestrife.

Sincerely,

Jan Stranz

Member Services Director

Oconto Electric Cooperative

(920) 846-2816

Judie Gowaski

President

Machickanee Advancement Association

udie Gewarke

(920) 826-5358

Exhibit IV (b)



Oconto Electric Cooperative

August 25, 2003

Dear Machickanee Area Property Owner:

As you may know, Oconto Electric Cooperative recently received a new, 30-year operating license for the Stiles hydroelectric plant on the Machickanee Flowage. Various federal, state and local agencies have made recommendations as part of the licensing process to ensure that the environment around the hydro project is protected and enhanced for years to come.

One of the requirements of the license calls for annually monitoring the flowage area to track the occurrences of a non-native plant known as purple loosestrife. Purple loosestrife, though beautiful to view, is an exotic, invasive plant species. Left unchecked, it will gradually overrun all native vegetation and will cause deficiencies in the ecosystem. It especially likes moist soil so it commonly is found near waterways and in roadside ditches. Wisconsin state law actually bans the sale, distribution or cultivation of purple loosestrife.

The Machickanee Advancement Association recently conducted a survey of the Machickanee Flowage shoreline and reported some occurrences of the plant. We ask that you review the enclosed brochure and pocket card describing purple loosestrife and the methods of controlling it. If you find you have this plant species on your property, you are encouraged to remove it. Control of purple loosestrife at this point when it is not yet prolific will sure help to minimize its ability to spread. If you would like assistance in removing it, please contact either the Machickanee Advancement Association or Oconto Electric Cooperative for more details. Our contact information is listed below.

Thank you for your help in this very important effort to enhance a healthy plant environment around the Machickanee Flowage by eliminating Purple Loosestrife.

Sincerely,

Jan Stranz

Member Services Director Oconto Electric Cooperative

(920) 846-2816

Judie Gowaski

President

Machickanee Advancement Association

Qudie Sewashi

(920) 826-5358





Exhibit V



00000



Please


Before leaving the boat launch Plants and Animals the Spread of Invasive

- adnatic plants and Inspect and remove
- Drain water from live .elemine
- Dispose of unwanted bait well, bilge, and motor.
- in the trash.

Clean Boats, Clean Waters. Remember...

strached. with aquatic plants or zebra mussels boat or trailer in navigable waters Wisconsin law prohibits placing a

http://www.dor.diete.wi.us/ors/caer/ce/invasives/ For more information, visit:



Zebra Mussel

HOTAW alinessood olquuq

HOLVAI nofnusana unispan