## CONSOLIDATED WATER POWER COMPANY

General Offices P.O. Box 8050, Wisconsin Rapids, WI 54495-8050 A subsidiary of NewPage Corporation

December 21, 2009

Secretary (VIA ELECTRONIC FILING)
Federal Energy Regulatory Commission
888 1<sup>st</sup> Street, N.E.
Washington, D.C. 20426

Stevens Point Hydroelectric Project, FERC No. 2110 – Article 405, Exotic Species Biennial Monitoring Report – 2008/2009

Dear Secretary:

In accordance with the order approving the Exotic Species Control Plan, Consolidated Water Power Company (CWPCo) is filing the monitoring report for 2008/2009.

CWPCo conducted monitoring during the summers of 2008 and 2009 on the Project. Inspections were completed by vehicle and boat (where necessary). No observances of Eurasian milfoil or curly-leaf pondweed were noted. Purple Loosestrife was observed sporadically and smaller colonies were removed to the best extent possible. No new purple loosestrife colonies were located when referenced to the 2008/2009 monitoring report. Information about invasive species is provided along with the distribution of our recreational brochrures which are free to the public.

CWPCo operating and maintenance personnel informally monitor for the presence of zebra mussels during the course of their normal work duties. No zebra mussel observations were reported in 2008 or 2009.

Sincerely,

## CONSOLIDATED WATER POWER COMPANY

Thomas J. Witt

Thomas J. Witt Resources Manager

cc: File (Stevens Point, LG-90-30, Article 405)

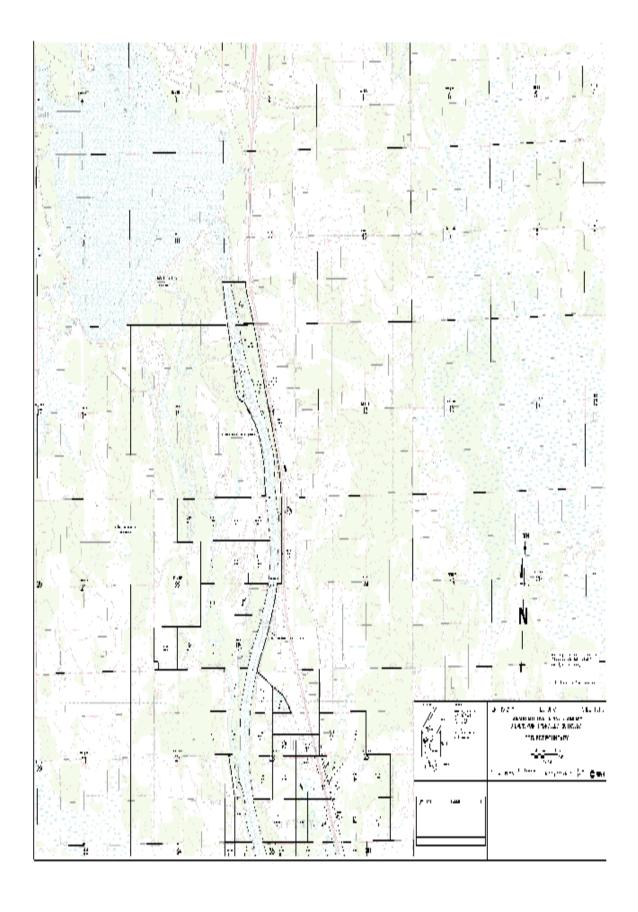
Ms. Peggy A. Harding, Regional Director, Chicago Regional Office, Federal Energy Regulatory Commission

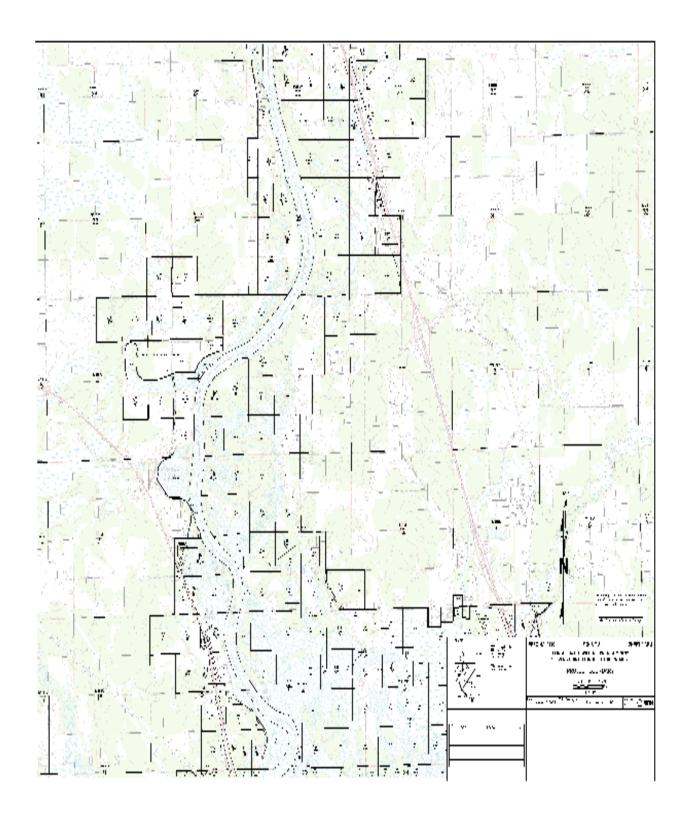
Mr. Scott Watson, Wisconsin Department of Natural Resources, Wausau, WI

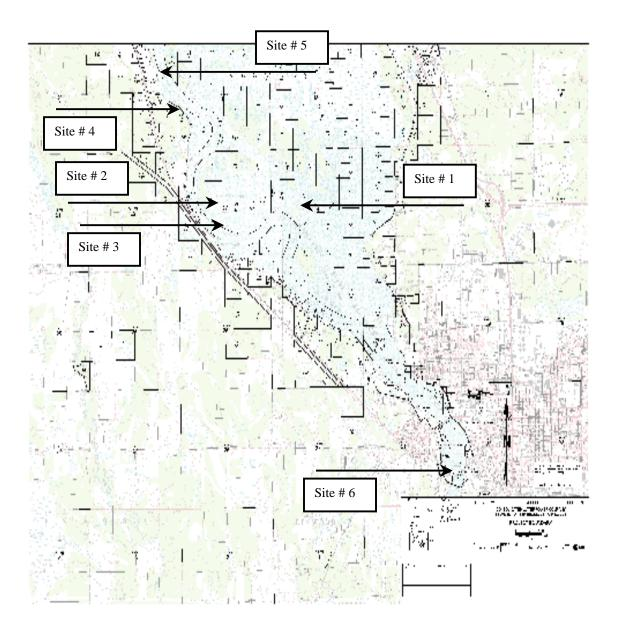
Ms. Louise Clemency or Mr. Nick Utrup, U.S. Fish & Wildlife Service, Green Bay, WI

## Stevens Point Hydroelectric Project – Purple Loosestrife Sites 2008 / 2009

Site No.	Description	Plt Density	<b>GPS Coordinates</b>	Action Taken
1	Small Island in center of main	5-10 plts	16T 0292025	2008 – Monitored
	reservoir		4936002	2009 – Monitored & Cut
2	Small Island NW of main	10-15 plts	16T 0290567	2008 – Monitored & Cut
	reservoir near main channel		4936201	2009 – Monitored
3	Sandbar S of Site #2	20-25 plts	16T 0290286	2008 – Monitored
			4935862	2009 – Monitored, evidence
				of beetles eating plants
4	W. Shoreline along main channel	1 plt	16T 0289941	2008 – No plants observed
			4937084	2009 – Monitored & Pulled
5	Small Island along W. Shoreline	5-10 plts	16T 0289596	2008 – Monitored
	and W of main channel		4937754	2009 – Monitored & Cut,
				Pulled 5 plants
6	Bedrock below spillway	30-50 plts		2008 – Monitored
				2009 – Monitored, Pulled
				10 plants, evidence of
				beetles eating plants







Document Content(s)	
StPt2009Report.DOC	1-5

20091221-5128 FERC PDF (Unofficial) 12/21/2009 1:49:21 PM