ORIGINA



North American Hydro Holdings, Inc. — Plant Operations: 116 State Street, P.O. Box 167, Neehkoro, WI 54960 USA Tel 920-293-4626 Fax 920-293-8067 Email nah@nahydro.com Web www.nahydro.com

Engineering & Menufacturing: 1323 B Evenast Avenue, Schofield, WI 54478 USA Tel 715-359-0209 Fax 715-359-1049 Email schofield@na/ydro.com Web www.nahydro.com

April 27, 2006

The Secretary Federal Energy Regulatory Commission 888 First Street, NE Washington, DC 20426

NEWLATO. 300 HAN ۱ لب ΰ ĻŲ

Re: Flambeau Upper, Project No. 2640, Flambeau Hydro LLC Article 412, Purple Loosestrife Inventory

Dear Secretary:

Please find enclosed an original and 8 copies of the Flambeau Upper, Project No. 2640 Purple Loosestrife Inventory for 2005. Copies of the inventory have been sent to the Wisconsin Department of Natural Resources (WIDNR) and the US Fish & Wildlife Service (USFWS).

If you have any questions regarding this submission, please contact Mr. Richard Loeffler at 920-293-4628 ext. 18.

Sincerely, NORTH AMERICAN HYDRO, INC.



Charles Alsberg / Executive Vice President

Cc: FERC – CRO Encl.: 1 original & 8 copies

05-09-30 RAL FLUP 2005 loosestrife survey to FERC.doc



North American Hydro Holdings, Inc. --- Plant Operations: 116 State Street, P.O. Box 167, Neehkoro, WI 54980 USA Tel 920-293-4626 Fax 920-263-6067 Email neh@nehydro.com Web www.nehydro.com

Engineering & Manufacturing: 1323 B Evenest Avenue, Scholleid, WI 54476 USA Tel 715-359-0208 Fax 715-359-1049 Email schofeld@nahydro.com Web www.nahydro.com

April 27, 2006

Mr. Jeffrey Scheirer Northern Region FERC Manager Wisconsin Department of Natural Resources 875 South 4th Avenue Park Falls, WI 54552

Ms. Louise Clemency Field Supervisor U.S. Fish and Wildlife Service 2661 Scott Tower Drive New Franken, WI 54229

Flambeau Upper Project, No. 2640, Flambeau Hydro, L.L.C. Re: Article 412, Purple Loosestrife Inventory

Dear Mr. Scheirer and Ms. Clemency:

Attached is a copy of our "Purple Loosestrife Inventory" for 2005. This annual report has been prepared to comply with Article 412 of the project's federal hydropower license and is being filed with the Federal Energy Regulatory Commission.

Please contact me at 920-293-4628 extension 18 if you wish discussion or have any questions.

> Sincerely, NORTH AMERICAN HYDRO, Inc.

Richard Loeffler

Attachment

File: 05-09-30 RAL FLUP 2005 Loosestrife Inv.doc

Flambeau Upper Project Purple Loosestrife Inventory September 2, 2005 FERC Project #2640 Article 412

Flambeau Hydro, L.L.C. 116 State St. Neshkoro, WJ 54960

Purple Loosestrife

On September 2, 2005, Flambeau Hydro, L.L.C. (FHLLC) performed an inventory of purple loosestrife plants at the Flambeau Upper Project in Price County, Wisconsin. The method of inventory as approved and modified by Federal Energy Regulatory Commission (FERC) Order of June 18, 2003 was defined as follows:

While Purple Loosestrife is blooming in mid July to early August, the inventory should be conducted using a boat to survey the impoundment above the dam within the Project Boundary and on foot or by boat below the dam within the Project Boundary. County wetland maps may be used to determine other areas where Purple Loosestrife could be found on lands owned by FHLLC within the Project Boundary. Lands owned by FHLLC within the Project Boundary will be surveyed on foot. A pair of binoculars should be used to search for the purple flowered spikes of the plant. When plants are located, the person(s) inventorying should get close enough to make a positive identification without disturbing the plants or the immediate area around the plants as this could cause them to spread. A GPS receiver will be used to establish a GPS coordinate for the location of the plants. If it is not possible to get close enough to establish an accurate location, an approximate location will be established with reference to an established GPS coordinate. The plants should be inventoried by marking and numbering the location on a Project map along with notes approximating size of plants, stand area, percent cover, stem density, plant density, and location with reference to established GPS coordinates. Photos and/or videotape will be taken of the largest occurrences.

Example:

#1 6' tall plants; 4' X 20'; 30% cover; 4 – 5 stems per plant; 4 plants; on shoreline N45° 56.183' W90° 26.748'; no photo

#2 5' - 7' tall plants; 10' X 10'; 25% cover; 4 - 5 stems per plant; 10 plants; in marsh ~50 feet bearing 25° from N45° 56.256' W90° 26.710'; photo No. 1

The area to be inventoried shall be the shoreline of the impoundment to elevation 1487.4 feet NGVD and lands owned by FHLLC within the Project File: 05-09-30 RAL FLUP 2005 Loosestifie Inv.doc

Boundary as indicated on the Project Maps 1 & 2, dated November 1991, included in Exhibit G of Flambeau Paper Corp. Application For A Subsequent License for the Upper Hydroelectric Project FERC Project #2640.

General Observations:

.

The Flambeau Upper Project Boundary was divided into three different areas; *the impoundment* (from just downstream of the last rapids before the impoundment to the dam), *the power canal/bypassed reach* (the power canal from the dam to the powerhouse, and the bypassed reach area from the dam to the single lane service bridge just upstream of the HWY 182 bridge), and *the tailrace* (from the single lane service bridge just upstream of the HWY 182 bridge to the HWY 182 bridge).

The tailrace was surveyed by boat and no purple loosestrife plants were observed.

The power canal/bypassed reach was surveyed on foot and no purple loosestrife plants were observed.

The impoundment was surveyed by boat. One suspected occurrence of purple loosestrife plants was observed in this area and is noted on the lake map and survey comments at the end of this report. In 2002, the landowner was sent an informational brochure published by the WDNR and was encouraged to contact the WDNR for identification and control procedures. During the 2003 inventory, specimens from these plants were taken to the Wisconsin Department of Natural Resource Service Center in Wautoma, Wisconsin for identification. Analysis revealed that the plants are winged loosestrife (Lythrum alatum) and not purple loosestrife (Lythrum salacaria). In 2004, the owner removed these plants. No purple loosestrife plants were observed in the impoundment.

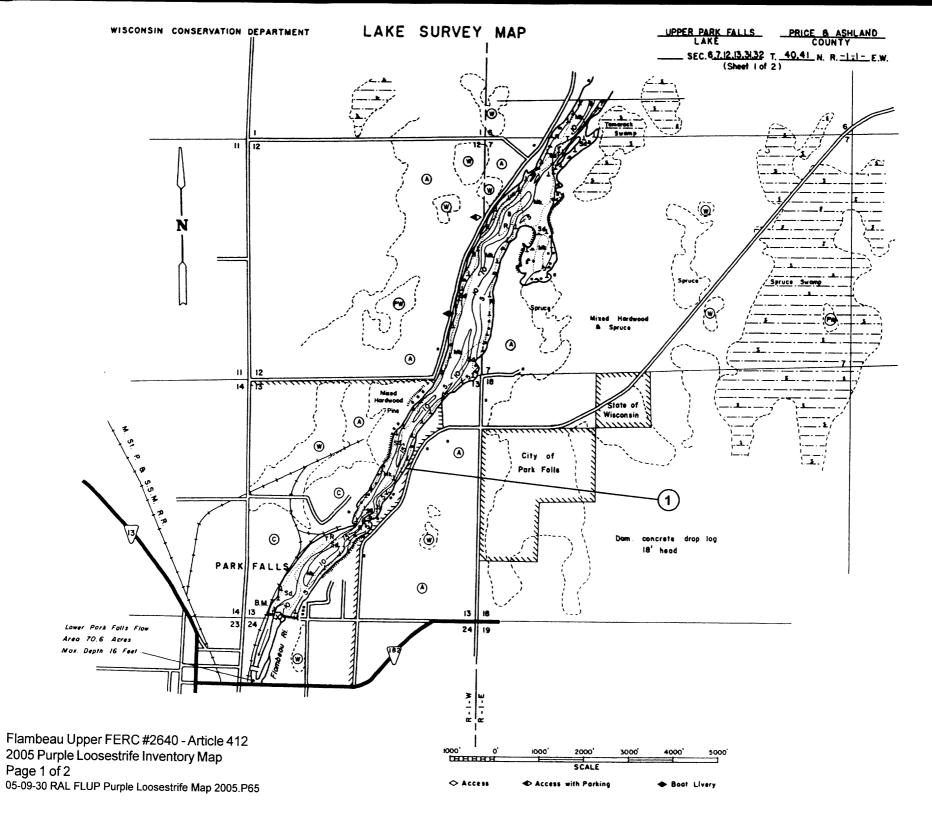
During the inventory, a digital camera was used to document new occurrences of purple loosestrife as noted in the survey comments at the end of this report.

Purple Loosestrife Survey

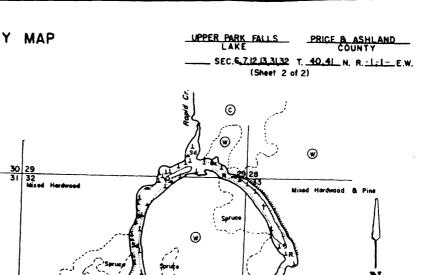
05-09-30 RAL FLUP	2005	Loosestrife inv.xts	
-------------------	------	---------------------	--

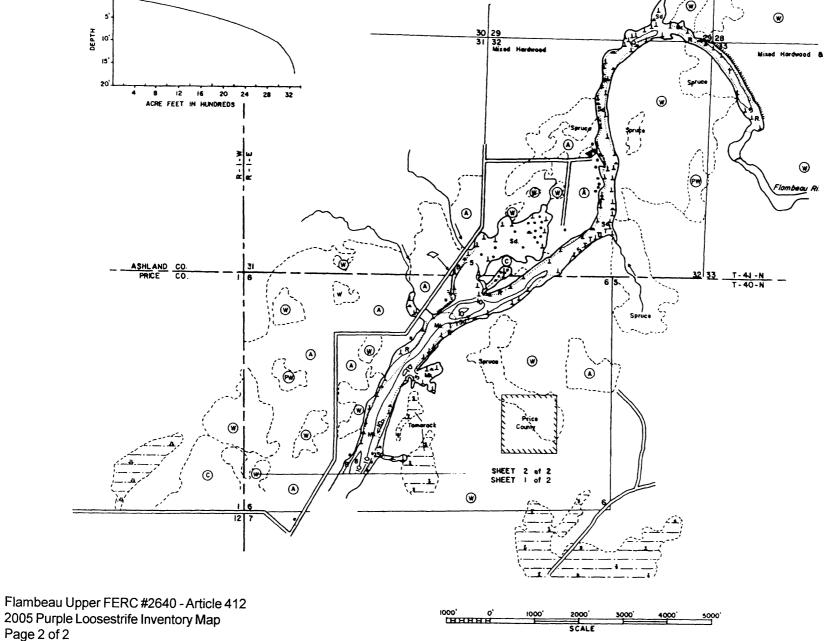
Project:	Flambeau Upper #2640	Datum:	WGS 84
Date:	9/2/2005	Page:	1 of 1
Crew:	RAL	_	·····

Sighting #	GPS point	Lattitude	Longitude	Plant Height	Stand Area	Comments
1	2	N45°56.807'	W090°26.043'	3' - 4'		Located ~3 yards bearing 90° (east) of GPS point on residence shore. Appears to be quite a number of plants, ~15 - 25, growing close together. Plants appear to have ~3 - 5 stems per plant. The landowner was sent an informational brochure published by the Wisconsin Department of Natural Resources (WDNR) and was encouraged to contact the WDNR for identification and control procedures. This occurence recorded on video tape in 2002. In 2003 samples were taken of this occurrence along with a recording on video tape. Analysis revealed that the plants are winged loosestrife (Lythrum alatum) and not purple loosestrife (Lythrum salacaria). In 2004, the land owner removed these plants. No new occurrences were found in 2005.
					<u> </u>	
·						
	├─── ┤					
	h					
	┝─────┤				 	
	<u> </u>				{	· · · · · · · · · · · · · · · · · · ·
	┟──── ─		·	··		
	┝━───┤					
	┟ ∤				┣────┤	
	<u>├</u> ─────┤	<u> </u>	·	<u> </u>	 	
	┟─────┤				<u></u>	······································
	├				╂─────┤	
	├──── }				 	
	rt				<u> </u>	
	ł				<u> </u>	
	[f				 	
				·	 	· · · · · · · · · · · · · · · · · · ·
						



്





05-09-30 RAL FLUP Purple Loosestrife Map 2005.P65

