

December 20, 2016

Wisconsin Public Service Corporation

700 North Adams Street P.O. Box 19001 Green Bay, WI 54307-9001 www.wisconsinpublicservice.com

FERC Project No. 1979 NATDAM No. WI00748

Ms. Kimberly D. Bose, Secretary Federal Energy Regulatory Commission 888 First Street, NE Washington, DC 20425

Dear Ms. Bose:

Alexander Hydroelectric Project 2016 Invasive Species Report

In accordance with the Order Issuing New License, which approved the Invasive Species Monitoring Plan for the Alexander Hydroelectric Project (FERC Project No. 1979), issued March 4, 2005, Wisconsin Public Service (WPS) is submitting the Purple Loosestrife, Eurasian Water Milfoil, and Zebra Mussel survey results. Additionally, in accordance with the Order Amending Purple Loosestrife Control Measures in Approved Monitoring Plan, issued July 9, 2009, WPS revised the original survey methods to include general plant vigor information in its purple loosestrife survey results.

Purple Loosestrife

A survey for Purple Loosestrife (PL) was completed on July 28, 2016. The survey identified a total of thirty-six (36) PL colonies. No colonies were cut or sprayed to avoid adverse impacts to existing or potential new populations of *Galerucella species* beetles. Each colony was issued a number and mapped. Plant vigor information was recorded for each colony. In 2016, a sum total of approximately 12,000 beetles were released in four different locations to supplement existing beetle populations. The 2016 PL figure and spreadsheet showing colony locations, beetle release locations, and plant vigor survey are included in Appendix A.

WPS created a spreadsheet to summarize the last eight (8) years of purple loosestrife survey and beetle release data, see Appendix B. A review of the data shows that the number of colonies has ranged between eight (8) and thirty-six (36) over the eight-year period and currently sits at thirty-six (36). The percentage of colonies with beetle feeding has ranged from 39 to 74 percent and currently sits at 50 percent.

WPS proposes to continue monitoring for PL and to continue releasing a minimum sum total of 6,000 beetles in at least two separate locations. This is planned as a biological control method to attempt to establish healthy beetle populations throughout the Alexander Hydroelectric Project (Project).

Eurasian Watermilfoil

As outlined in the approved invasive species monitoring plan for the Project, a routine aquatic macrophyte survey for Eurasian Watermilfoil (EWM) around the three boat landings was completed on

Ms. Kimberly D. Bose December 20, 2016 Page 2 of 2

July 2, 2016. No EWM was observed during the routine aquatic macrophyte survey. EWM was not observed at the Project during the 2016 survey or any of the previous surveys.

Zebra Mussels

Zebra Mussel (ZM) surveys are conducted annually, April through September. In 2016, ZM were not found during any of the monthly substrate inspections. A summary of the 2016 ZM surveys have been included in Appendix C.

Copies of the 2016 Invasive Species Report were submitted to the Wisconsin Department of Natural Resources (WDNR) and US Fish and Wildlife Service (FWS) on October 31, 2016. Copies of the ZM mussel survey results were provided to UW-Manitowoc on October 31, 2016. No comments regarding the reports were received from the resource agencies. Documentation of consultation with the resource agencies is located in Appendix D.

If you have any questions relative to this material, please contact Jes Roloff at (920) 433-5558 at your earliest convenience.

Sincerely,

Todd P. Jastremski

Asset Manager Hydro Operations

We Energies

800 Industrial Park Drive

Iron Mountain, MI 49801

JRR/rjv

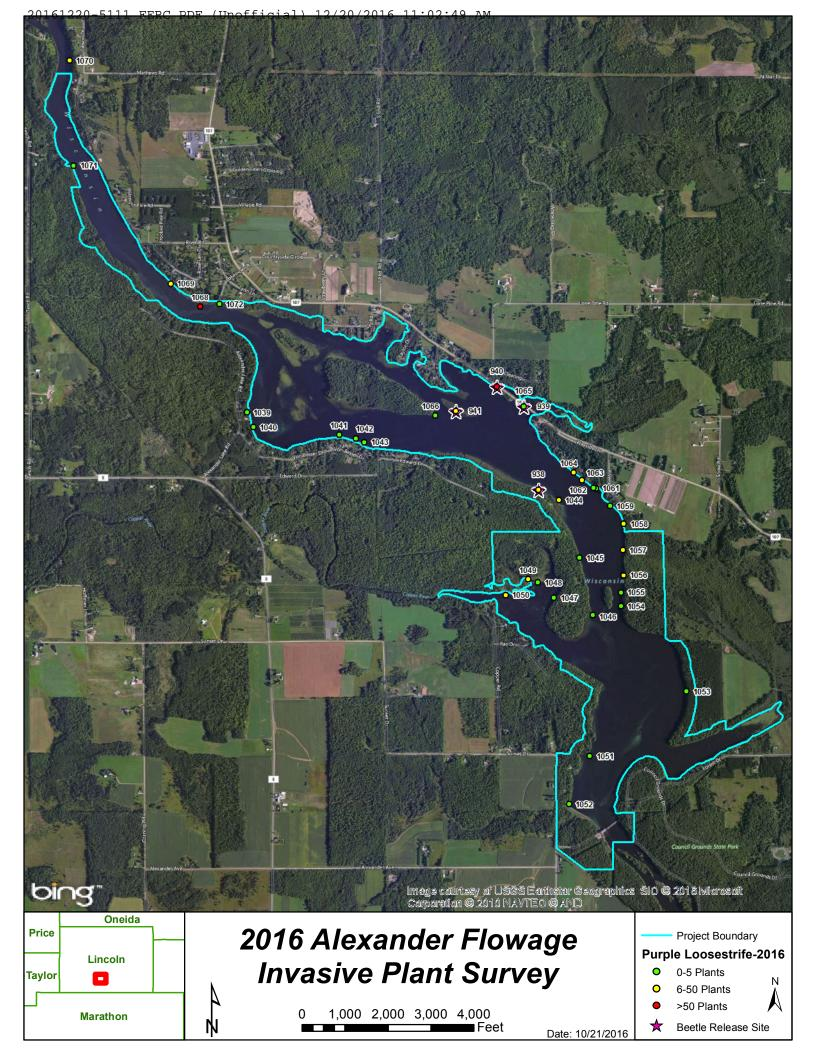
Enc. Appendix A, Appendix B, Appendix C, Appendix D

cc: Ms. Cheryl Laatsch, WDNR

Mr. Nicholas Utrup, USFWS

Mr. John Zygaj, FERC - CRO

APPENDIX A 2016 PURPLE LOOSESTRIFE FIGURES AND DATA (WPS LETTER TO FERC DECEMBER 20, 2016)



Purple Loosestrife Survey Form

Hydroelectric project: Alexander Hydroelectric Project

Inspection date: 7/5/2016 & 7/28/2016

			General Plant Vigo	or			
		Plant Height	Plant Flowering	Beetle Feeding	Total Plant Vigor		
	Colony Size	4 = >4ft	4 = 100% of plants	4 = <25% feeding	10-12 = good		
	S 0-5	3 = 2-4ft	3 = 51-99% of plants	3 = 26-50% feeding	7-9 = fair		
	M 6-50	2 = 1-2ft	2 = 26-50% of plants	2 = 51-75% feeding	4-6 = poor		
Colony ID #	L >50	1 = <1ft	1 = <25% of plants	1 = >76% feeding	0-3 = very poor	Notes	GPS Point
				Ü	, ,	110000	
020		2	4		-		020
938	M	2	1	4	7	2 pots released	938
939	M	3	2	4	9	2 pots released	939
940	L	3	3	4	10	4 pots released	940
941	М	2	3	4	9	4 pots released	941
341	141		3	-	<u> </u>	+ pots released	341
4020	6	2			4.4		4000
1039	S	3	4	4	11		1039
1040	S	3	3	4	10		1040
1041	S	3	3	4	10		1041
1042	S	3	3	4	10		1042
1042		<u> </u>	<u> </u>	7	10		1042
1042		2	2	4	40		1012
1043	S	3	3	4	10		1043
1044	M	3	3	3	9		1044
1045	S	3	3	4	10		1045
1046	S	3	4	4	11		1046
			•	·			
1047	c	3	2	4	9		1047
1047	S	3	Z	4	9		1047
1048	S	3	3	4	10		1048
1049	М	3	3	3	9		1049
1050	М	3	3	4	10		1050
			-	·			
1051	c	2	2	4	0		1051
1051	S	2	3	4	9		1051
1052	S	3	3	4	10		1052
1053	S	4	3	4	11		1053
1054	S	4	3	4	11		1054

		General Plant Vigor					
Colony ID #	Colony Size S 0-5 M 6-50 L >50	Plant Height 4 = >4ft 3 = 2-4ft 2 = 1-2ft 1 = <1ft	Plant Flowering 4 = 100% of plants 3 = 51-99% of plants 2 = 26-50% of plants 1 = <25% of plants	Beetle Feeding 4 = <25% feeding 3 = 26-50% feeding 2 = 51-75% feeding 1 = >76% feeding	Total Plant Vigor 10-12 = good 7-9 = fair 4-6 = poor	Natara	CDC Daint
Colony ID #	L >50	1 = <11(1 = <25% OF Plants	1 = >/6% reeding	0-3 = very poor	Notes	GPS Point
1061	S	2	3	4	9		1061
1062	S	3	3	4	10		1062
1063	M	3	2	3	8		1063
1064	M	3	3	4	10		1064
1065	S	3	3	4	10		1065
1066	S	2	3	4	9		1066
1068	L	3	3	3	9		1068
1069	М	3	3	4	10		1069
1070	М	3	3	2	8		1070
1071	S	3	3	4	10		1071
1072	S	2	1	1	4		1072

APPENDIX B PURPLE LOOSESTRIFF EIGHT YEAR SUMMARY TABLE (WPS LETTER TO FERC DECEMBER 20, 2016)

Alexander Hydroelectric Project 2009 - 2016 Summary

		Number of Small	Number of Medium	Number of Large	Number of Colonies	Percentage of Total	
	Total Number	Colonies (0-5	Colonies (6 - 50	Colonies (51+	With Beetle	Colonies With Beetle	Beetles
Year	of Colonies	Plants)	Plants)	plants)	Feeding	Feeding	Released
2009	20	13	5	2	11	55%	10,000
2010	21	14	5	2	10	48%	2,000
2011	20	13	6	1	14	70%	3,000
2012	38	27	7	4	15	39%	2,000
2013	19	11	6	2	14	74%	3,000
2014	53	49	4	0	28	53%	3,000
2015	31	25	6	0	15	48%	7,000
2016	36	21	13	2	15	42%	12,000

8 Year						
Average	29.75	21.63	6.50	1.63	15.25	53.63%

APPENDIX C 2016 ZEBRA MUSSEL SURVEY SUMMARY (WPS LETTER TO FERC DECEMBER 20, 2016)

20161220-5111 FERC PDF (Unofficial) 12/20/2016 11:02:49 AM

ZEBRA MUSSEL INSPECTION RESULTS WESTERN HYDROELECTRIC PROJECTS

HYDRO NAME

	Grandfather Falls Wausau		Merrill Alexander		Tomahawk Jersey	☐ Otter Rapids ☐ Hat Rapids
DA	SPECTION TYPE: TE: <u>3-27-\</u> L MMENTS/RESULT	<u>. </u>	OTHLY INSPECTI	ON	☐ INSPECTION D	URING DRAWDOWN
INS	PECTION TYPE: TE: <u>4-12-(6</u> MMENTS/RESULT	MOM 🗷	THLY INSPECTION	ON	☐ INSPECTION D	URING DRAWDOWN
DA	FPECTION TYPE: TE: _ (Q - ^C l - (<i>Q</i>) MMENTS/RESULT		THLY INSPECTION	ON	☐ INSPECTION D	URING DRAWDOWN
DA	TPECTION TYPE: TE: 7-7-16 MMENTS/RESULT)	THLY INSPECTI	ON	☐ INSPECTION D	URING DRAWDOWN
DA	SPECTION TYPE: TE: 8-4-16 MMENTS/RESULT		NTHLY INSPECTION	ON	☐ INSPECTION D	URING DRAWDOWN
DA	SPECTION TYPE: TE: 9 - 9 - 1 6 MMENTS/RESULT	2	NTHLY INSPECTI	ON	☐ INSPECTION D	URING DRAWDOWN

APPENDIX D DOCUMENTATION OF CONSULTATION (WPS LETTER TO FERC DECEMBER 20, 2016)



Wisconsin Public Service Corporation

700 North Adams Street P.O. Box 19001 Green Bay, WI 54307-9001

www.wisconsinpublicservice.com

October 31, 2016

Ms. Cheryl Laatsch WDNR – FERC Coordinator 101 S. Webster Street GEF 2-7th Floor Madison, WI 53707

Dear Ms. Laatsch:

FERC Project No. 1979

<u>Alexander Hydroelectric Project – 2016 Invasive Species Report</u>

As per the Order Approving the Invasive Species Monitoring Plan for the Alexander Hydroelectric Project (P-1979), issued March 4, 2005, Wisconsin Public Service Corporation (WPS) is submitting the purple loosestrife, Eurasian water milfoil, and zebra mussel survey results. Additionally, as per the Order amending Purple Loosestrife Control Measures issued July 9, 2009, WPS revised the original survey methods to include general plant vigor information in its purple loosestrife survey results.

Purple Loosestrife

A survey for purple loosestrife (PL) was completed on July 28, 2016. The survey identified a total of thirty-six (36) PL colonies. No colonies were cut or sprayed to avoid adverse impacts to existing or potential new populations of *Galerucella species* beetles. Each colony was issued a number and mapped. Plant vigor information was recorded for each colony. In 2016, approximately 12,000 beetles were released in four different locations to supplement existing beetle populations. The 2016 PL figure and spreadsheet showing colony locations, beetle release locations, and plant vigor survey are included in Appendix A.

WPS created a spreadsheet to summarize the last eight (8) years of purple loosestrife survey and beetle release data, see Appendix B. A review of the data shows that the number of colonies has ranged between eight (8) and thirty-six (36) over the eight-year period and currently sits at thirty-six (36). The percentage of colonies with beetle feeding has ranged from 39% to 74% and currently sits at 50%.

WPS proposes to continue monitoring for PL and releasing a minimum of 6,000 beetles in at least two separate locations as a biological control method in an attempt to establish healthy beetle populations throughout the Project.

Eurasian Watermilfoil

As outlined in the approved invasive species monitoring plan for the Alexander Hydroelectric project, a routine aquatic macrophyte survey for Eurasian watermilfoil (EWM) around the three boat landings was completed on July 2, 2016. No EWM was observed during the routine aquatic macrophyte survey. EWM has not been observed at the Alexander Hydroelectric Project during this or any of the previous surveys.

Zebra Mussels

Zebra Mussel (ZM) surveys are conducted monthly between April through September on an annual basis. In 2016, ZM were not found during any of the monthly substrate inspections. A summary of the 2016 ZM surveys have been included in Appendix C.


Please provide any comments you may have regarding this report within 30 days. Should you have any questions or require additional information, please do not hesitate to contact me at 920-433-5558 or JRRoloff@integrysgroup.com.

Sincerely,

Jessica Roloff Environmental Consultant

Enc: Appendix A - C

APPENDIX A



Purple Loosestrife Survey Form

Hydroelectric project: Alexander Hydroelectric Project

Inspection date: 7/5/2016 & 7/28/2016

			General Plant Vigo	or			
		Plant Height	Plant Flowering	Beetle Feeding	Total Plant Vigor		
	Colony Size	4 = >4ft	4 = 100% of plants	4 = <25% feeding	10-12 = good		
	S 0-5	3 = 2-4ft	3 = 51-99% of plants	3 = 26-50% feeding	7-9 = fair		
	M 6-50	2 = 1-2ft	2 = 26-50% of plants	2 = 51-75% feeding	4-6 = poor		
Colony ID #	L >50	1 = <1ft	1 = <25% of plants	1 = >76% feeding	0-3 = very poor	Notes	GPS Point
				Ü	, ,	110000	
020		2	4		-		020
938	M	2	1	4	7	2 pots released	938
939	M	3	2	4	9	2 pots released	939
940	L	3	3	4	10	4 pots released	940
941	М	2	3	4	9	4 pots released	941
341	141		3	-	<u> </u>	+ pots released	341
4020	6	2			4.4		4000
1039	S	3	4	4	11		1039
1040	S	3	3	4	10		1040
1041	S	3	3	4	10		1041
1042	S	3	3	4	10		1042
1042		<u> </u>	<u> </u>	7	10		1042
1042		2	2	4	40		1012
1043	S	3	3	4	10		1043
1044	M	3	3	3	9		1044
1045	S	3	3	4	10		1045
1046	S	3	4	4	11		1046
			•	·			
1047	c	3	2	4	9		1047
1047	S	3	Z	4	9		1047
1048	S	3	3	4	10		1048
1049	М	3	3	3	9		1049
1050	М	3	3	4	10		1050
			-	·			
1051	c	2	2	4	0		1051
1051	S	2	3	4	9		1051
1052	S	3	3	4	10		1052
1053	S	4	3	4	11		1053
1054	S	4	3	4	11		1054

		General Plant Vigor					
Colony ID #	Colony Size S 0-5 M 6-50 L >50	Plant Height 4 = >4ft 3 = 2-4ft 2 = 1-2ft 1 = <1ft	Plant Flowering 4 = 100% of plants 3 = 51-99% of plants 2 = 26-50% of plants 1 = <25% of plants	Beetle Feeding 4 = <25% feeding 3 = 26-50% feeding 2 = 51-75% feeding 1 = >76% feeding	Total Plant Vigor 10-12 = good 7-9 = fair 4-6 = poor	Natara	CDC Daint
Colony ID #	L >50	1 = <11(1 = <25% OF Plants	1 = >/6% reeding	0-3 = very poor	Notes	GPS Point
1061	S	2	3	4	9		1061
1062	S	3	3	4	10		1062
1063	M	3	2	3	8		1063
1064	M	3	3	4	10		1064
1065	S	3	3	4	10		1065
1066	S	2	3	4	9		1066
1068	L	3	3	3	9		1068
1069	М	3	3	4	10		1069
1070	М	3	3	2	8		1070
1071	S	3	3	4	10		1071
1072	S	2	1	1	4		1072

APPENDIX B

<u>Alexander Hydroelectric Project 2009 - 2016 Summary</u>

	Mexander Hydroelectric Hoject 2003 - 2010 Summary									
		Number of Small	Number of Medium	Number of Large	Number of Colonies	Percentage of Total				
	Total Number	Colonies (0-5	Colonies (6 - 50	Colonies (51+	With Beetle	Colonies With Beetle	Beetles			
Year	of Colonies	Plants)	Plants)	plants)	Feeding	Feeding	Released			
2009	20	13	5	2	11	55%	10,000			
2010	21	14	5	2	10	48%	2,000			
2011	20	13	6	1	14	70%	3,000			
2012	38	27	7	4	15	39%	2,000			
2013	19	11	6	2	14	74%	3,000			
2014	53	49	4	0	28	53%	3,000			
2015	31	25	6	0	15	48%	7,000			
2016	36	21	13	2	15	42%	12,000			

8 Year						
Average	29.75	21.63	6.50	1.63	15.25	53.63%

APPENDIX C

20161220-5111 FERC PDF (Unofficial) 12/20/2016 11:02:49 AM

ZEBRA MUSSEL INSPECTION RESULTS WESTERN HYDROELECTRIC PROJECTS

HYDRO NAME

	Grandfather Falls Wausau		Merrill Alexander		Tomahawk Jersey	☐ Otter Rapids ☐ Hat Rapids
DA	SPECTION TYPE: TE: <u>3-27-\</u> L MMENTS/RESULT	<u>. </u>	OTHLY INSPECTI	ON	☐ INSPECTION D	URING DRAWDOWN
INS	PECTION TYPE: TE: <u>4-12-(6</u> MMENTS/RESULT	MOM 🗷	THLY INSPECTION	ON	☐ INSPECTION D	URING DRAWDOWN
DA	FPECTION TYPE: TE: _ (Q - ^C l - (<i>Q</i>) MMENTS/RESULT		THLY INSPECTION	ON	☐ INSPECTION D	URING DRAWDOWN
DA	TPECTION TYPE: TE: 7-7-16 MMENTS/RESULT)	THLY INSPECTI	ON	☐ INSPECTION D	URING DRAWDOWN
DA	SPECTION TYPE: TE: 8-4-16 MMENTS/RESULT		NTHLY INSPECTION	ON	☐ INSPECTION D	URING DRAWDOWN
DA	SPECTION TYPE: TE: 9 - 9 - 1 6 MMENTS/RESULT	2	NTHLY INSPECTI	ON	☐ INSPECTION D	URING DRAWDOWN

20161220-5111 FERC PDF (Unofficial) 12/20/2016 11:02:49 AM
NO COMMENTS RECEIVED FROM THE WISCONSIN DEPARTMENT OF NATURAL RESOURCES
NO COMMENTS RECEIVED FROM THE WISCONSIN DEPARTMENT OF NATURAL RESOURCES



Wisconsin Public Service Corporation

700 North Adams Street P.O. Box 19001 Green Bay, WI 54307-9001

www.wisconsinpublicservice.com

October 31, 2016

Mr. Nick Utrup USFWS Ecological Services Field Office 4101 American Boulevard, East Bloomington, MN 55425

Dear Mr. Utrup:

FERC Project No. 1979

<u>Alexander Hydroelectric Project – 2016 Invasive Species Report</u>

As per the Order Approving the Invasive Species Monitoring Plan for the Alexander Hydroelectric Project (P-1979), issued March 4, 2005, Wisconsin Public Service Corporation (WPS) is submitting the purple loosestrife, Eurasian water milfoil, and zebra mussel survey results. Additionally, as per the Order amending Purple Loosestrife Control Measures issued July 9, 2009, WPS revised the original survey methods to include general plant vigor information in its purple loosestrife survey results.

Purple Loosestrife

A survey for purple loosestrife (PL) was completed on July 28, 2016. The survey identified a total of thirty-six (36) PL colonies. No colonies were cut or sprayed to avoid adverse impacts to existing or potential new populations of *Galerucella species* beetles. Each colony was issued a number and mapped. Plant vigor information was recorded for each colony. In 2016, approximately 12,000 beetles were released in four different locations to supplement existing beetle populations. The 2016 PL figure and spreadsheet showing colony locations, beetle release locations, and plant vigor survey are included in Appendix A.

WPS created a spreadsheet to summarize the last eight (8) years of purple loosestrife survey and beetle release data, see Appendix B. A review of the data shows that the number of colonies has ranged between eight (8) and thirty-six (36) over the eight-year period and currently sits at thirty-six (36). The percentage of colonies with beetle feeding has ranged from 39% to 74% and currently sits at 50%.

WPS proposes to continue monitoring for PL and releasing a minimum of 6,000 beetles in at least two separate locations as a biological control method in an attempt to establish healthy beetle populations throughout the Project.

Eurasian Watermilfoil

As outlined in the approved invasive species monitoring plan for the Alexander Hydroelectric project, a routine aquatic macrophyte survey for Eurasian watermilfoil (EWM) around the three boat landings was completed on July 2, 2016. No EWM was observed during the routine aquatic macrophyte survey. EWM has not been observed at the Alexander Hydroelectric Project during this or any of the previous surveys.

Zebra Mussels

Zebra Mussel (ZM) surveys are conducted monthly between April through September on an annual basis. In 2016, ZM were not found during any of the monthly substrate inspections. A summary of the 2016 ZM surveys have been included in Appendix C.


Please provide any comments you may have regarding this report within 30 days. Should you have any questions or require additional information, please do not hesitate to contact me at 920-433-5558 or JRRoloff@integrysgroup.com.

Sincerely,

Jessica Roloff Environmental Consultant

Enc: Appendix A - C

APPENDIX A



Purple Loosestrife Survey Form

Hydroelectric project: Alexander Hydroelectric Project

Inspection date: 7/5/2016 & 7/28/2016

			General Plant Vigo	or			
		Plant Height	Plant Flowering	Beetle Feeding	Total Plant Vigor		
	Colony Size	4 = >4ft	4 = 100% of plants	4 = <25% feeding	10-12 = good		
	S 0-5	3 = 2-4ft	3 = 51-99% of plants	3 = 26-50% feeding	7-9 = fair		
	M 6-50	2 = 1-2ft	2 = 26-50% of plants	2 = 51-75% feeding	4-6 = poor		
Colony ID #	L >50	1 = <1ft	1 = <25% of plants	1 = >76% feeding	0-3 = very poor	Notes	GPS Point
				Ü	, ,	110000	
020		2	4		-		020
938	M	2	1	4	7	2 pots released	938
939	M	3	2	4	9	2 pots released	939
940	L	3	3	4	10	4 pots released	940
941	М	2	3	4	9	4 pots released	941
341	141		3	-	<u> </u>	+ pots released	341
4020	6	2			4.4		4000
1039	S	3	4	4	11		1039
1040	S	3	3	4	10		1040
1041	S	3	3	4	10		1041
1042	S	3	3	4	10		1042
1042		<u> </u>	<u> </u>	7	10		1042
1042		2	2	4	40		1012
1043	S	3	3	4	10		1043
1044	M	3	3	3	9		1044
1045	S	3	3	4	10		1045
1046	S	3	4	4	11		1046
			•	·			
1047	c	3	2	4	9		1047
1047	S	3		4	9		1047
1048	S	3	3	4	10		1048
1049	М	3	3	3	9		1049
1050	М	3	3	4	10		1050
			-	·			
1051	c	2	2	4	0		1051
1051	S	2	3	4	9		1051
1052	S	3	3	4	10		1052
1053	S	4	3	4	11		1053
1054	S	4	3	4	11		1054

		General Plant Vigor					
Colony ID #	Colony Size S 0-5 M 6-50 L >50	Plant Height 4 = >4ft 3 = 2-4ft 2 = 1-2ft 1 = <1ft	Plant Flowering 4 = 100% of plants 3 = 51-99% of plants 2 = 26-50% of plants 1 = <25% of plants	Beetle Feeding 4 = <25% feeding 3 = 26-50% feeding 2 = 51-75% feeding 1 = >76% feeding	Total Plant Vigor 10-12 = good 7-9 = fair 4-6 = poor	Natara	CDC Daint
Colony ID #	L >50	1 = <11(1 = <25% OF Plants	1 = >/6% reeding	0-3 = very poor	Notes	GPS Point
1061	S	2	3	4	9		1061
1062	S	3	3	4	10		1062
1063	M	3	2	3	8		1063
1064	M	3	3	4	10		1064
1065	S	3	3	4	10	10	
1066	S	2	3	4	9	9	
1068	L	3	3	3	9		1068
1069	М	3	3	4	10		1069
1070	М	3	3	2	8		1070
1071	S	3	3	4	10		1071
1072	S	2	1	1	4		1072

APPENDIX B

<u>Alexander Hydroelectric Project 2009 - 2016 Summary</u>

			riickanaci riyarocico				
		Number of Small	Number of Medium	Number of Large	Number of Colonies	Percentage of Total	
	Total Number	Colonies (0-5	Colonies (6 - 50	Colonies (51+	With Beetle	Colonies With Beetle	Beetles
Year	of Colonies	Plants)	Plants)	plants)	Feeding	Feeding	Released
2009	20	13	5	2	11	55%	10,000
2010	21	14	5	2	10	48%	2,000
2011	20	13	6	1	14	70%	3,000
2012	38	27	7	4	15	39%	2,000
2013	19	11	6	2	14	74%	3,000
2014	53	49	4	0	28	53%	3,000
2015	31	25	6	0	15	48%	7,000
2016	36	21	13	2	15	42%	12,000

8 Year						
Average	29.75	21.63	6.50	1.63	15.25	53.63%

APPENDIX C

20161220-5111 FERC PDF (Unofficial) 12/20/2016 11:02:49 AM

ZEBRA MUSSEL INSPECTION RESULTS WESTERN HYDROELECTRIC PROJECTS

HYDRO NAME

	Grandfather Falls Wausau		Merrill Alexander		Tomahawk Jersey	☐ Otter Rapids ☐ Hat Rapids
DA	SPECTION TYPE: TE: <u>3-27-\</u> L MMENTS/RESULT	<u>. </u>	OTHLY INSPECTI	ON	☐ INSPECTION D	URING DRAWDOWN
INS	PECTION TYPE: TE: <u>4-12-(6</u> MMENTS/RESULT	MOM 🗷	THLY INSPECTION	ON	☐ INSPECTION D	URING DRAWDOWN
DA	FPECTION TYPE: TE: _ (Q - ^C l - (<i>Q</i>) MMENTS/RESULT		THLY INSPECTION	ON	☐ INSPECTION D	URING DRAWDOWN
DA	TPECTION TYPE: TE: 7-7-16 MMENTS/RESULT)	THLY INSPECTI	ON	☐ INSPECTION D	URING DRAWDOWN
DA	SPECTION TYPE: TE: 8-4-16 MMENTS/RESULT		NTHLY INSPECTION	ON	☐ INSPECTION D	URING DRAWDOWN
DA	SPECTION TYPE: TE: 9 - 9 - 1 6 MMENTS/RESULT	2	NTHLY INSPECTI	ON	☐ INSPECTION D	URING DRAWDOWN

20161220-5111	FEBC DDE	(IInofficial)	12/20/2016	11:02:49 AM

NO COMMENTS RECEIVED FROM THE US FISH AND WILDLIFE SERVICE



October 31, 2016

Wisconsin Public Service Corporation

700 North Adams Street P.O. Box 19001 Green Bay, WI 54307-9001

www.wisconsinpublicservice.com

FERC Project No. 1979

Phil Moy UW Manitowoc 705 Viebann Street Manitowoc, WI 54420

Mr. Moy:

Alexander Hydroelectric Project – 2016 Zebra Mussel Survey Report

As per the Order Approving the Invasive Species Monitoring Plan for the Alexander Hydroelectric Project (P-1979), issued March 4, 2005, Wisconsin Public Service Corporation (WPS) is submitting the zebra mussel survey results.

Monthly inspections of substrate samplers for the presence of zebra mussels were conducted during the months of April and June through September. Zebra mussels were not found during any of the monthly inspections. A summary of the results has been included in Appendix A.

Please provide any comments you may have regarding this report within 30 days. Should you have any questions or require additional information, please do not hesitate to contact me at 920-433-5558 or JRRoloff@integrysgroup.com.

Sincerely,

Jessica Roloff

Environmental Consultant

Jessica R. Roloff

Enc: Appendix A

APPENDIX A

20161220-5111 FERC PDF (Unofficial) 12/20/2016 11:02:49 AM

ZEBRA MUSSEL INSPECTION RESULTS WESTERN HYDROELECTRIC PROJECTS

HYDRO NAME

	Grandfather Falls Wausau		Merrill Alexander		Tomahawk Jersey	☐ Otter Rapids ☐ Hat Rapids
DA	SPECTION TYPE: TE: <u>3-27-\</u> L MMENTS/RESULT	<u>. </u>	OTHLY INSPECTI	ON	☐ INSPECTION D	URING DRAWDOWN
INS	PECTION TYPE: TE: <u>4-12-(6</u> MMENTS/RESULT	MOM 🗷	THLY INSPECTION	ON	☐ INSPECTION D	URING DRAWDOWN
DA	FPECTION TYPE: TE: _ (Q - ^C l - (<i>Q</i>) MMENTS/RESULT		THLY INSPECTION	ON	☐ INSPECTION D	URING DRAWDOWN
DA	TPECTION TYPE: TE: 7-7-16 MMENTS/RESULT)	THLY INSPECTI	ON	☐ INSPECTION D	URING DRAWDOWN
DA	SPECTION TYPE: TE: 8-4-16 MMENTS/RESULT		NTHLY INSPECTION	ON	☐ INSPECTION D	URING DRAWDOWN
DA	SPECTION TYPE: TE: 9 - 9 - 1 6 MMENTS/RESULT	2	NTHLY INSPECTI	ON	☐ INSPECTION D	URING DRAWDOWN

20161220-5111 FERC PDF (Unofficial) 12/20/2016 11:02:49 AM

NO COMMENTS RECEIVED FROM UW-MANITOWOC

20161220-5111 FERC PDF (Unofficial) 12/20/2016 11:02:49 AM
Document Content(s)
20161220 ALX Env out.PDF1-2
20161220 ALX Env out appendix a.PDF
20161220 ALX Env out appendix b.PDF
20161220 ALX Env out appendix c.PDF9-10
20161220 ALX Env out appendix d.PDF