# CARPC & WDNR Water Quality Planning Dane County

Meet & Greet 2018 May 30<sup>th</sup> 2018







# Welcome

Management

& Staff

# Agenda

• 9:00 to 9:15 Open – greetings

9:15 to 9:45 Introductions

• 9:45 to 10:00 CARPC/DNR

- History of cooperative partnership
- Historic and recent accomplishments


10:00 to 10:30 CARPC Initiatives

10:30 to 11:00 State planning Initiatives

11:00 to 11:30Priorities for FY19 WQ Planning Contract

Invitation to ideas - round robin

• 11: 30 – Adjourn



# Round Robin Introductions & Role in Programs

## CARPC



Stephen Steinhoff
Deputy & Division Director
Community and Regional
Development Planning



Mike Rupiper Division Director Environmental Resource Planning



Tony Vandermuss
Environmental Engineer



Sarah Fuller Environmental Planner



Danica Derks GIS Specialist



Yoon Bin Bae Water Quality Intern

## **DNR Central Office**



Sharon Gayan, Director WQ Bureau



Tim Asplund Monitoring Section Chief



Andrew Simek
DNR Attorney



Jason Knutson Wastewater Section Chief



Ryan Raab Business Services/IT Section Chief



Ruth Person
Grant Coordinator



Andrew Dutcher Facility Plan Engineer



Lisa Helmuth
WQM Plan Coordinator

## **DNR Field Management & Staff**



Mark Aquino Secretary's Director



J.D. Smith Field Integration Leader



Greg Searle, Field Operations Supervisor Water Resources



Tim Ryan
Wastewater Supervisor



Mike Sorge Water Resources Supervisor



James Amrhein WQ Biologist



Eric Rortvedt Stormwater



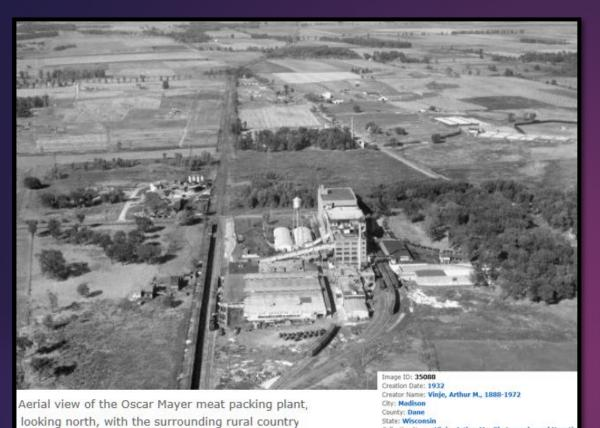
Wendy Peich Wetlands



Amy Garbe Wastewater



Mark Riedel
TMDL Coordinator



1932 Oscar Meyer, N. Madison



2015 Oscar Meyer, N. Madison

State: Wisconsin

# Historic and recent accomplishments

- Dane County Regional Planning one of three designated agencies.
  - 1975 USEPA legal designation of planning area and agency.
  - Partner with DNR on program development and implementation.
  - Initial work –WWTP primary treatment coverage.
  - SSA Plan creation and management.
- Resource reports & SSA planning.
- Science-based principles of WQ protection and management constant over time, throughout agency change.
- WGNHS & USGS Hydrologic Groundwater Model.
- Watershed-wide studies Token Creek, Verona.
- Application of fish assemblage impact models from Science Services to planning.

## Fitchburg Legal Action

- Northeast Neighborhood
- Stormwater Monitoring
- Waubesa Wetland Workgroup
- Groundwater Quantity and Quality Awareness


## Statutory changes (2015)

- Process changes
- 90-day review period (max)
- Guidance development
- CARPC & DNR process updates

# **Dane County Plan Elements**

## Resource inventories in Dane County







## **Dane County Water Quality Management Plan (2004)**

**Environmental Corridors (1996)** 

Appendix A: Socio-Economic Profile (1979, 2010)

Appendix B: Surface Water Quality Conditions (2012)

Appendix C: Point Source Inventory and Analysis (2017)

Appendix D: Urban Nonpoint Source Analysis (2011)

**Appendix E: Environmental Corridors (1996)** 

Appendix F: Residual and Solid Waste Disposal (1988)

Appendix G: Groundwater Protection Planning Framework (1999, 2017)

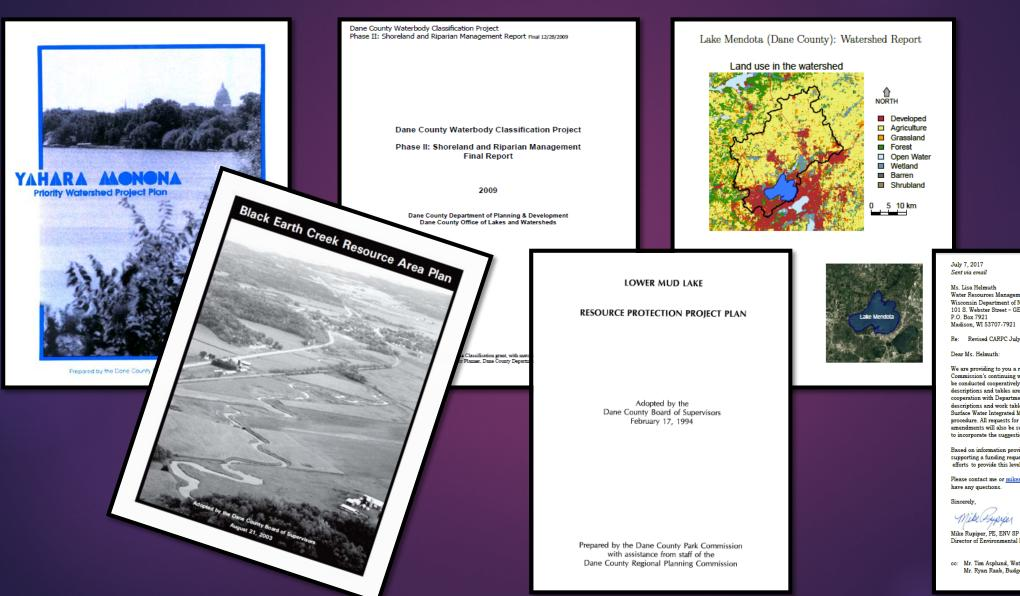
**Appendix H: Summary of Public Participation** 

Appendix I: Private On-Site Wastewater Treatment Systems (2013)

Appendix J: Legal and Institutional Analysis (1978)

**Appendix K: Summary of Public Participation (1979)** 

# **Water Quality Planning Documents**



Water Resources Management Specialist Wisconsin Department of Natural Resources 101 S. Webster Street - GEF2

Re: Revised CARPC July - Dec. 2017 Water Quality Management Planning Work Program

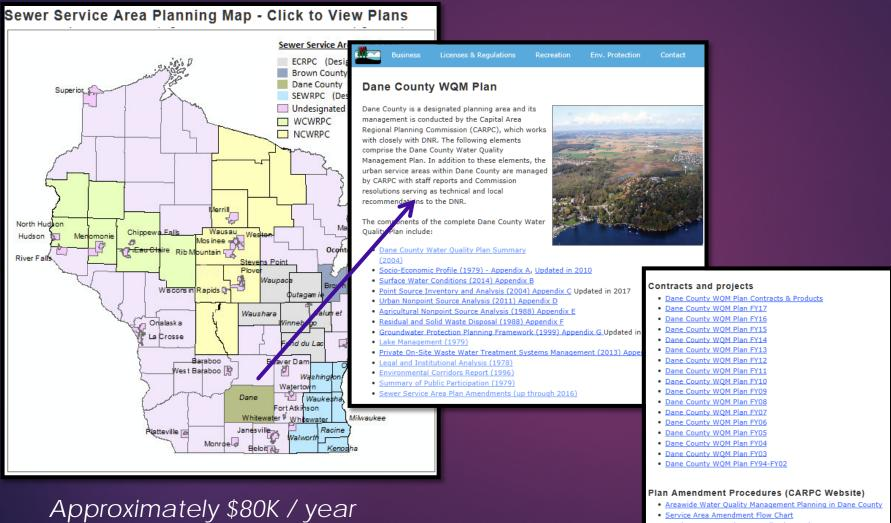
We are providing to you a revised work plan for the Capital Area Regional Planning Commission's continuing water quality management planning program as it is proposed to be conducted cooperatively with the Department during July - December 2017. The work descriptions and tables are being provided in a format similar to that developed in cooperation with Department staff for other regional planning commissions. The work descriptions and work tables are also being submitted electronically to the Department's Surface Water Integrated Monitoring System (SWIMS) database, as is the agreed-upon procedure. All requests for payments, work status reports, and sewer service area amendments will also be submitted to the SWIMS database. The work plan has been revised to incorporate the suggestions you provided in your July 6, 2017 email.

Based on information provided by Department staff, we have developed a work program supporting a funding request for July - December 2017. We appreciate the | Department's efforts to provide this level of funding.

Please contact me or miker@capitalarearpc.org if you need any additional information or

cc: Mr. Tim Asplund, Water Quality Monitoring Section Chief, WDNR, (via email) Mr. Ryan Raab, Budget Coordinator, WDNR, (via email)

# Sewer Service Area Planning - Dane County



Streamlined process Enhanced Online presence

## Dane County Urban Service Areas

Albion USA/SSA Plan

Belleville USA/SSA Plan

Black Earth USA/SSA Plan

Blue Mounds USA/SSA Plan

Brooklyn USA/SSA Plan

Cambridge USA/SSA Plan

Central USA/SSA Plan

Cottage Grove USA/SSA Plan

Cross Plains USA/SSA Plan

Dane USA/SSA Plan

Deerfield USA/SSA Plan

Edgerton USA/SSA Plan

Fitchburg NE Neighborhood Amendment 2015

Fox Bluff USA/SSA Plan

Lake Kegonsa USA/SSA Plan

Lake Koshkonong USA/SSA Plan

Marshall USA/SSA Plan

Mazomanie USA/SSA Plan

Morrisonville USA/SSA Plan

Mount Horeb USA/SSA Plan

Northern USA/SSA Plan

Oregon USA/SSA Plan

River Road USA/SSA Plan

Rockdale USA/SSA Plan

Rodefeld USA/SSA Plan

Roxbury USA/SSA Plan

Stoughton USA/SSA Plan

Sun Prairie USA/SSA Plan

Thompson USA/SSA Plan

Verona USA/SSA Plan

Waubesa USA/SSA Plan

Waunakee USA/SSA Plan

Westport USA/SSA Plan

Windsor Prairie USA/SSA Plan

Wisconsin Heights USA/SSA Plan

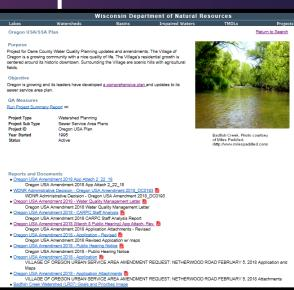
· Service Area Amendment Application Packet

# Partnership review efficiency - .25 FTE

[1 FTE, .5 LTE]

- Work cooperatively to update online process steps for customers.
- SWIMS postings of amendment requests, contracts → automate public access, USEPA reporting, list of pending requests.
- Statewide quality improvement review of WQ / SSA Plan Program with contract agencies ->
  - Quality improvements such as this meeting!

- Obtain and share environmental corridors and USA boundaries online for review with DNR layers.
- Resource reviews with Clean Water Act assessments and TWA datasets.
- Request CARPC help with data entry and use of SWIMS, WATERS, SWAMP, and Online GIS tools: consistent assessments.
- Use monitoring datasets from SWIMS and related online tools.
- WQ Planning handbook for staff,
   Guidance for overall program





# **Current Initiatives**

Environmental Resources / Water Quality Planning



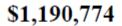
Mike Rupiper, PE, ENV SP

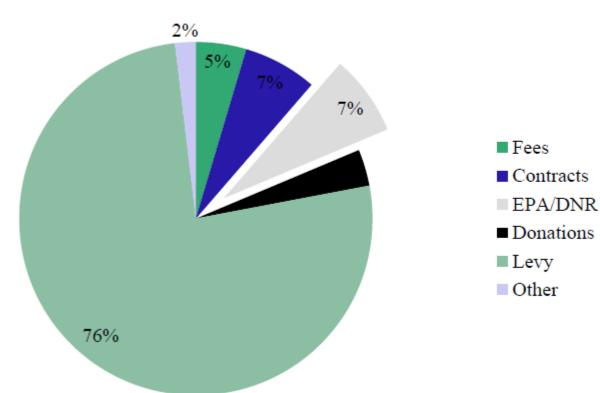
Director of Environmental Resources Planning Capital Area Regional Planning Commission



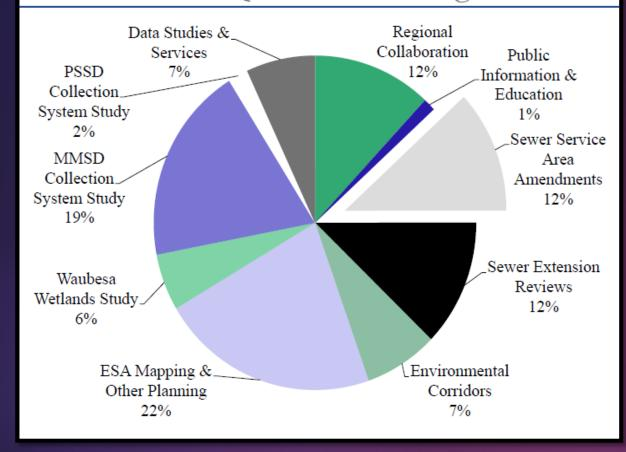
## CAPITAL AREA REGIONAL PLANNING COMMISSION Larry Palm **Executive Chair** Ken Golden **Brad Cantrell** Lauren Cnare Joe Parisi Paul Soglin Dane County layor of Madison Executive Peter McKeever Ed Minihan Caryl Terrell Vice Chair Mark Geller Kris Hampton David Pfeiffer Bob Wipperfurth Treasurer Secretary Jerry Derr Dane County Dane County Cities Towns Associatio and Villages Tony Hartmann Maureen Crombie Bruce Stravinski Budget & Personnel Panel Commission Executive Director Steve Steinhoff Deputy Director Division Director Division Director Sarah Fuller Linda Firestone ony Vandermuss Sean Higgins Administrative Environmental Environmental enior Community ervices Manage Engineer Planner Planner Matt Covert Malissa Dietsch Community Community Planner Planner Danica Derks Yoon Bin Bae GIS Specialist Intern Alex Jeffers Intern Environmental Resources Planning Community & Regional Development Planning

# 2018 Agency Budget - Revenue






# 2018 WQMP Work Program




# 2018 Work Program Emphasis

- Sewer service area plan amendments
- 208 conformance reviews
- Environmentally sensitive area delineation
- Support to local communities
- Data sharing
- Continued process streamlining and coordination with the Department

# Data Sharing



# Data Sharing



# MMSD Collection System Evaluation Post Road MH11-30 Libiby Road Goodland Park Road NINE SPRINGS VALLEY INTERCEPTOR to P\$11 MADISON METROPOLITAN SEMERACE DISTRICT COLLECTION 3YSTEM EVALUATION 2018 2080 - 2085 FIGURE 4-7

# Regional Collaboration



SAN LAKES ALL





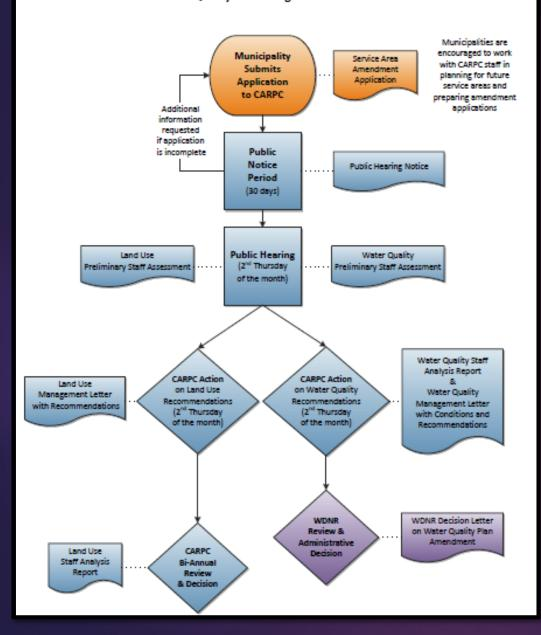


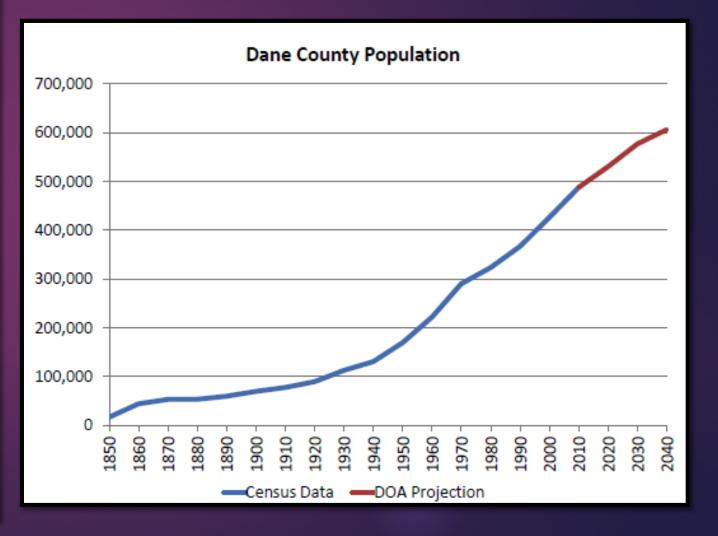


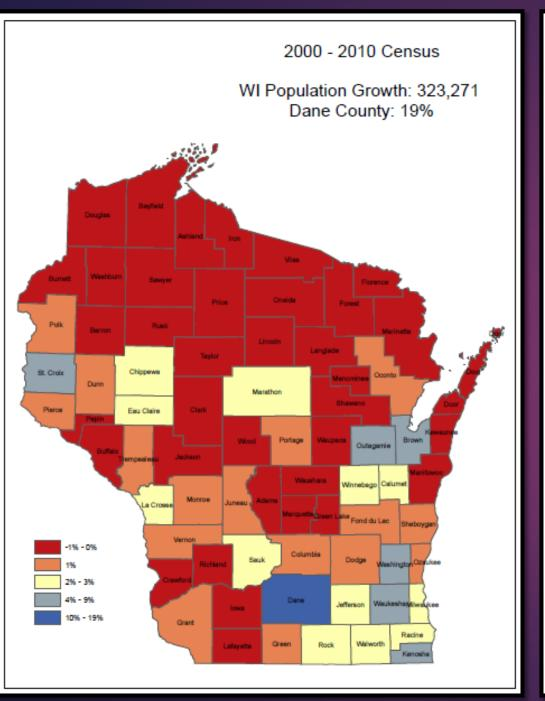


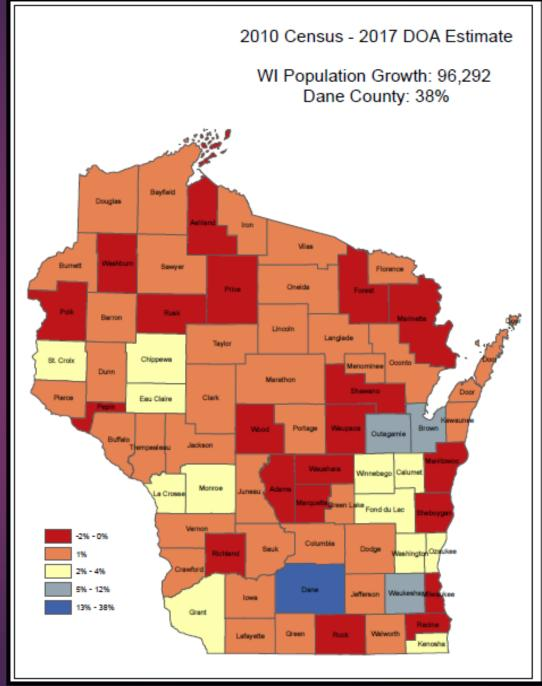


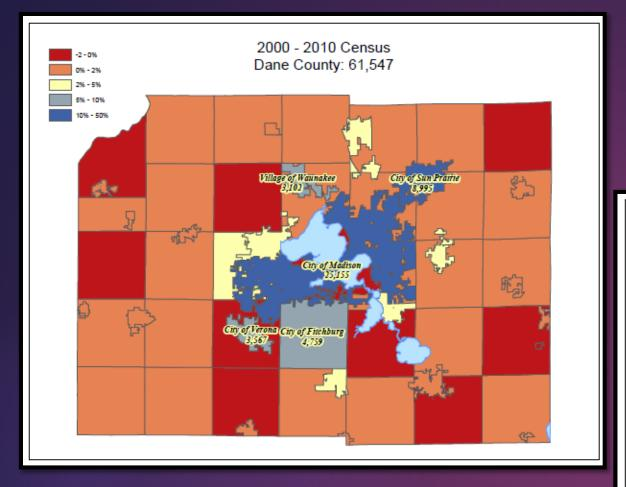
## Process for Plan Amendments in Dane County WDNR Water Quality Plan & Regional Land Use Plan

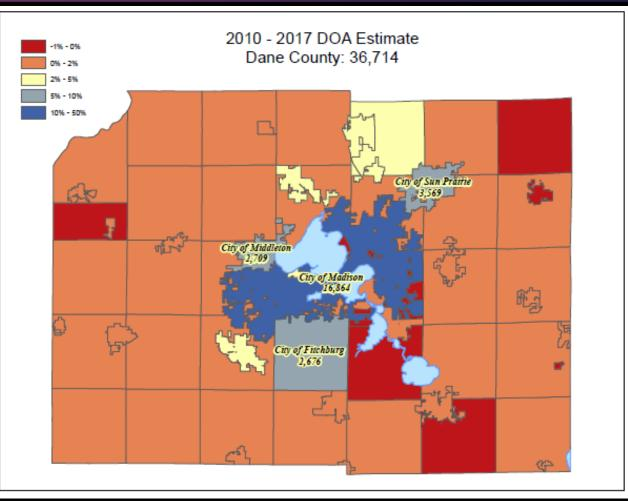














## Madison, Dane County lead the state population growth in latest U.S. Census estimates

LOGAN WROGE Invogrammadison.com May 27, 2017

- Madison grew more than any other city in the state from 2015 to 2016
- Madison, Fitchburg, Sun Prairie and Verona were among the top 10 largest population gainers for all Wisconsin cities and villages
- Dane County population was 531,273 in 2016 exceeding population projected by DOA for 2020

## A Greater Madison Vision



And will be older and more diverse

#### 150,000+ new residents?

## Will they be able to afford to live here? (Where will we put 70,000 new housing units?)

## What kinds of work will they find?

(Where will 70,000 new jobs go? What kinds of jobs?)

## How will they get around?

(Can we build a 21st century transportation system that works for everybody?)

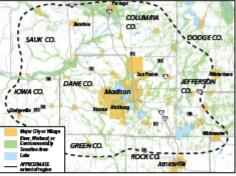
## What will their quality of life be like?

(And can we afford all that infrastructure?)





## What is the "Greater Madison Region?"



A region fied together by geography, economy, transportation, natural resources, and cultural identit

'A Greater Madison Vision" seeks to engage community leaders and members to create a compelling vision and plan for the future.



Learn More and Get Involved!

## www.agmv.vision



www.facebook.com/GreaterMadisonVision



www.twitter.com/AGM\_Vision

# **DNR Water Quality Planning**

# Water Quality, Watershed, DW/GW: Tools, Implementation



Water Resources
Monitoring/Planning

Targeted Watershed Based WQM Plans Sewer Service Area Planning 205j/604b Planning Grants **TMDLs** 

Rock River Recovery Implementation Projects Outreach Nine Key Element Plans

Cooperative plans with implementation actions and 319 funds \*\*

Grants

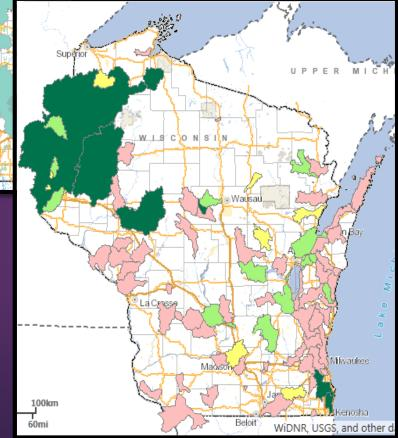
Runoff Grants
TMDL Grants
River Grants
Lake Grants

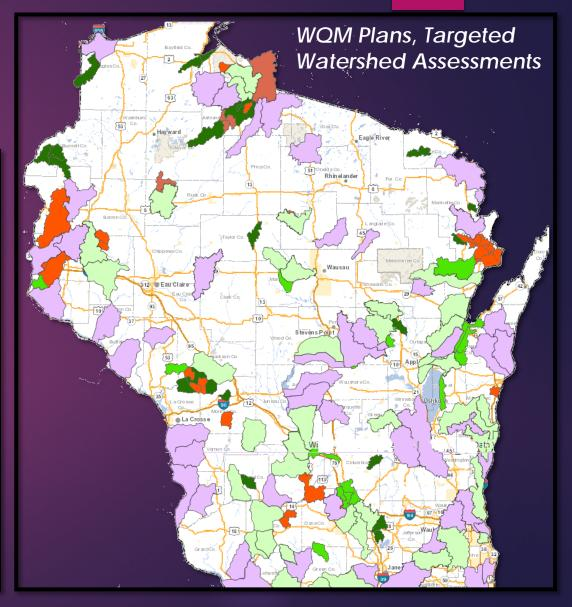
Standards
Monitoring
Assessments
Wastewater Mgmt.
Rivers/Streams/Lakes
Grants
Stormwater
Wetlands

# LAKE ST. CROIX WILL C O WISCONSIN RIVER UPPER FOXWOLE Steen Bay

# **DNR Planning Initiatives**

Nine Key Element Plans





TMDLs Rock River Recovery

# **Contract Program - Opportunities**

- Round Robin ideas
- Policy Issues
- GIS Upgrades
- Outreach Activities
- Cooperative Data Sharing
- Support with data maintenance and data entry





## Wisconsin DNR overall themes

## **EPA Strategic Plan**

Cooperative Federalism \*

## Permit Streamlining

Performance & Success Measures

**Restore Impaired Waters** 

Consistency & legal conformance

## **Overall Themes**

- Communications teams
- Business / technology systems
- Project management approach
- Results tracking and reporting

Organized
Consistent
Documented
Communicate

High visibility
Administration
Legal consultation
Procedures

- Responsive communications
- Consistent information
- Documented procedures
- Federal law, State statute
- Consistent process for change

Use Social Media to Highlight Success

Outreach to public, programs, training

Return on Investment

Public Access to information, Public outreach and involvement

- •Plan, do, check, update
- Identify measures
- Create, implement strategic issues, plans, follow up

- Quick digestible messages
- High visual appeal
- Storyboard, incorporate into routine work