# 2015

# Lilly Lake Management Plan



Prepared by staff from the Center for Watershed Science and Education University of Wisconsin-Stevens Point.



# **Lilly Lake Management Plan**

The Lilly Lake Management Plan was prepared after obtaining input from residents and lake users at a series of four public planning sessions held at the Reid Town Hall in Hatley, Wisconsin in October, November, December 2014 and January 2015. The inclusive community sessions were designed to learn about and identify key community opportunities, assets, concerns, and priorities. Representatives of state and local agencies, as well as nonprofit organizations, also attended the planning sessions to offer their assistance to the group in developing a strategic lake management plan (LMP).

The plan was adopted by the Village of Elderon on:		August 4, 2015
	Date	
The plan was adopted by the Town of Elderon on:		July 7, 2015
	Date	
The plan was adopted by Marathon County on:		August 18, 2015
	Date	
The plan was approved by the Wisconsin Department of Natural Resources on:		
	Date	

# A special thanks to all who helped to create the Lilly Lake Management Plan and provided guidance during the plan's development.

# **Lilly Lake Management Planning Committee Members and Resources**

## **Planning Committee**

Gary Wyman

Jeff Bushman

Scott Dombeck

# **Marathon County**

Conservation, Planning, and Zoning Department Administrative Manager
—Diane Hanson

#### <u>University of Wisconsin – Stevens Point</u>

Water Resource Specialist – Ryan Haney Water Resource Scientist – Nancy Turyk Center for Watershed Science and Education

# **Wisconsin Department of Natural Resources**

Fisheries Biologist –Tom Meronek
Water Resources Management Specialist –Scott Provost
Lake Planning Specialist –Buzz Sorge

# **Golden Sands Resource Conservation & Development, Inc.**

Regional Aquatic Invasive Species Education Specialist – Paul Skawinski Regional Aquatic Invasive Species Specialist – Kaycie Stushek

# We are grateful to many for providing insight, enthusiasm, and funding:

Marathon County Concerned Citizens and Property Owners

Mayflower Lake District, Pike Lake Sportsman Club, and Wadley Lake Sportsman Club

Marathon County Environmental Fund

Wisconsin Department of Natural Resources Lake Protection Grant

# **Contents**

Introduction and Background	θ
Goals, Objectives and Actions	g
In-Lake Habitat and a Healthy Lake	11
The Fish Community	11
Aquatic Plants	13
Critical Habitat	16
Landscapes and the Lake	17
Water Quality	18
Shorelands	21
Watershed Land Use	24
People and the Lake	27
Recreation	27
Communication and Organization	28
Updates and Revisions	29
Governance	29
References	37
Appendices	39
Appendix A: Marathon County Lake Information Directory	40
Appendix B: Aquatic Plant Management Strategies	45

# **Overarching Vision for Lilly Lake**

Lilly Lake will be a quiet refuge for residents of the Elderon area to enjoy wildlife, hunting, fishing and birding with family and friends.

Lilly Lake is an 85 acre seepage lake with a maximum depth of 5.8 feet, located just southeast of Elderon, Wisconsin. The lake is set in a rural landscape, surrounded largely by agriculture and forest land. Though there are no boat launches on Lilly Lake, the lake is enjoyed by those who hunt, fish and enjoy the solitude. The lake is surrounded by a handful of homes and two parks. The lake's watershed is comprised mostly of agricultural and forested land. The lake is primarily used by local residents for hunting and wildlife and the 2 parks, reportedly, don't see much use.

Based on discussions throughout the planning process, Lilly Lake planning session participants identified some key issues and goals that they would like to focus on in upcoming years:

- Improve the water quality of Lilly Lake
- Capacity building and heightened stewardship of the lake

# **Introduction and Background**

This lake management plan (LMP) and its planning process allow the community to guide the fate of its lake. The LMP is a dynamic document that identifies goals and action items for the purpose of maintaining, protecting and/or creating desired conditions in a lake for within given period of time. It can correct past problems, improve on current conditions, and provide guidance for future boards, lake users, and technical experts by identifying which issues have been addressed and how successful previous efforts were. Each plan is unique, dependent upon the conditions of the lake, its watershed, and the interests of the stakeholders involved. The actions identified in this LMP serve as a gateway for obtaining grant funding and other resources to help implement activities outlined in the plan. Because many entities are involved in lake and land management, it can be challenging to navigate the roles, partnerships, and resources that are available. The planning process and content of this plan have been designed to identify where some of the key assistance exists.

Many individuals and organizations are involved in assuring that the Lilly Lake ecosystem is healthy. It is essential for key partners who are responsible for lake and land management work together to achieve this goal. The planning process and content of this plan have been designed to identify where some of the key assistance exists. Following is a list of key partners; this list is not all inclusive.

- **Individuals**: Individuals can use this plan to learn about the lake they love and their connection to it. People living near Lilly Lake can have the greatest influence on the lake by understanding and choosing lake-friendly options to manage their land and the lake.
- Lilly Lake Protection and Rehabilitation District: This plan provides the District with a well thought out plan for the whole lake and lists options that can easily be prioritized. Annual review of the plan will also help the District to realize its accomplishments. Resources and funding opportunities for management activities are made more available by placement of goals into the lake management plan, and the District can identify partners to help achieve their goals for Lilly Lake.
- **Neighboring lake groups, sporting and conservation clubs**: Neighboring groups with similar goals for lake stewardship can combine their efforts and provide each other with support, improve competitiveness for funding opportunities, and make efforts more fun.
- **The Town of Elderon**: The Town can utilize the visions, wishes, and goals documented in this lake management plan when considering town-level management planning or decisions within the watershed that may affect the lake.
- Marathon County: County professionals will better know how to identify needs, provide support, base decisions, and allocate resources to assist in lake-related efforts documented in this plan. This plan can also inform county board supervisors in decisions related to Eastern Marathon County lakes, streams, wetlands, and groundwater.
- Wisconsin Department of Natural Resources: Professionals working with lakes in Marathon County can use this plan as guidance for management activities and decisions related to the management of the resource, including the fishery, and invasive species. Lake management plans help the Wisconsin Department of Natural Resources to identify and prioritize needs within Wisconsin's lake community, and decide where to apply resources and funding. A well thought out lake management plan increases an application's competitiveness for funding from the State if multiple Marathon County lakes have similar goals in their lake management plans, they can join together when seeking grant support to increase competitiveness for statewide resources. Information about WDNR grants is located on their website <a href="http://dnr.wi.gov/lakes/grants/">http://dnr.wi.gov/lakes/grants/</a>. Grant contacts are also listed in Appendix A.

One of the first steps in creating the Lilly Lake management plan was to gather and compile data about the lake and its ecosystem to understand past and current lake conditions. The Eastern Marathon County Lakes Project was initiated by citizens who encouraged Marathon County to work in partnership with personnel from UW-Stevens Point to assess 11 lakes located in the eastern portion of the county. Funding for this effort was provided by the WDNR Lake Protection Grant program, the county's environmental fund, and monetary and in-kind contributions from citizens. One of the first steps of the project was the Eastern Marathon County Lakes Study (2010-12), which gathered and compiled data about the 11 lakes and their ecosystems in order to understand past and current lake conditions. Many of the lakes had insufficient data available to help evaluate current water quality concerns, aquatic plant communities, invasive species, or fisheries. Professionals and students from UW-Stevens Point conducted the study and interpreted the data for use in lake management planning. The results of this project (including this document) will assist citizens, municipalities, Marathon County, and State staff to efficiently manage their water resources and help make informed decisions and policies that affect their lakes.

In addition to the Eastern Marathon County Lakes Study, data collected by citizens, consultants, and professionals from the WDNR were incorporated into the planning process to provide a robust set of information from which informed decisions were made in this plan. Sources of information used in the planning process are listed at the end of this document for future reference.

Several reports from the Lilly Lake Study and the materials associated with the planning process and reports can be found on the Marathon County website: http://www.co.marathon.wi.us/Departments/ConservationPlanningZoning/ConservationServices/LakePrograms.aspx.

The purpose of this plan is to learn about Lilly Lake and identify features important to the Lilly Lake community in order to provide a framework for the protection and improvement of the lake. This framework, or lake management plan, will enable citizens and other supporters to achieve the vision for Lilly Lake now and in the years to come. The planning process included a series of four public planning sessions which were held at the Reid Town Hall to assist area residents, lake district members, lake users, and representatives of local municipalities with the development of the lake management plan. These meetings took place between October 2014 and January 2015.

Participation in the planning process was open to everyone and was encouraged by letters sent directly to Lilly Lake waterfront property owners and by press releases in local newspapers. In addition, members of the planning committee were provided with emails about upcoming meetings which could be forwarded to others.

The purpose of this plan is to learn about Lilly Lake, identify factors important to lake residents and users, and develop goals to protect and improve Lilly Lake for future generations.

Guest experts and professionals were invited to attend the planning sessions. They presented information and participated in discussions with participants to provide context, insight and recommendations for the lake management plan, including environmental and regulatory considerations. Information provided by the professionals was organized with the survey results into discussion topics, which included: the fishery and recreation; the aquatic plant community; water quality and land use; shoreland health; and communication. After learning about the current conditions of each topic, participants identified goals, objectives, and actions for the lake management plan that were recorded by professionals from UW-Stevens Point. Planning session notes and presentations were posted to the Marathon County website.

The Lilly Lake Planning Committee consisted of property owners, recreational users, Town board members and county board members. Technical assistance during the planning process was provided by the Marathon County Conservation, Planning, and Zoning Department (CPZ) and professionals from the Wisconsin Department of Natural Resources (WDNR), Golden Sands Resource Conservation & Development, Inc. (RC&D), and the University of Wisconsin-Stevens Point Center for Watershed Science and Education (CWSE).

# **Goals, Objectives and Actions**

The following goals, objectives, and associated actions were derived from the values and concerns of citizens and members of the Lilly Lake Management Planning Committee, and the known science about Lilly Lake, its ecosystem and the landscape within its watershed. Implementing and regularly updating the goals and actions in the Lilly Lake Management Plan will ensure that the vision is supported and that changes or new challenges are incorporated into the plan. A management plan is a living document that changes over time to meet the current needs, challenges and desires of the lake and its community. The goals, objectives and actions listed in this plan should be reviewed annually and updated with any necessary changes.

Although each lake is different, to ensure a lake management plan considers the many aspects associated with a lake, the Wisconsin Department of Natural Resources requires that a comprehensive lake management plan address, at a minimum, a list of topics that affect the character of a lake, whether each topic has been identified as a priority or as simply something to preserve. These topics comprise the chapters in this plan. For the purposes of this plan, the chapters have been grouped as follows:

#### In-Lake Habitat and a Healthy Lake

Fish Community—fish species, abundance, size, important habitat and other needs

Aquatic Plant Community—habitat, food, health, native species, and invasive species

Critical Habitat—areas of special importance to the wildlife, fish, water quality, and aesthetics of the lake

#### Landscapes and the Lake

Water Quality and Quantity—water chemistry, clarity, contaminants, lake levels Shorelands—habitat, erosion, contaminant filtering, water quality, vegetation, access Watershed Land Use—land use, management practices, conservation programs

# People and the Lake

Recreation—access, sharing the lake, informing lake users, rules

Communication and Organization—maintaining connections for partnerships, implementation, community involvement

Updates and Revisions—continuing the process

Governance—protection of the lake, constitution, state, county, local municipalities

Resources listed within the plan identify the primary organizations or individuals that are able to provide information, suggestions or services to accomplish the goals and objectives. This list should not be considered all-inclusive – assistance may also be provided by other entities, consultants and/or organizations. Listed below are common acronyms for the resources mentioned in the following pages. This list should not be considered all-inclusive – assistance may also be provided by other entities, consultants, and organizations.

Acronym	Organization/Resource
CBCW	Clean Boats Clean Waters
CLMN	Citizen Lake Monitoring Network
CWSE	UWSP Center for Watershed Science and Education
CPZ	Marathon County Conservation, Planning and Zoning Dept.
MC	Marathon County
NCCT	North Central Conservancy Trust
NRCS	USDA Natural Resources Conservation Service
RC&D	Golden Sands Resource Conservation and Development Council, Inc.
UWSP	University of Wisconsin-Stevens Point
UWEX	UW-Extension
WEAL	UWSP Water and Environmental Analysis Lab
WDNR	Wisconsin Department of Natural Resources
WDOT	Wisconsin Department of Transportation

Contact information for organizations and individuals who support lake management in Marathon County can be found in Appendix A.

# In-Lake Habitat and a Healthy Lake

Many lake users value Lilly Lake primarily for its fishing and wildlife. The health of one part of the lake system affects the health of the rest of the plant and animal community, the experiences of the people seeking pleasure at the lake, and the quality and quantity of water in the lake. Habitat is the structure for a healthy fishery and wildlife community. It can provide shelter for some animals and food for others.

Lake habitat occurs within the lake, along all of its shorelands, and even extends into its watershed for some species. Many animals that live in and near the lake are only successful if their needs — food, a healthy environment, and shelter — are met. Native vegetation including wetlands along the shoreline and adjacent to the lake provides habitat for safety, reproduction, and food, and can improve water quality and balance water quantity. Some lake visitors such as birds, frogs, and turtles use limbs from trees that are sticking out of the water for perches or to warm themselves in the sun. Aquatic plants infuse oxygen into the water and provide



food and shelter for waterfowl, small mammals, and people. The types and abundance of plants and animals that comprise the lake community also vary based on the water quality, and the health and characteristics of the shoreland and watershed. Healthy habitat in Lilly Lake includes the aquatic plants, branches, and tree limbs above and below the water.

# The Fish Community

A balanced fish community has a mix of predator and prey species, each with different food, habitat, nesting substrate, and water quality needs in order to flourish. Activities in and around a lake that can affect a fishery may involve disturbances to the native aquatic plant community or substrate, excessive additions of nutrients or harmful chemicals, removal of woody habitat, shoreline alterations, and/or an imbalance in the fishery. Shoreland erosion can cause sediment to settle onto the substrate, causing the deterioration of spawning habitat. Habitat can be improved by allowing shoreland vegetation to grow, minimizing the removal of aquatic plants, providing fallen trees or limbs in suitable areas, and protecting wetlands and other areas of critical habitat.

People are an important part of a sustainable fish community; their actions on the landscape and the numbers and sizes of fish taken out of the lake can influence the entire lake ecosystem. Putting appropriate fishing regulations in place and adhering to them can help to balance the fishery with healthy prey and predatory species, can be adjusted as the fish community changes, and can provide for excellent fishing.

Managing a lake for a balanced fishery can result in fewer expenses to lake stewards and the public. While some efforts may be needed to provide a more suitable environment to meet the needs of the fish, they usually do not have to be repeated on a frequently reoccurring basis. Protecting existing habitat such as emergent, aquatic, and shoreland vegetation, and allowing trees that naturally fall into the lake to remain in the lake are free of cost. Alternatively, restoring habitat in and around a lake can have an up-front cost, but the effects will often continue for decades. Costs in time, travel, and other expenses are associated with routine efforts such as fish stocking and aeration. Ideally, a lake contains the habitat, water quality, and food necessary to support the fish communities that are present within the lake and provide fishing opportunities for people without a lot of supplemental effort and associated expenses to maintain these conditions.

Lilly Lake supports a warm water fish community. In 2012, eight fish species were sampled in Lilly Lake. According to Wisconsin Department of Natural Resources records that were available for review, these were the first fyke netting and seining surveys completed on Lilly Lake. Bluegill (*Lepomis macrochirus*) and young largemouth bass (*Micropterus salmoides*) were most abundant during the 2012 survey. Maximum bluegill length was 8.6 inches. Largemouth bass did not exceed 4.0 inches. The presence of bluegill x pumpkinseed (*Lepomis gibbosus*) hybrid fish was also observed. Black crappie (*Pomoxis nigromaculatus*) reached a maximum of 10.6 inches. Least commonly found was yellow perch (*Perca flavescens*).

There has been limited fishery management in Lilly Lake by fishery biologists with the Wisconsin Department of Natural Resources. Due to the shallow nature of Lilly Lake, dip netting was approved and opened to the public after reports of winter fish kills (1967 and 1975). The Lilly Lake Protection and Rehabilitation District filed a permit request to hydraulically dredge 44,000 cubic yards of material. The request was carried out in part and a five-foot hole remains near the public beach area of Elderon County Park. Fish stocking records for Lilly Lake do not exist in Wisconsin Department of Natural Resources records. The ability to successfully manage the fish populations in Lilly Lake in the future will be limited because of its shallow nature and tendency to winterkill.

Participants in the planning sessions indicated some concern about the historic outflow to the lake located in the southwest corner. Local residents say that this tributary to Comet Creek used to flow, but is no longer navigable due to filling over the years and may be adversely impacting the lake.

# **Guiding Vision for the Fish Community**

# Lilly Lake will have a sustainable, naturally reproducing fish community.

# Goal 1. Support quality a quality fishery.

### Objective 1.1. Protect and enhance fish habitat in and around the lake.

Actions	Lead person/group	Resources	Timeline
Leave existing woody habitat (trees, stumps, branches,	Shoreland property	WDNR	Ongoing
etc.) in the lake, especially in near-shore (littoral) areas.	owners		
Investigate 'plugging' of outflow stream that flows to		WDNR	2016
Comet Creek. Remediate if possible to restore flow of		Village/Town of Elderon	
water through lake.			
Explore feasibility of an aerator to reduce winter fish kills.		WDNR Fisheries Biologist	2016

#### Objective 2.1. Develop a balanced fishery.

Actions	Lead person/group	Resources	Timeline
Explore fish stocking opportunities.		WDNR Fisheries Biologist	
		Local fishing clubs	

# **Aquatic Plants**

Aquatic plants provide the forested landscape within Lilly Lake. They provide food and habitat for spawning, breeding, and survival for a wide range of inhabitants and lake visitors including fish, waterfowl, turtles, amphibians, as well as invertebrates and other animals. They improve water quality by releasing oxygen into the water and utilizing nutrients that would otherwise be used by algae. A healthy lake typically has a variety of aquatic plant species which creates diversity that makes the aquatic plant community more resilient and can help to prevent the establishment of non-native aquatic species.

Aquatic plants near shore and in shallows provide food, shelter and nesting material for shoreland mammals, shorebirds and waterfowl. It is not unusual for otters, beavers, muskrats, weasels, and deer to be seen along a shoreline in their search for food, water, or nesting material.

During the 2012 aquatic plant survey of Lilly Lake, seven species of aquatic plants were found, with the greatest diversity located in the northern end of the lake. At the time of the survey, water temperatures in Lilly Lake were very warm and most aquatic plant growth had started to die back. This may have

contributed to the low number of plant species found in the lake. The number of species within Lilly Lake ranked it last out of the eleven lakes in the Eastern Marathon County Lakes Study.

The dominant plant species in the survey was coontail (*Ceratophyllum demersum*), followed by white water lily (*Nymphaea odorata*). Coontail offers an important food source for a wide range of waterfowl species. A number of invertebrate and fish species use the bushy stems and stiff whorls of leaves as habitat, especially in the winter when other aquatic plants have died back. The seeds of the white water lily provide food to waterfowl. The broad, floating leaves of this aquatic species offer shade and shelter to fish (Borman et al., 2001).

More detailed information can be found in the Lilly Lake 2012 Aquatic Plant Report or the Lilly Lake 2010-2012 Lake Study Report.

# **Guiding Vision for Aquatic Plants in Lilly Lake**

# Lilly Lake will have an aquatic plant community that supports a healthy fishery and good water quality.

# Goal 2. Protect and enhance the existing native plant community.

# Objective 2.1. Protect native plant populations.

Actions	Lead person/group	Resources	Timeline
Minimize disturbance of lakebed from raking or	Shoreland property owners	UWEX Lakes (educational	Ongoing
plant removal. Distribute information to shoreland		materials)	
owners on importance of native plants.			

# Objective 2.2. Restore natural flow of water through Lilly Lake and explore options for increasing depth/volume.

Actions	Lead person/group	Resources	Timeline
Explore options/locations/cost for dredging areas of		WDNR Aquatic Biologist and	
the lake with mud/muck substrate.		Lake Managers	
Investigate the filling of outlet creek/wetland		WDNR Aquatic Biologist and	
(tributary to Comet Creek) on west side of Hwy 49.		Lake Managers	
Explore options for restoration of this area.			

#### Aquatic Invasive Species (AIS)

Aquatic invasives species are non-native aquatic plants and animals that are most often unintentionally introduced into a lake by lake users. This most commonly occurs on trailers, boats, equipment, and from the release of bait. In some lakes, aquatic invasive plant species can exist as a part of the plant community, while in other lakes populations explode, creating dense beds that can damage boat motors, make areas non-navigable, inhibit activities like swimming and fishing, and disrupt the lakes' ecosystems.

All of the aquatic plant species observed during the aquatic plant survey of Lilly Lake were native species, which is desirable. Non-native aquatic invasive species can disturb an aquatic ecosystem and result in nuisance-level aquatic plant growth. Any management strategies for the aquatic plants in Lilly Lake should involve preventative measures against the introduction of invasive species.

# **Guiding Vision for Aquatic Invasive Species**

# Lilly Lake will remain free of invasive species.

# Goal 3. Prevent aquatic invasive species from becoming established in Lilly Lake.

Objective 3.1. Educate and encourage visitors to Lilly Lake about controlling the transport of invasive species between water bodies.

Actions	Lead person/group	Resources	Timeline
Include information about the threat of aquatic		UWEX Lakes (educational	
invasive species in a welcome packet or newsletter		materials)	
and remind lake users to clean plants off trailers,		RC&D*	
drain motors and live wells, and wash boats before			
and after entering/leaving the lake.			
Develop signage at the boat landing to inform users	Town of Elderon	UWEX Lakes (educational	
about aquatic invasive species concerns and the		materials)	
importance of cleaning plants off trailers, draining		RC&D*	
motors and live wells, and washing boats before and			
after entering/leaving the lake.			

Objective 3.2. Be proactive in preventing establishment of AIS at Lilly Lake.

Actions	Lead person/group	Resources	Timeline
Protect and leave in place as much native aquatic vegetation as possible.	Shoreland property owners		
Closely monitor for and take immediate action if AIS is observed in the lake.	Lake users	RC&D*	
Develop rapid response plan and publish in local papers like Community Shopper and Northerner (both in Wittenberg) and notify Town Chair/Clerk.		Village of Elderon Town of Elderon	
Provide letter to RC&D* in support of their work to assist communities in AIS identification, monitoring and eradication.	Interested citizen	Village of Elderon Town of Elderon	
Refer to the Lilly Lake Rapid Response Plan (Appendix).			
Learn about identification and proper manual removal techniques for AIS.	Interested citizen	RC&D*	

<sup>\*</sup> Note: Services offered by Golden Sands RC&D are dependent on available funds through grants or lake groups.

## **Critical Habitat**

Special areas harbor habitat that is essential to the health of a lake and its inhabitants. In Wisconsin, critical habitat areas are identified by biologists and other lake professionals from the Wisconsin Department of Natural Resources in order to protect features that are important to the overall health and integrity of the lake, including aquatic plants and animals. While every lake contains important natural features, not all lakes have official critical habitat designations. Designating areas of the lake as critical habitat enables these areas to be located on maps and information about their importance to be shared. Having a critical habitat designation on a lake can help lake groups and landowners plan waterfront projects that will minimize impact to important habitat, ultimately helping to ensure the long-term health of the lake.

Although Lilly Lake does not have an official critical habitat area designation, there are areas within Lilly Lake that are important for fish and wildlife.

Natural, minimally impacted areas with woody habitat such as logs, branches, and stumps; areas with emergent and other forms of aquatic vegetation; areas with overhanging vegetation; and wetlands are elements of good quality habitat. Identifying other areas around the lake that are important habitat and informing lake users of their value can help raise awareness for the protection of these areas.

# **Guiding Vision Lilly Lake's Critical Habitat**

# Sensitive areas on Lilly Lake will be enhanced and protected from degradation.

Goal 4. Preserve and redevelop high quality habitat for fish and wildlife.

Objective 4.1. Identify potentially critical habitat on Lilly Lake.

Actions	Lead person/group	Resources	Timeline
Request critical habitat designations.	Interested citizen	WDNR Aquatic Biologist and Lake Managers	
Once identified, help others understand the value of these areas.	Interested citizen	UWEX Lakes (educational materials) WDNR Aquatic Biologist and Lake Managers	

# Landscapes and the Lake

Land use and land management practices within a lake's watershed can affect both its water quantity and quality. While forests, grasslands, and wetlands allow a fair amount of precipitation to soak into the ground, resulting in more groundwater and good water quality, other types of land uses may result in increased runoff and less groundwater recharge, and may also be sources of pollutants that can impact the lake and its inhabitants. Areas of land with exposed soil can produce soil erosion. Soil entering the lake can make the water cloudy and cover fish spawning beds. Soil also contains nutrients that increase the growth of algae and aquatic plants. Development on the land may result in changes to natural drainage patterns and alterations to vegetation on the landscape, and may be a source of pollutants. Impervious (hard) surfaces such as roads, rooftops, and compacted soil prevent rainfall from soaking into the ground, which may result in more runoff that carries pollutants to the lake. Wastewater, animal waste, and fertilizers used on lawns, gardens and crops can contribute nutrients that enhance the growth of algae and aquatic plants in our lakes. Land management practices can be put into place that better mimic some of the natural processes, and reduction or elimination of nutrients added to the landscape will help prevent the nutrients from reaching the water. In general, the land nearest the lake has the greatest impact on the lake water quality and habitat.

Shoreland vegetation is critical to a healthy lake's ecosystem. It helps improve the quality of the runoff that is flowing across the landscape towards the lake. It also provides habitat for many aquatic and terrestrial animals including birds, frogs, turtles, and many small and large mammals. Healthy shoreland vegetation includes a mix of tall grasses/flowers, shrubs, and trees which extend at least 35 feet landward from the water's edge. Shorelands include adjacent wetlands, which also serve the lake by allowing contaminants to settle out, providing shelter for fish and wildlife, and decreasing the hazard of shoreline erosion by providing a shoreland barrier from waves and wind.

The water quality in Lilly Lake is the result of many factors, including the underlying geology, the climate, and land management practices. Since we have little control over the climate and cannot change the geology, changes to land management practices are the primary actions that can have positive impacts on the lake's water quality. The water quality in Lilly Lake was assessed by measuring different characteristics including temperature, dissolved oxygen, water clarity, water chemistry, and algae. All of these factors were taken into consideration when management planning decisions were made.

# **Water Quality**

A variety of water chemistry measurements were used to characterize the water quality in Lilly Lake. Water quality was assessed during the 2010-2012 lake study and involved a number of measures including temperature, dissolved oxygen, water chemistry, and nutrients (phosphorus and nitrogen). Nutrients are important measures of water quality in lakes because they are used for growth by algae and aquatic plants. Each of these interrelated measures plays a part in the lake's overall water quality. In addition, water quality data collected in past years was also reviewed to determine trends in Lilly Lake's water quality.

Dissolved oxygen is an important measure in Lilly Lake because a majority of organisms in the water depend on oxygen to survive. Oxygen is dissolved into the water from contact with air, which is increased by wind and wave action. Algae and aquatic plants also produce oxygen when sunlight enters the water, but the decomposition of dead plants and algae reduces oxygen in the lake. Dissolved oxygen data indicated that



Lilly Lake was mixed throughout much of the year during the study period. Dissolved oxygen concentrations were above 5 mg/L throughout the water column during most sampling events, with three exceptions: in August and September 2011, only the upper 3 feet of water had concentrations above 5 mg/L, and in February 2011 only the upper one foot of water contained dissolved oxygen above 5 mg/L. Dissolved oxygen concentrations below 5 mg/L can stress some species of cold water fish, and over time can reduce habitat for sensitive cold water species of fish and other animals.

The water clarity measured in Lilly Lake during the study was considered poor. The average water clarity measurements in Lilly Lake during the study were poorest in June and best in July-October. Past water clarity data was submitted sporadically between 1999 and 2010. When compared to this data, the average water clarity measured during the study was better.

Chloride, sodium and potassium concentrations are commonly used as indicators of how a lake is being impacted by human activity. The presence of these compounds where they do not naturally occur indicates sources of water contaminants. Chloride, sodium, and potassium concentrations in Lilly

Lake were exceedingly high for a lake in central Wisconsin. Lilly Lake had a high average chloride concentration of 51.5 mg/L over the monitoring period. Chloride does not affect plant and algae growth and is not toxic to aquatic organisms at these levels, but it does suggest unwanted compounds are entering the lake. No septic systems are located immediately adjacent to the lake, but other chloride sources include animal waste, potash fertilizer, and road-salting chemicals. The average potassium concentration, 19.7 mg/L, was also extremely high for lakes in Wisconsin. Atrazine (DACT), an herbicide commonly used on corn, was detected (0.12 ug/L) in one of the two samples that were analyzed from Lilly Lake. The presence of this chemical suggested that agricultural activities in the surrounding area were impacting water quality. Some toxicity studies have indicated that reproductive system abnormalities can occur in frogs at these levels (Hayes et al., 2003 and Hayes et al., 2001).

Phosphorus is an element that is essential in trace amounts to most living organisms, including aquatic plants and algae. Sources of phosphorus can include naturally-occurring phosphorus in soils and wetlands, and groundwater. Common sources from human activities include soil erosion, animal waste, fertilizers, and septic systems. Although a variety of compounds are important to biological growth, phosphorus receives so much attention because it is commonly the "limiting nutrient" in many Wisconsin lakes. Due to its relatively short supply compared to other substances necessary for growth, relatively small increases in phosphorus result in significant increases in aquatic plants and algae.

Total phosphorus concentrations in Lilly Lake were quite variable, ranging from a high of 83  $\mu$ g/L in April 2012 (following spring runoff) to a low of 7  $\mu$ g/L in August 2012. The summer median total phosphorus was 22.5  $\mu$ g/L and 21  $\mu$ g/L in 2011 and 2012, respectively. This is below Wisconsin's phosphorus standard of 40  $\mu$ g/L for shallow

One pound of phosphorus entering a lake can result in up to 500 pounds of algal growth! (Vallentyne, 1974)

seepage lakes, but above the flag value of 15 ug/L. During the study, inorganic nitrogen concentrations in samples collected during the spring averaged 1.20 mg/L. Concentrations above 0.3 mg/L are sufficient to enhance algal blooms throughout the summer (Shaw et al., 2000). Inorganic nitrogen typically moves to lakes with groundwater.

Managing nitrogen, phosphorus and soil erosion throughout the Lilly Lake watershed is one of the keys to protecting the lake itself. Near shore activities that may increase the input of phosphorus to the lake include applying fertilizer, removing native vegetation (trees, bushes and grasses), mowing vegetation, and increasing the amount of exposed soil. Nitrogen inputs to Lilly Lake can be controlled by using lake-friendly land management decisions, such as the restoration of shoreland vegetation, elimination/reduction of fertilizers, proper management of animal waste and septic systems, and the use of water quality-based management practices.

# **Guiding Vision for Water Quality in Lilly Lake**

# Water quality in Lilly Lake will support a healthy lake ecosystem.

# Goal 5. Maintain or improve current water quality in Lilly Lake.

Objective 5.1. Maintain summer median phosphorus concentrations below 22 ug/L; spring inorganic nitrogen concentrations will decrease to background levels (0.3 mg/L).

Actions	Lead person/group	Resources	Timeline
Decrease or eliminate use of fertilizers containing phosphorus on shoreland properties and throughout the watershed by providing educational material about the effects of phosphorus on water quality via Town newsletters and e-mail.	Interested citizen	MC Extension WDNR	Ongoing
Encourage the county to encourage landowners to implement water quality-based best management practices (BMPs) throughout the watershed.	Interested citizen	CPZ State grant programs NRCS	Ongoing
Encourage the CPZ to work with area shoreland landowners and farmers to test soil before applying fertilizers.	Interested citizen	MC Extension	Ongoing
Restore shoreland vegetation around the lake (see Shorelands section).	Shoreland property owners	CPZ Consultants	Ongoing
Begin annual monitoring efforts (such a Secchi disk measurements) to track changes and measure success.	Interested citizen	CLMN coordinator WDNR Lakes Manager	Ongoing
Conduct ice-on/ice-off monitoring each fall and spring. Submit the information to the WDNR database.	Interested citizen	CLMN coordinator	Ongoing

# **Shorelands**

Shoreland vegetation is critical to a healthy lake ecosystem. It provides habitat for many aquatic and terrestrial animals including birds, frogs, turtles, and small and large mammals. It also helps to improve the quality of the runoff that is flowing across the landscape towards the lake. Healthy shoreland vegetation includes a mix of unmowed grasses/flowers, shrubs, trees, and wetlands which extends at least 35 feet landward from the water's edge.

To better understand the health of the Eastern Marathon County lakes, shorelands were evaluated. Minimizing impacts to Lilly Lake from future development should include planning to ensure that perspective developers have the right information to make informed decisions and that zoning is in place to achieve habitat, water quality, and aesthetic goals.

Lilly Lake has approximately 8,141 linear feet of shoreline. The 2011 survey showed that there was adequate shoreland vegetation surrounding Lilly Lake. Most of Lilly Lake's shoreline has at least a 50 foot deep grass/forb buffer, which is greater than the minimum depth of 35 feet required by Wisconsin and Marathon County shoreland zoning ordinances. In contrast, the shrubs buffer along Lilly Lake is less than 15 feet in depth. Based on field observations, the limited shrubs buffer is offset by the abundance of dense grasses, forbs, and trees along the shoreline. A summary of the shoreland survey results for the vegetative categories are displayed in Figure 1. Although Lilly Lake's shoreland is in good shape now, changes can easily occur as development takes place. In order to minimize impacts to Lilly Lake from future development, prospective developers should have the information needed to make good decisions, and zoning should be in place to achieve habitat, water quality, and aesthetic goals.

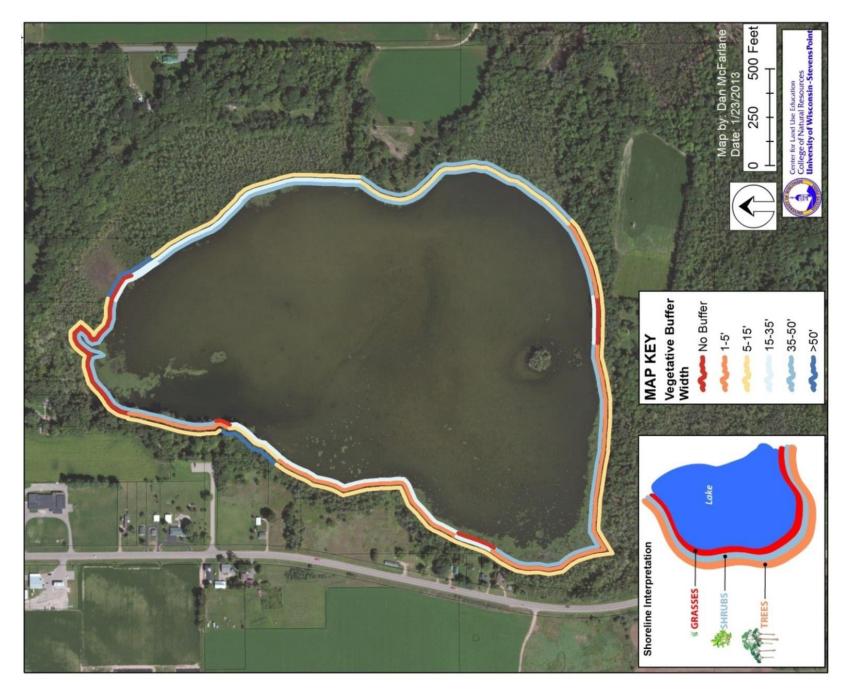


Figure 1 Shoreland and vegetation survey around Lilly Lake, 2011.

# **Guiding Vision for Lilly Lake's Shorelands**

Lilly Lake will have shorelands that provide aesthetic beauty, water quality benefits, and quality habitat.

Goal 6. Maintain natural and undisturbed conditions around Lilly Lake.

Objective 6.1. Protect and enhance healthy, stable shoreland habitat near and around Lilly Lake.

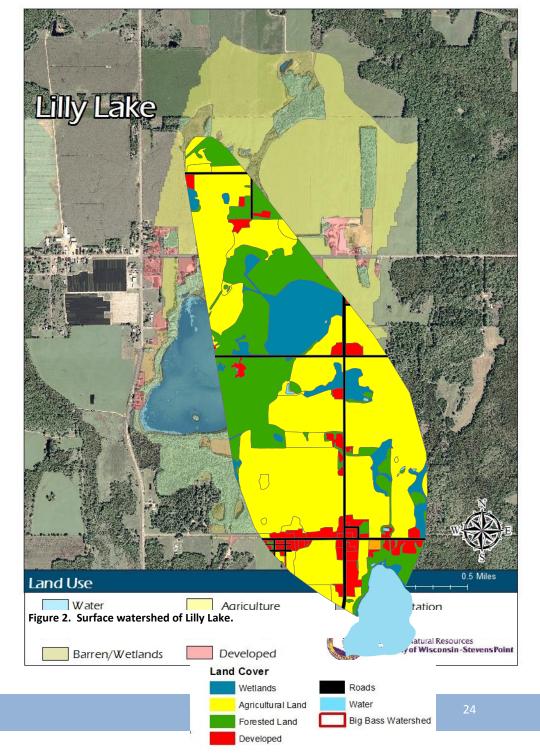
Actions	Lead person/group	Resources	Timeline
Explore strengthening buffer language in zoning		CPZ	
regulations around Lilly Lake.		Wisconsin Lakes	
Encourage property owners to plant trees and shrubs in areas where they are not currently present or where they extend for less than 35 feet from shore.		UWEX Lakes (educational materials)	Ongoing
Refrain from the use of fertilizers on shoreland properties. Consider distributing educational materials around the lake.	Shoreland property owners	UWEX Lakes (educational materials)	Ongoing

# **Watershed Land Use**

It is important to understand where Lilly Lake's water originates in order to understand the lake's health. During snowmelt or rainstorms, water moves across the surface of the landscape (runoff) towards lower elevations such as lakes, streams, and wetlands. The land area that contributes runoff to a lake is called the surface watershed. Groundwater also feeds Lilly Lake; its land area may be slightly different than the surface watershed.

The capacity of the landscape to shed or hold water and contribute or filter particles determines the amount of erosion that may occur, the amount of groundwater feeding a lake, and ultimately, the lake's water quality and quantity. Essentially, landscapes with greater capacities to hold water during rain events and snowmelt slow the delivery of the water to the lake. Less runoff is desirable because it allows more water to recharge the groundwater, which feeds the lake year-round - even during dry periods or when the lake is covered with ice. A variety of land management practices can be put in place to help reduce impacts to our lakes. Some practices are designed to reduce runoff. These include protecting/restoring wetlands, installing rain gardens, swales, rain barrels, and routing drainage from pavement and roofs away from the lake. Some practices are used to help reduce nutrients from moving across the landscape towards the lake. Examples include manure management practices, eliminating/reducing the use of fertilizers, increasing the distance between the lake and a septic drainfield, protecting/restoring wetlands and native vegetation in the shoreland, and using erosion control practices.

The surface watershed for Lilly Lake is 1,639 acres. Primary land use is agriculture and forested land (Figure 2). The lake's shoreland is surrounded primarily by forests and wetlands. In general, the land closest to the lake has the greatest immediate impact on water



Lake Management Plan – Lilly Lake, Marathon County, Spring 2015

Figure 3 Land use in the Lilly Lake groundwater watershed

quality.

The groundwater watershed for Lilly Lake extends north and west of the lake and is approximately 1,236 acres. The primary land uses in the Lilly Lake groundwater watershed are agriculture and forests. Some contaminants, such as inorganic nitrogen, often travel through groundwater; it is within the groundwater watershed that the sources of such contaminants may originate.

Land use in the surface watershed was evaluated and used to populate the Wisconsin Lakes Modeling Suite (WILMS) model. In general, each type of land use contributes different amounts of phosphorus in runoff and through groundwater. The types of land management practices that are used and their distance from the lake also affect the contributions to the lake from a parcel of land. Agriculture comprised the greatest amount of land in the watershed and, based on water quality modeling results, had the greatest percentage of phosphorus contributions from the watershed to Lilly Lake.

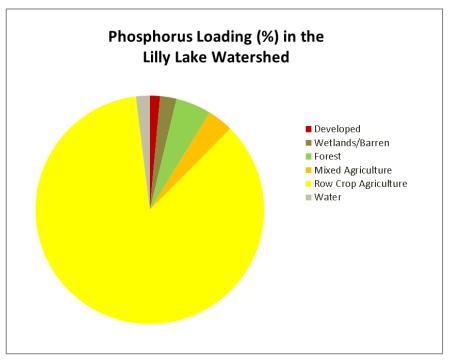


Figure 4. Estimated phosphorus loads from land uses in the Lilly Lake watershed.

# Guiding Vision for Lilly Lake's Watershed Land use within the Lilly Lake watershed will be mindful of potential impacts to the lake.

# Goal 7. Support land management practices that improve or protect lake health.

# Objective 7.1. Participate in local decision-making processes that have the potential to affect lake health.

Actions	Lead person/group	Resources	Timeline
Participate in future planning activities with the County and the Town in regard to revisions to zoning decisions than may affect Lilly Lake. Development and shoreland practices are a few examples.		Village of Elderon Town of Elderon MC Supervisor CPZ	
Participate in County and local comprehensive planning processes.	Interested citizen	Town of Elderon MC Supervisor CPZ	
Explore overlay zoning to better protect the lake and its shorelands around the lake which may not be covered by the existing zoning ordinances.		CPZ	
Encourage County staff to support the installation and maintenance/follow-up of water quality-based best management practices (BMPs) within the watershed (see Water Quality section).	Interested citizen	CPZ NRCS	
Raise awareness about the importance of wetlands and explore options with the County or Town to better protect, enhance, or restore wetlands in the watershed.	Interested citizen	Town of Elderon CPZ MC Supervisor Wisconsin Wetlands Association	
Encourage protection of land in the watershed by supporting property owners that seek conservation easements. Inform property owners of their options.	Interested citizen	NCCT CPZ	
Explore County communication options for the District to receive notifications of projected road/development projects near the lake (prior to design) to provide input on road/development drainage directed away from the lake.	Interested citizen	CPZ	

# People and the Lake

The people that interact with the lake are a key component of the lake and its management. In essence, a lake management plan is a venue by which people decide how they would like people to positively impact the lake. The plan summarizes the decisions of the people to take proactive steps to improve their lake and their community. Individual decisions by lake residents and visitors can have a positive impact on the lake and on those who enjoy this common resource. Collaborative efforts may have a bigger positive impact; therefore, communication and cooperation between a lake district, community, and suite of lake users are essential to maximize the effects of plan implementation.

Boating hours, regulations, and fishing limits are examples of principles that are put into place to minimize conflicts between lake users and balance human activities with environmental considerations for the lake.

#### Recreation

Lilly Lake is a shallow lake, approximately 85 acres, and located on the east edge of the Village of Elderon. There are two parks along its shores, a municipal park on the west side and a county park on the north side. There are no boat launches allowing for carry-in only access. The lake is enjoyed by people who enjoy non-motorized boating, fishing, and appreciating its beauty.

# **Guiding Vision for Recreation**

# Lilly Lake will be a peaceful place for quiet recreation and relaxation.

Goal 8. Maintain the secluded, quiet nature of recreation on the lake.

Objective 8.1. Work with municipality to protect and enhance recreation at the lake.

Actions	Lead person/group	Resources	Timeline
Investigate 'plugging' of outflow on southwest side.			
Install a descriptive sign at the boat launch	Town of Elderon	Village of Elderon	
highlighting the beauty and value of the lake and		Town of Elderon	
asking visitors to respect it and recreate responsibly.			

# **Communication and Organization**

Many of the goals outlined in this plan focus on distributing information to lake and watershed residents and lake users in order to help them make informed decisions that will result in a healthy ecosystem in Lilly Lake enjoyed by many people. Working together on common values will help to achieve the goals that are outlined in this plan.

# **Guiding Vision for Communication**

Updates to the management plan and other important information regarding Lilly Lake will be communicated to those that live around the lake, the township, and lake users.

Goal 9. Provide open and easily accessible opportunities for communicating lake information, recommendations and educational materials.

Objective 9.1. Communicate important lake information in a variety of venues.

Actions	Lead person/group	Resources	Timeline
Inform property owners within the watershed about the effects of fertilizers, impervious surfaces, and septic systems on the lake.	Interested citizen	CPZ UWEX Lakes Wisconsin Lakes	
Inform property owners within the watershed about the importance of shoreland vegetation and information about shoreland restoration.	Interested citizen	CPZ UWEX Lakes Wisconsin Lakes	
Inform the County about issues that may lead to problems within the lake community, i.e. activities that may lead to erosion like residents clear cutting shorelines, dumping sand on shorelines or other shoreline disturbance; septic failures; non-compliance with setbacks; new construction, and/or new irrigation wells. Encourage lake residents to call in concerns to the County to provide "extra eyes" on the landscape.	Interested citizen	CPZ	
Work with County to ensure the distribution of welcome packets to new residents. Consider a Lake District or watershed welcome packet.	Interested citizen	CPZ UWEX Lakes Wisconsin Lakes Realtors	
Explore the formation of a lakes subcommittee on the town board, and/or a county-wide lake group.	Interested citizen	Village of Elderon CPZ MC Extension	

Encourage attendance at the Lakes Convention and Lake Leaders Institute,	Interested citizen	UWEX Lakes	
and announce educational events such as these.			

# **Updates and Revisions**

A management plan is a living document that changes over time to meet the current needs, challenges and desires of the lake and its community. The goals, objectives and actions listed in this plan should be reviewed annually and updated with any necessary changes.

# **Guiding Vision for Updates and Revisions**

Lilly Lake will have an up-to-date and accurate lake management plan that is reviewed regularly and documents all management activities and results.

Goal 10. Review plan annually and update as needed.

Objective 10.1. Communicate updates with community members and members of the District, Town, County and State.

Actions	Lead person/group	Resources	Timeline
Notify the Town, the County, and WDNR of any potential changes in the			
management plan.			

# Governance

This section will identify plans, ordinances, and regulations that affect the lake and responsible authorities including the local municipalities, state, and federal agencies.

Marathon County Strategic Plan: Marathon County's strategic plan states a clear intent to provide leadership and services focusing on improving land use and resource planning. This will assure the orderly development of retail and manufacturing business, agriculture/agribusiness, and residential growth while retaining the rural character of Marathon County. Specific objectives to support this leadership role are as follows:

- Develop comprehensive planning and zoning ordinances that provide towns with value so that 100% request participation in county planning and zoning.
- Improve water quality and residential, commercial, and industrial waste management resulting in 100% of all households, businesses, and industry sites meeting water quality standards.

- Inventory water resources, determine where we have adequate supplies, and encourage development in those areas.
- Develop an educational program on the quantity and quality of water supplies for local and state policy makers.

**Comprehensive Plans – Marathon County and the Town of Elderon**: Marathon County as well as the Town of Elderon adopted Comprehensive Plans in 2006/2007. These plans outline the direction of future growth within the County and Town.

During the planning process, a set of guiding principles that describe broad characteristics of a desired future for local communities and Marathon County were developed. These guiding principles were used to provide a general framework for developing local and countywide goals and objectives. The guiding principles outlined in the Marathon County Comprehensive Plan are:

- 1. Respect Local Governance Planning in Marathon County should build on local town, village and city government as a system that is unique, has served residents well, and is a strong component of local identity.
- 2. Preserve Working Agriculture Agriculture has been central to the culture and economy of Marathon County for over 100 years. Farming has been a way of life for generations of county residents and is fundamental to both community and individual identity. Efforts such as protecting prime farmland from development, exploring niche markets, and supporting cooperative practices can be implemented at the local level to help maintain and preserve working agriculture.
- 3. Maintain a Sense of Place As Marathon County's population grows and changes, communities will need to ensure that important physical features, buildings, and landscapes that exemplify their local identity are retained. These features provide a sense of heritage and continuity that contribute to a community's identity and sense of place.
- 4. Preserve Rural Character Shifts in the farm economy and urban expansion are altering the County's rural landscape characterized by working farms, woodlands, rolling hills, marsh areas, and plentiful water bodies. As open spaces, farms, and woodlands are being lost or fragmented by development, Marathon County communities will need to make some important choices in order to preserve the qualities and character of the rural landscape.
- 5. Safeguard Natural Resources Marathon County is graced with abundant natural resources including numerous rivers, wetlands, forests, and wildlife. Careful stewardship of natural resources is essential to protect against fragmentation and degradation and ensure these resources continue to contribute to the ecology, character, quality of life, and economy of Marathon County into the future.
- 6. Foster Managed Growth and Coordinated Development Managing growth is important to ensure that no area is overwhelmed by development, land use conflicts are minimized, and development occurs in a quality manner that minimizes impacts on natural resources. Managing growth requires coordination of land uses and infrastructure, within and between communities.

From these Guiding Principles, the following goals were developed that are directly related to lake management planning and protection:

### **Goal 1: Enhance the natural character of Marathon County.**

Objective: To encourage establishment of an open space network connecting woodlands, wetlands, shorelands, grasslands, and other natural areas.

#### Goal 2: Protect and enhance surface water resources and natural habitat areas.

Objective: To minimize development impacts that could affect the water quality and habitat of rivers, floodplains, and wetlands.

Objective: To provide leadership in disseminating information about shoreland, floodplain, and wetland preservation and management to County residents.

#### Goal 3: Protect and enhance the quantity and quality of potable groundwater and potable surface water supplies.

Objective: To continue to enforce, and update as necessary, ordinances and development standards to protect the quantity and quality of groundwater resources.

Objective: To continue to encourage local municipalities to protect groundwater quality and quantity.

Objective: To continue to work with the WDNR and others to address known contamination problems and ensure that sufficient measures are taken to prevent additional groundwater contamination.

# **Goal 7: Improve coordination regarding natural resource protection.**

Objective: To foster coordinated and effective enforcement of the various regulations aimed at protecting natural resources.

Objective: To continue to serve as a liaison between State and Federal agencies and local municipalities regarding natural resource regulations and permitting procedures.

Objective: To ensure timely and effective communication of changes to natural resource regulations and permitting procedures.

The Town of Elderon adopted a Comprehensive Plan to guide the community's physical, social, and economic development. The Comprehensive Plan also serves to identify important physical and cultural resources that need to be protected and enhanced to maintain a desired quality of life. Comprehensive plans are not meant to serve as land use regulations in themselves; instead, they provide a rational basis for local land use decisions with a twenty-year vision for future planning and community decisions.

Town of Elderon residents place a high priority on protection of its agriculture, forestry and water resources and wishes to protect these resources from intensive development. The Town of Elderon has developed the following goal, objectives, and policy recommendations to demonstrate its support:

### Goal: Protect the aesthetic and environmental qualities of Elderon's lakes.

• Objective: To minimize intensive development around Elderon's lakes that could affect water quality, habitat or natural vegetation near the lakes.

#### Goal: Protect natural resources, including forest, wetland and lake communities from intensive development.

• Objective: To continue working with Marathon County to ensure appropriate preservation of wetlands and shorelines.

The lake management plan, along with any proposed changes to the comprehensive plan, will be presented to the local municipality for review and possible incorporation into their comprehensive plans. Zoning, subdivision, and official mapping decisions must be consistent with the comprehensive plan.

#### Marathon County Land & Water Resource Management Plan

The Conservation, Planning and Zoning Department's mission is to create, advocate, and implement strategies to conserve natural and community resources. The department administers programs to implement the Land and Water Resource Management Plan which includes the Farmland Preservation Program, Managed Intensive Grazing, Lake Districts, Wildlife Damage and Abatement, as well as regulatory activities associated with the Waste Storage Facility and Nutrient Management Ordinance and the Livestock Facilities Licensing Ordinance.

The Land & Water Resource Management Plan outlines the following goals, objectives, programs, and regulations to support the implementation of the Lake Management Plan:

# A. Goals and Objectives

- 1. **Reduce Agricultural Nonpoint Runoff.** Reduce the discharge of soil sediment, organic materials, pesticides and nutrients into surface and ground waters.
- 2. **Groundwater Protection.** Educate the public and users about groundwater use and resource management challenges. In April 2001, the Marathon County Groundwater Guide was updated to reflect the changing programs and policies within the county as well as to acknowledge the increased level of regulation by state agencies to protect the groundwater resources of Marathon County.

- 3. **Forestry.** Sustain private and public forests. The Marathon County Forest Comprehensive Land Use Plan (2006-2020) includes recommendations to guide management of forest land in Marathon County in accordance with the Parks, Recreation and Forestry Department's mission to manage and protect the county forest on a sustainable basis for ecological, economic, educational, recreational, and research needs of present and future generations.
- 4. **Land Conversion**. Minimize the conversion of prime agricultural lands and forests to other land uses to support watershed management and to maintain economic value of the working lands.
- 5. **Lake and Reservoir Management.** Support local communities to understand the environmental opportunities and challenges facing lakes. This resource concern encompasses the areas of wetland management and aquatic invasive species. There is a great participation by local landowners in securing information and resources to better protect our water resources.

### **B. Conservation Programs and Partnerships**

- 1. **Aquatic Invasive Species.** In 2010, Marathon County has entered into a working relationship with the Golden Sands Resource Conservation & Development agency to conduct an inventory of lakes and flowages unassociated with the Wisconsin River for aquatic species. The inventory efforts involve educational outreach efforts to Park Department employees and students.
- 2. **Managed Grazing Project.** Marathon County Conservation, Planning and Zoning Department, UW-Extension, and the Natural Resources Conservation Service have joined forces to support the Central Wisconsin River Graziers Network. The Network promotes the feasibility of grazing-based farming as a profitable way of farming that enhances lifestyles and protects and improves the environment.
- 3. **Managed Forest Law (MFL) Program.** The MFL program provides incentives to protect privately owned woodlands from destructive timber cutting practices and over-harvesting and prevents land from becoming developed and/or converted to agricultural land use.
- 4. **Farmland Preservation Program.** Marathon County adopted its Farmland Preservation Plan in 2013. The goals of the program are twofold: to preserve Wisconsin farmland for production of commodities by means of local land use planning and soil conservation practices, and; to provide tax relief to landowners. For the landowner to receive tax credits they must be in compliance with current and applicable State Agricultural Performance Standards.
- 5. **Nutrient Management Program.** Nutrient management is defined as managing the amount, form, placement, and timing of applications of plant nutrients. The purpose of this program is to ensure a proper supply of plant nutrients for crop production while minimizing the entry of nutrients to surface water and groundwater. Marathon County requires nutrient management plans for landowners constructing and operating waste storage facilities.

- 6. **Federal Soil and Water Conservation Programs.** The Conservation, Planning and Zoning (CPZ) Department works closely with the United States Department of Agriculture through the Natural Resources Conservation Service (NRCS) and the Farm Service Agency (FSA). The NRCS, FSA, UW-Extension and CPZ staffs work together in the Local Work Group to identify program and funding priorities for federal and local conservation programs such as the Environmental Quality Incentive Program, Comprehensive Nutrient Management Planning, Conservation Reserve Enhancement Program and grazing initiatives.
- **C. Regulations:** The lake management plan is superseded by federal, state, county, and municipal laws and court rulings; however, the plan may influence county and municipal ordinances and enforcement. Federal laws contain regulations related to water quality, wetlands, dredging, and filling. State laws contain regulations related to water quality, water and lake use, aquatic plants and animals, shoreline vegetation, safety, and development. County laws contain regulations related to development, safety, use, and aquatic plants and animals. Municipal laws contain regulation of use and safety. The rules and regulations are primarily enforced by the US Army Corps of Engineers, the Wisconsin Department of Natural Resources, the Marathon County Sheriff's Department, and the Marathon County Conservation, Planning and Zoning (CPZ) Department. If considering development near or on a lake, addressing problem plants or animals, or altering the lake bottom contacts the Marathon County CPZ Department and/or the Wisconsin Department of Natural Resources.
  - 1. Waste Storage Facility and Nutrient Management Ordinance. Dairy cattle in the county produce over 4,000,000 gallons of manure per day. To assure that this organic matter and nutrient source is contained and managed with sound practices, Marathon County has regulated these activities since 1985.
  - 2. **Marathon County Livestock Siting Ordinance.** In October 2006, Marathon County adopted the General Code of Ordinances for Marathon County Chapter 13.01 Livestock Facilities Licensing Ordinance. The purpose of the ordinance is to establish the authority, technical standards, performance standards, and monitoring protocols necessary to protect public health, safety, and the environmental resources in Marathon County.
  - 3. Marathon County Zoning Ordinance (Chapter 17) and Land Division and Surveying Regulations (Chapter 18). The Marathon County Zoning Ordinance (Chapter 17) is adopted to promote and protect public health, safety, comfort, convenience, aesthetics and other aspects of the general welfare of the population. More specifically, the ordinance establishes standards for buildings, structures, setbacks, lot coverage, land uses, streets and highways and other land use aspects. These regulations apply to all unincorporated areas that have adopted Marathon County Zoning. However, where a town has not adopted Marathon County Zoning but has adopted local regulations, the local regulations apply. In addition, the County regulates the division of land in accordance with Chapter 18 Land Division and Surveying Regulations. The County's land division regulations apply in all unincorporated areas of the County. However, where a town has land division regulations that are more restrictive than the County's, the local regulations apply.

- 4. **Floodplain and Shoreland Ordinance**. Shoreland, wetland, and floodplain regulations are applicable in all unincorporated areas of the County. Wisconsin law mandates counties to adopt and administer a zoning ordinance that regulates land use in shoreland/wetland and floodplain areas for the entire area of the county outside of villages and cities.
- 5. Nonmetallic Mining Reclamation Ordinance. Marathon County adopted the General Code of Ordinances for Marathon County Chapter 21 Nonmetallic Mining Reclamation Code in 1989. The ordinance applies to approximately 400 operating or abandoned excavations of sand, gravel, decomposed granite and stone. The ordinance requires restoration of the site to a purposeful and acceptable landscape appearance and use.
- 6. **Private Sewage System Ordinance**. Marathon County adopted Marathon County General Code of Ordinances Chapter 15 Private Sewage Systems in 1968. This ordinance is adopted to promote and protect public health and safety by assuring the proper siting, design, installation, inspection, and management of private sewage systems and non-plumbing sanitation systems, and to assure the timely repair or replacement of failing private sewage systems. All structures or premises in the County that are permanently or intermittently intended for human habitation or occupancy, which are not serviced by a public sewer or a privately owned wastewater treatment facility regulated by the Department of Natural Resources, shall have a system for holding or treatment and dispersal of sewage and wastewater which complies with the provisions of this ordinance.
- 7. **Construction Site Erosion WI Administrative Code NR 216.** Construction site erosion and uncontrolled storm water runoff from land disturbing activities can have significant adverse impacts upon local water resources. Under subchapter III of NR 216, Wis. Adm. Code, a notice of intent shall be filed with the DNR by any landowner who disturbs one or more acres of land.

#### **Lake Management Plan Approval**

The final draft of the lake management plan will be approved through consensus of local citizens involved in the planning process. The final draft will be approved by the Wisconsin Department of Natural Resources (DNR) to ensure compliance lake management plan requirements and grant requirements. The completed plan that has been approved by the DNR will be presented to the municipalities containing the lake and Marathon County. The municipality may reference the lake management plan or parts of the plan in their comprehensive plan to guide municipal or county decisions.

#### **Lake Assistance**

The lake management plan will enhance the ability of the lake to apply for financial assistance. The lake management plan will be considered as part of the application for grants through the Wisconsin Department of Natural Resources. Current listings of grants available from the DNR can be found at http://dnr.wi.gov/aid/. Marathon County offers technical and financial assistance through the Conservation, Planning and Zoning Department and University of Wisconsin-Extension Department. Additional assistance may be available from other agencies and organizations, including DNR, UW-Extension Lakes Program, Golden Sands RC&D, Wisconsin Wetlands Association, and Wisconsin Trout Unlimited. Etc.

# References

Arik, Melis, 2014. Aquatic Plants of Lilly, Lost and Mission Lakes. Presentation given December 2, 2014 at the Reid Town Hall.

Boat Ed, 2013. The Handbook of Wisconsin Boating Laws and Responsibilities. Approved by Wisconsin Department of Natural Resources. <a href="https://www.boat-ed.com">www.boat-ed.com</a>

Borman, Susan, Robert Korth, and Jo Temte, 2001. Through the looking glass, a field guide to aquatic plants. Reindl Printing, Inc. Merrill, Wisconsin.

Haney, Ryan, 2015. Healthy Shorelands. Presentation given January 6, 2015 at the Reid Town Hall.

Haney, Ryan, 2015. Land Management Practices to Improve Water Quality. Presentation given February 17, 2015 at the Reid Town Hall.

Hayes, T., K. Haston, M. Tsui, A. Hoang, C. Haeffele and A. Vonk. 2003. *Atrazine-Induced Hermaphroditism at 0.1 PPB in American Leopard Frogs (Rana pipiens): Laboratory and Field Evidence*. Environmental Health Perspectives 111: 568-575.

Hayes, T.K. A. Collins, M, L,, Magdelena Mendoza, N. Noriega, A. A. Stuart, and A. Vonk. 2001. *Hermaphroditic, demasculinized frogs after exposure to the herbicide atrazine at low ecologically relevant doses*. National Academy of Sciences vol. 99 no. 8, 5476–5480.

Meronek, Thomas, 2015. Fisheries of Lilly, Lost and Mission Lakes. Presentation given January 6, 2015 at the Reid Town Hall.

Panuska and Lillie, 1995. Phosphorus Loadings from Wisconsin Watershed: Recommended Phosphorus Export Coefficients for Agricultural and Forested Watersheds. Bulletin Number 38, Bureau of Research, Wisconsin Department of Natural Resources.

Shaw, B., C. Mechenich, and L. Klessig, 2000. *Understanding Lake Data*. University of Wisconsin-Extension, Stevens Point. 20 pp.

Stushek, Kaycie, 2014. Aquatic Invasive Species in Lilly, Lost and Mission Lakes. Presentation given December 2, 2014 at the Reid Town Hall.

Turyk, Nancy, 2015. Water Quality in Lilly, Lost and Mission Lakes. Presentation given February 17, 2015 at the Reid Town Hall.

UW-Stevens Point Center for Watershed Science and Education, 2014. Eastern Marathon County Lake Study - Lilly Lake 2010-2012. Final Report to Marathon County and Wisconsin Department of Natural Resources.

UW-Stevens Point Center for Watershed Science and Education, 2013. Eastern Marathon County Lake Study - Lilly Lake 2010-2012 Mini-Report. Report to Marathon County and Wisconsin Department of Natural Resources. Planning Meeting Presentations

Vallentyne, J.R., 1974. The Algal Bowl-Lakes and Man. Ottawa Department of the Environment.

Wetzel, R.G., 2001. Limnology, Lake and River Ecosystems, Third Edition. Academic Press. San Diego, California.

# **Appendices**

# Appendix A: Marathon County Lake Information Directory

Algae - Blue-Green

Contact: Scott Provost, WI Dept. of Natural Resources

Phone: 715-421-7881

Address: 473 Griffith Ave., Wisconsin Rapids, WI 54494

E-mail: scott.provost@wisconsin.gov

Website: http://dnr.wi.gov/lakes/bluegreenalgae/

Contact: Wisconsin Department of Health Services

Phone: 608-267-3242

Address: PO Box 2659, Madison, WI 53701 E-mail: dhswebmaster@dhs.wisconsin.gov

Website:

www.dhs.wisconsin.gov/eh/bluegreenalgae/index.htm

**Aquatic Invasive Species / Clean Boats Clean Water** 

Contact: Golden Sands RC&D

Phone: 715-343-6215

E-mail: info@goldensandsrcd.org

Address: 1100 Main Street, Suite #150, Stevens Point,

WI 54481 Websites:

http://www.goldensandsrcd.org/
http://dnr.wi.gov/invasives/

Aquatic Plant Management (Native and Invasive)

Contact: Scott Provost, WI Dept. of Natural Resources

Phone: 715-421-7881

Address: 473 Griffith Ave., Wisconsin Rapids, WI 54494

E-mail: <a href="mailto:scott.provost@wisconsin.gov">scott.provost@wisconsin.gov</a>
Website: <a href="mailto:http://dnr.wi.gov/lakes/plants/">http://dnr.wi.gov/lakes/plants/</a>

**Aquatic Plant Identification** 

Contact: Golden Sands RC&D

Phone: 715-343-6215

E-mail: info@goldensandsrcd.org

Address: 1100 Main Street, Suite #150, Stevens Point,

WI 54481

Website: <a href="http://www.goldensandsrcd.org/">http://www.goldensandsrcd.org/</a>

Contact: Scott Provost, WI Dept. of Natural Resources

Phone: 715-421-7881

Address: 473 Griffith Ave., Wisconsin Rapids, WI 54494

E-mail: <a href="mailto:scott.provost@wisconsin.gov">scott.provost@wisconsin.gov</a>
Website: <a href="mailto:http://dnr.wi.gov/lakes/plants/">http://dnr.wi.gov/lakes/plants/</a>

**Aquatic Plant Management** 

Contact: Scott Provost, WI Dept. of Natural Resources

Phone: 715-421-7881

Address: 473 Griffith Ave., Wisconsin Rapids, WI 54494

E-mail: <a href="mailto:scott.provost@wisconsin.gov">scott.provost@wisconsin.gov</a> Website: <a href="mailto:http://dnr.wi.gov/lakes/plants/">http://dnr.wi.gov/lakes/plants/</a>

Best Management Practices (Rain gardens, shoreland buffers, agricultural practices, runoff controls)

Contact: Marathon County CPZ

Phone: 715-261-6000

Address: 210 River Dr., Wausau, WI 54403

E-mail: cpz@co.marathon.wi.us

Website:

http://www.co.marathon.wi.us/Departments/Conserva

tionPlanningZoning.aspx

Boat Landings (County) (Signage, permissions, etc.)

Contact: William Duncanson

Phone: 715-261-1550

Address: 212 River Dr., Suite 2, Wausau, WI 54403

E-mail: parkforestry@co.marathon.wi.us

Website:

http://www.co.marathon.wi.us/Departments/ParksRecr

eationForestry.aspx

**Boat Landings (State)** 

Contact: Tom Meronek, WI Dept. of Natural Resources

Phone: 715-359-7582

Address: 5103 Rib Mt. Drive, Wausau, WI 54401

E-mail: Thomas.Meronek@wisconsin.gov

Website:

http://dnr.wi.gov/org/land/facilities/boataccess/

**Boat Landings (Town)** 

Contact the clerk for the specific town/village in which

the boat landing is located.

**Conservation Easements** 

**Contact: Gathering Waters Conservancy** 

Phone: 608-251-9131

Address: 211 S. Paterson St., Suite 270 Madison, WI

53703

E-mail: <a href="mailto:info@gatheringwaters.org/">info@gatheringwaters.org/</a>
Website: <a href="mailto:http://gatheringwaters.org/">http://gatheringwaters.org/</a>

Contact: Buzz Sorge, WI Dept. of Natural Resources

Phone: 715-839-3794

Address: PO Box 4001, Eau Claire, WI 54702

E-mail: Patrick.Sorge@wisconsin.gov

Website: http://dnr.wi.gov/aid/easements.html

**Contact: North Central Conservancy Trust** 

Phone: 715-341-7741

Address: PO Box 124, Stevens Point, WI 54481

E-mail: info@ncctwi.org

Website: http://www.ncctwi.org/

Contact: NRCS Wausau Service Center

Phone: 715-848-2330

Address: 326 River Dr., Wausau, WI 54403

#### **Critical Habitat and Sensitive Areas**

Contact: Buzz Sorge, WI Dept. of Natural Resources

Phone: 715-839-3794

Address: PO Box 4001, Eau Claire, WI 54702

E-mail: Patrick.Sorge@wisconsin.gov

Website: http://dnr.wi.gov/lakes/criticalhabitat/

### Dams (Pike Lake) Town of Reid and Elderon

Contact: Town of Reid (Kittie Milanowski, Clerk)

Phone: 715-446-3767

Address: 7089 Plover River Rd., Hatley, WI 54440

E-mail: kitmil46@yahoo.com

Website:

http://www.co.marathon.wi.us/Home/AboutMarathon

County/Municipalities/Towns.aspx

Contact: Town of Elderon (Mary Ostrowski, Clerk)

Phone: 715-454-6845

Address: 2021 Cherry Dr., Eland, WI 54427

E-mail: <a href="mailto:tnelderon@aol.com">tnelderon@aol.com</a>

Website:

http://www.co.marathon.wi.us/Home/AboutMarathon

**County/Municipalities/Towns.aspx** 

### **Fertilizers/Soil Testing**

Contact: Marathon County UW Extension

Phone: 715-261-1230

Address: 212 River Drive, Suite 3, Wausau, WI 54403-

5476 Website:

http://marathon.uwex.edu/agriculture/agriculture-

news-in-marathon-county/

Contact: NRCS Wausau Service Center

Phone: 715-848-2330

Address: 326 River Dr., Wausau, WI 54403

#### Fisheries Biologist (management, habitat)

Contact: Tom Meronek, WI Dept. of Natural Resources

Phone: 715-359-7582

Address: 5103 Rib Mt. Drive, Wausau, WI 54401

E-mail: Thomas.Meronek@wisconsin.gov

Website: http://dnr.wi.gov/fish/

# Frog Monitoring—Citizen Based

Contact: Andrew Badje, WI Dept. of Natural Resources

Phone: 608-266-3336

E-mail: Andrew.badje@wisconsin.gov

E-mail: WFTS@wisconsin.gov

#### Grants

Contact: Buzz Sorge, WI Dept. of Natural Resources

Phone: 715-839-3794

Address: PO Box 4001, Eau Claire, WI 54702

E-mail: Patrick.Sorge@wisconsin.gov

Contact: Marathon County CPZ

Phone: (715)261-6000

Address: 210 River Dr., Wausau, WI 54403

E-mail: cpz@co.marathon.wi.us

Website:

http://www.co.marathon.wi.us/Departments/Conserva

tionPlanningZoning.aspx

### **Groundwater Quality**

Contact: Kevin Masarik, UWSP Center for Watershed

Science and Education Phone: 715-346-4276

Address: 224 TNR, 800 Reserve St., Stevens Point, WI

54481

E-mail: kmasarik@uwsp.edu

Website: http://www.uwsp.edu/cnr/watersheds/

#### **Groundwater Quantity**

Contact: George Kraft, UW-Stevens Point

Phone: 715-346-2984

Address: TNR 224C, 800 Reserve St., Stevens Point, WI

54481

E-mail: George.kraft@uwsp.edu

Contact: Scott Provost, WI Dept. of Natural Resources

Phone: 715-421-7881

Address: 473 Griffith Ave., Wisconsin Rapids, WI 54494

E-mail: scott.provost@wisconsin.gov

Website:

http://prodoasext.dnr.wi.gov/inter1/hicap\$.startup

#### **Informational Packets**

Contact: Ryan Haney, UWSP Center for Watershed

Science and Education Phone: 715-346-2497

Address: 224A TNR, 800 Reserve St., Stevens Point, WI

54481

E-mail: mclakes@uwsp.edu

#### Lake Groups – Friends, Associations, Districts

Contact: Patrick Goggin, UWEX Lakes

Phone: 715-365-8943

Address: 107 Sutliff Ave., Rhinelander, WI 54501

E-mail: pgoggin@uwsp.edu

Website:

http://www.uwsp.edu/cnr/uwexlakes/

Contact: Eric Olson, UWEX Lakes

Phone: 715-346-2192

Address: 800 Reserve St., Stevens Point, WI 54481

E-mail: eolson@uwsp.edu

Website: http://www.uwsp.edu/cnr/uwexlakes/

Contact: Susan Tesarik, Wisconsin Lakes

Phone: 1-800-542-5253

Address: 4513 Vernon Blvd., Suite 101, Madison, WI

53705

E-mail: <a href="mailto:lakeinfo@wisconsinlakes.org">lakeinfo@wisconsinlakes.org</a> Website: <a href="mailto:http://wisconsinlakes.org/">http://wisconsinlakes.org</a>

#### **Lake Levels**

See: Groundwater

# Lake Related Law Enforcement (No-wake, transporting invasives, etc.)

Contact: Ben Harzfeldt or Paul Leezer, WI Dept. of Natural Resources State Conservation Wardens

Phone: 715-359-1030 or 715-401-0644

Website: http://dnr.wi.gov/org/es/enforcement/

#### Land Use Planning and Shoreland Zoning

Contact: Dean Johnson, Marathon County CPZ

Phone: (715)261-6000

Address: 210 River Dr., Wausau, WI 54403 E-mail: <a href="mailto:dean.johnson@co.marathon.wi.us">dean.johnson@co.marathon.wi.us</a>

#### Website:

http://www.co.marathon.wi.us/Departments/ConservationPlanningZoning.aspx

Contact: Marathon County CPZ

Phone: (715)261-6000

Address: 210 River Dr., Wausau, WI 54403

Website:

http://www.co.marathon.wi.us/Departments/Conserva

tionPlanningZoning.aspx

Contact: UWSP Center for Land Use Education

Phone: 715-346-3783

Address: TNR 208, 800 Reserve St., Stevens Point, WI

54481

E-mail: <u>Center.for.Land.Use.Education@uwsp.edu</u> Website: http://www.uwsp.edu/cnr/landcenter/

# **Nutrient Management Plans**

Marathon County Conservation, Planning, and Zoning

Contact: Kirk Langfoss Phone: 715-261-6008

Address: 210 River Dr., Wausau, WI 54403 E-mail: kirk.langfoss@co.marathon.wi.us

Website:

http://www.co.marathon.wi.us/Departments/Conserva

tionPlanningZoning.aspx

http://dnr.wi.gov/runoff/ag/manure.html

# Parks (County)

Contact: William Duncanson Phone: 715-261-1550

Address: 212 River Dr., Suite #2 Wausau, WI 54403

E-mail: parkforestry@co.marathon.wi.us

Website:

http://www.co.marathon.wi.us/Departments/ParksRecr

eationForestry.aspx

#### **Purchase of Development Rights**

Contact: North Central Conservancy Trust

Phone: 715-341-7741

Address: PO Box 124, Stevens Point, WI 54481

E-mail: info@ncctwi.org

Website: http://www.ncctwi.org/

# **Purchase of Land**

Contact: Buzz Sorge, WI Dept. of Natural Resources

Phone: 715-839-3794

Address: PO Box 4001, Eau Claire, WI 54702

E-mail: Patrick.Sorge@wisconsin.gov

Website:

http://dnr.wi.gov/org/land/facilities/realestate/acquire.html

Rain Barrels - Order

Contact: Golden Sands RC&D

Phone: 715-343-6215

Address: 1462 Strongs Ave. Stevens Point, WI 54481

Website:

http://www.goldensandsrcd.org/downloads/rain barrel

order form.pdf

**Rain Gardens and Runoff** 

Marathon County Conservation, Planning, and Zoning

Phone: 715-261-6000

Address: 210 River Dr., Wausau, WI 54403

E-mail: cpz@co.marathon.wi.us

Website:

http://www.co.marathon.wi.us/Departments/Conserva

tionPlanningZoning.aspx

**Septic Systems** 

Marathon County Conservation, Planning, and Zoning

Contact: Dale Dimond Phone: 715-261-6028

Address: 210 River Dr., Wausau, WI 54403 E-mail: dale.dimond@co.marathon.wi.us

Website:

http://www.co.marathon.wi.us/Departments/Conserva

tionPlanningZoning.aspx

**Shoreland Management** 

Marathon County Conservation, Planning, and Zoning

Phone: 715-261-6000

Address: 210 River Dr. Wausau, WI 54403

E-mail: <a href="mailto:cpz@co.marathon.wi.us">cpz@co.marathon.wi.us</a>

Website:

http://www.co.marathon.wi.us/Departments/Conserva

tionPlanningZoning.aspx

http://www.uwsp.edu/cnr/uwexlakes/ecology/shorelan

ds/default.asp

**Shoreland Zoning Ordinances** 

See: Land Use Planning and Shoreland Zoning

Ordinances

**Soil Fertility Testing** 

See Fertilizers/Soil Testing

**Water Quality Monitoring** 

Contact: Buzz Sorge, WI Dept. of Natural Resources

Phone: 715-839-3794

Address: PO Box 4001, Eau Claire, WI 54702

E-mail: Patrick.Sorge@wisconsin.gov

Website:

http://dnr.wi.gov/environmentprotect/water.html

http://watermonitoring.uwex.edu/index.html

**Water Quality Problems** 

Contact: Buzz Sorge, WI Dept. of Natural Resources

Phone: 715-839-3794

Address: PO Box 4001, Eau Claire, WI 54702

E-mail: Patrick.Sorge@wisconsin.gov

Website:

http://dnr.wi.gov/environmentprotect/water.html

Contact: Nancy Turyk, UWSP Center for Watershed

Science and Education Phone: 715-346-4155

Address: 216 TNR, 800 Reserve St., Stevens Point, WI

54481

E-mail: nturyk@uwsp.edu

Wetlands

Contact: Wisconsin Wetland Association

Phone: 608-250-9971

Address: 214 N. Hamilton St., #201, Madison, WI 53703

E-mail: <a href="mailto:info@wisconsinwetlands.org">info@wisconsinwetlands.org</a> Website: <a href="mailto:www.wisconsinwetlands.org">www.wisconsinwetlands.org</a>

http://dnr.wi.gov/wetlands/

Wetland Inventory

Contact: Emmet Judziewicz, UWSP Freckmann

Herbarium

Address: 310 TNR, 800 Reserve St., Stevens Point, WI

54481

E-mail: ejudziewica@uwsp.edu

**Woody Habitat** 

Contact: Tom Meronek, WI Dept. of Natural Resources

Phone: 715-359-7582

Address: 5103 Rib Mt. Drive, Wausau, WI 54401

E-mail: Thomas.Meronek@wisconsin.gov

If you are looking for any information that is not listed in this directory please contact:

Ryan Haney, **UWSP Center for Watershed Science and Education** 

224 TNR, 800 Reserve St. Stevens Point, WI 54481

Phone: 715-346-2497 E-mail: mclakes@uwsp.edu

Or Marathon County Conservation, Planning and Zoning

210 River Dr., Wausau, WI 54403 Phone: 715-261-6000

E-mail: <a href="mailto:cpz@co.marathon.wi.us">cpz@co.marathon.wi.us</a>

# **Appendix B: Aquatic Plant Management Strategies**

### **General recommendations:**

- \* Reduce nutrients traveling to the lake from the landscape.
- \* Avoid increasing algal blooms by maintaining a healthy amount of aquatic plants.
- \* Don't denude the lakebed.
  - \* Increases potential for aquatic invasive species establishment.
  - \* Sediments can add phosphorus to the water which may lead to increased algal growth.
- \* Choose options that are appropriate for your lake's situation.
- \* Monitor and adjust your strategies if you are not making headway!

# List of Aquatic Plant Management Options (selection of options varies with situation):

#### **No Action**

ADVANTAGES	LIMITATIONS		
* No associated cost.	* May not be effective in achieving aquatic plant management		
* Least disruptive to lake ecosystem.	objectives.		
Hand Pulling			
ADVANTAGES	LIMITATIONS		
* Can be used for thinning aquatic plants around docks.	* Removes near-shore wildlife and fish habitat.		
* Can target specific plants - with proper training.	* Opens up areas where invasives to become established.		
* Can be effective in controlling small infestations of aquatic invasive	* If aquatic invasive species are not pulled properly, could worsen the		
species.	problem.		
* No associated cost.			

#### **Hand Pulling Using Suction**

#### **ADVANTAGES**

- \* Can be used for thinning plants around docks.
- \* Can be used in deeper areas (with divers).
- \* Can target specific plants with proper training.
- \* Can be effective in controlling small infestations of aquatic invasive species.
- \* May be useful in helping to remove upper root mass of aquatic invasive species.

#### **LIMITATIONS**

- \* Costs associated with hiring a diver may be comparable to chemical treatment expenses.
- \* Currently an experimental treatment not readily available.
- \* If aquatic invasive species are not pulled properly, could worsen the problem.

## **Mechanical Harvesting**

#### **ADVANTAGES**

- \* Removes plant material and nutrients.
- \* Can target specific locations.
- \* Used to manage larger areas for recreational access or fishery management.

#### LIMITATIONS

- \* Not used in water depths less than 3 feet.
- \* Some harm to aquatic organisms.
- \* Is a temporary control.
- \* Risk of introduction of new aquatic invasive species (on a hired harvester) or spread of some existing invasive species.
- \* Hired cost at least \$150/hr.

# **Water Level Manipulation**

#### **ADVANTAGES**

- \* Controls aquatic plants in shallower, near-shore areas.
- \* Can be low cost.

#### **LIMITATIONS**

- \* Requires a controlling structure on the lake.
- \* May cause undesired stress on ecosystem.
- \* Cannot be used frequently.

### Milfoil Weevils

#### **ADVANTAGES**

- \* Natural, native maintenance of native and exotic milfoils.
- $*\ \ Prefers\ the\ aquatic\ invasive\ Eurasian\ Watermilfoil.$
- \* Some lakes may already have a native populations; need a professional stem count and assessment of shoreland health, structure of fishery, etc.
- \* Doesn't harm lake ecosystem.

#### LIMITATIONS

- \* Require healthy shoreline habitat for overwintering.
- \* Cannot survive in areas of mechanical harvesting or herbicide application.
- \* Effectiveness highly variable between lakes (only works well for some lakes).
- \* Limited access to weevils for purchase in WI.
- \* Still considered experimental.

### **Chemical Treatment: Spot**

#### **ADVANTAGES**

\* May be less destructive to lake ecosystem than lake-wide treatment.

#### LIMITATIONS

- \* Only considered in lakes with aquatic invasive plants.
- \* Usually not fully effective in eradicating target species.

- \* Contaminants may remain in sediment.
- \* Effects on lake ecosystem not fully understood.
- \* Does not remove dead vegetation, which depletes oxygen and releases nutrients, adds to build-up of muck.
- \* Extra nutrients may spur additional aquatic plant and algae growth.

#### **Chemical Treatment: Lake-wide**

#### **ADVANTAGES**

- \* May reduce aquatic invasives for a time.
- \* Treatment not needed as frequently.

#### **LIMITATIONS**

- \* Only considered in lakes with aquatic invasive plants.
- \* Usually not fully effective in eradicating target species.
- \* Contaminants may remain in sediment.
- \* Does not remove dead vegetation, which depletes oxygen and releases nutrients, adds to build-up of muck.
- \* Extra nutrients may spur additional aquatic plant and algae growth.
- \* Negatively affects native vegetation.
- \* Effects on lake ecosystem not fully understood.
- \* Opens up space once taken up by natives for invasive species to colonize once again.
- \* ~\$4000 per 5 acres.