Natural Community Verification Report

Waterbody Name (WBIC): POKEGAMA RIVER (2844000)

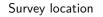
Swims Station ID: 10048396

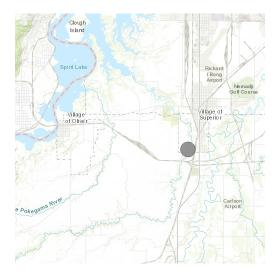
Survey Sequence Number: 515085388

This NC Verification Report was run on Pokegama River upstream of Village of Superior WW outfall, (10048396), located in DOUGLAS County with fish Survey Sequence Number 515085388 sampled on September 18, 2017. The Natural Community for this station was verified by roesler on February 6, 2019.

The Natural Community was modeled *Cold Transition Headwater* and is now Verified as *Warm Transition Mainstem*.

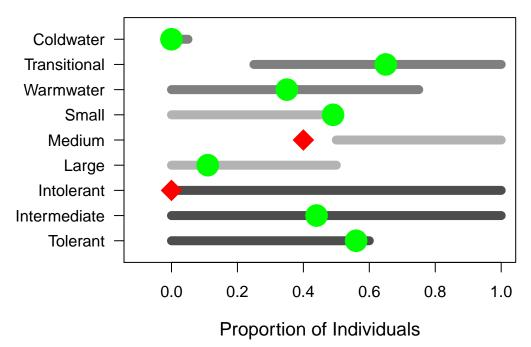
Fish captured					
Species	Count				
BRASSY MINNOW	6				
BROOK STICKLEBACK	2				
CENTRAL MUDMINNOW	3				
COMMON SHINER	192				
CREEK CHUB	277				
FATHEAD MINNOW	12				
JOHNNY DARTER	7				
LAKE CHUB	1				
LOGPERCH	11				
TROUTPERCH	55				
WHITE SUCKER	50				





Guild percentages

Thermal	Percent.Indiv.	Size	Percent.Indiv.	Tolerance	Percent.Indiv.
Coldwater	0	Small	49	Intolerant	0
Transitional	65	Medium	40	Intermediate	44
Warmwater	35	Large	11	Tolerant	56



Warm Transition Mainstem Guild Test

Comments from WR Biologist:

Warm transition main stem is best fit, having the smallest number of guild mismatches. Site in the transitional area between main stem and headwater.