

watershed

: your next paddle

enture here at the

Schuette Park accessik

kayak launch

NISCONSIN RIVER BASINS

consin has 330 watersheds within 32 Basins





Advocate

Lend a hand at the next habitat restoration project





Celebrate life along the river

Friends of the Manitowoc River Watershed

Providing a unified voice to enhance the Manitowoc River and its watershed

Our Vision

Connect people to the river: individuals, businesses, organizations, and government.


Increase awareness of the river's history and ecosystem,

Show that people care about the river and desire to enhance the watershed.

Join Us

Become a Friends Member Today!

- Give your time
- Share your talents
- Donate toward special projects
- Participate in river events

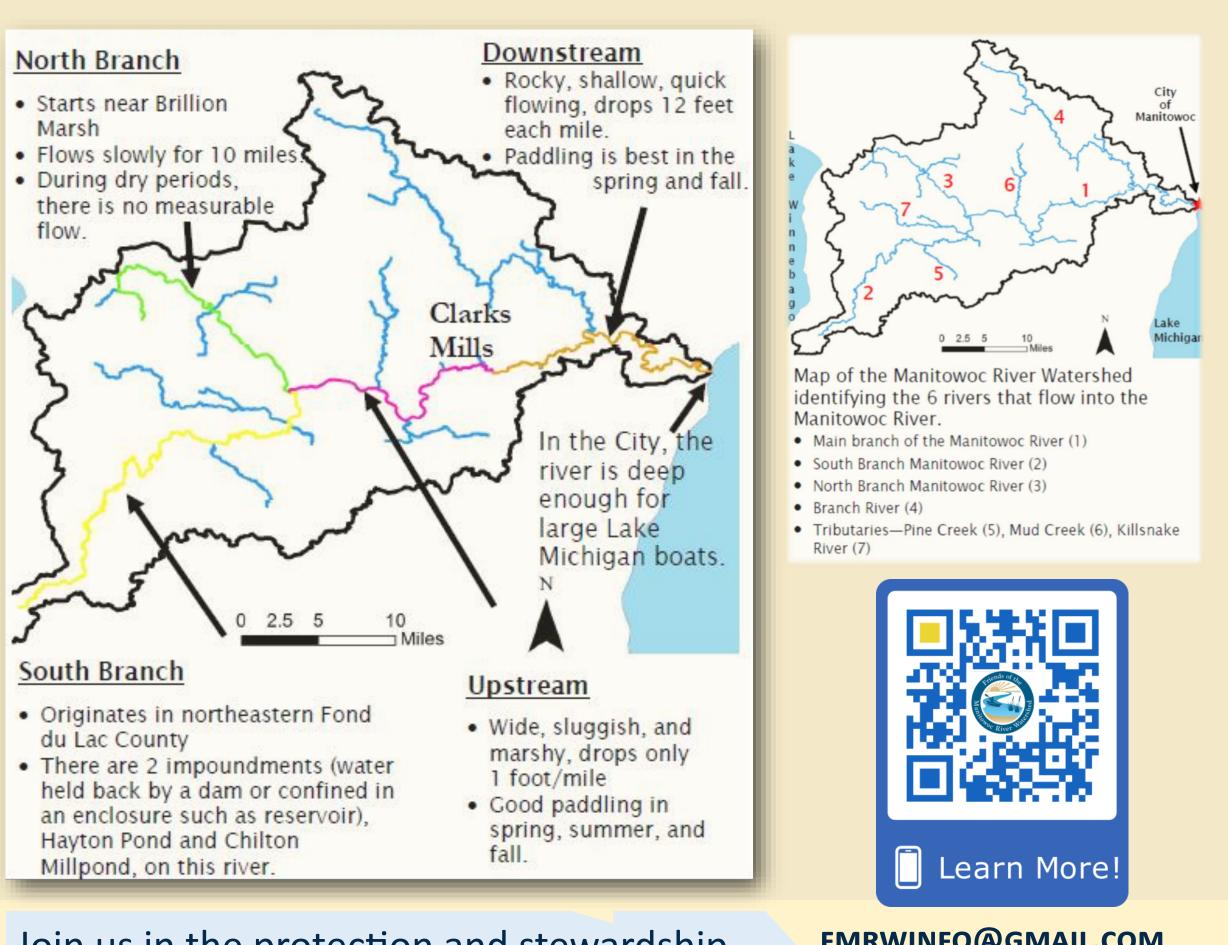


WHAT IS A WATERSHED?

that drain to a common of

YOUR MANITOWOC RIVER WATERSHED | by the numbers

542 square miles, 7 rivers, 13 lakes across 4 counties 4 main sub-watersheds; the Lower Manitowoc River, North Branch of the Manitowoc River, South Branch of the Manitowoc River and the Branch River.



Join us in the protection and stewardshi of this dynamic and beautiful river system

MOONLIGHT PADDL organized by the Friends of the Manitowoc River Watersh


ow we maintain our cities, towns,

FMRWINFO@GMAIL.COM

Welcome to lenry Schuette Park



1975 Manitowoc Savings Bar



1849 & 1929 Schuette Bros. Co. Store



1878 Schuette Oriental Mills

THE SCHUETTE LEGACY

GROWTH AND SUCCESS OF MANITOV

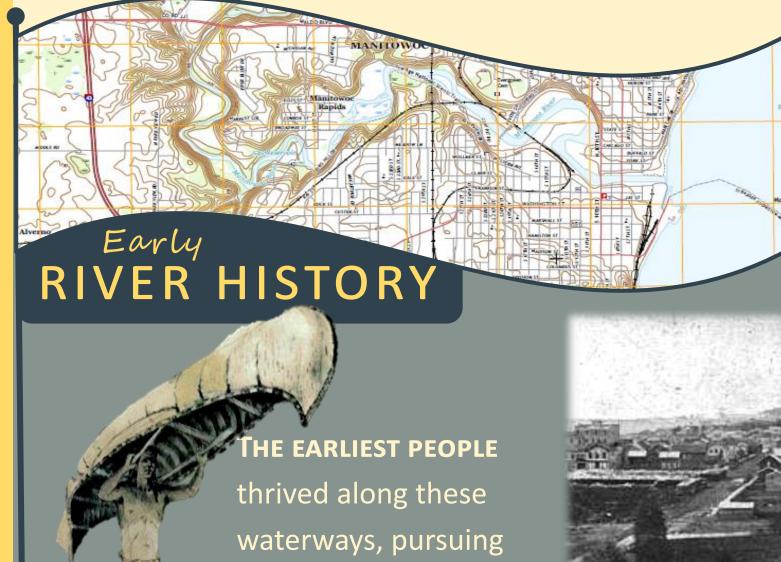
HENRY SCHUETTE (1903-1981)

Henry's great grandfather John Schuette, a German immigrant, opened the first company store in 1849 when Manitowoc county was just being settled and Wisconsin had recently received statehood.


The small store was "built between stumps and surrounded by virgin forests of stately pines". The business kept pace with the growth and advancement of the city so was handed down from father to sons to grandsons.

Henry was the grandson of John Schuette Jr. – who sold his interest in the company store in 1884 to found the Manitowoc Savings Bank and the Oriental Mills.

After his father's retirement, Henry became president of the bank in 1947 at the age of 44.



GEOGRAPHY AND RESOURCES Influence Early Settlement and shape the economy of Manitowoc A protected bay and natural river harbors created the ideal setting



ES AND FISH ABOUN









AT A GLANCE niles of hiking t nic views of the ADA kayak launch

ver access

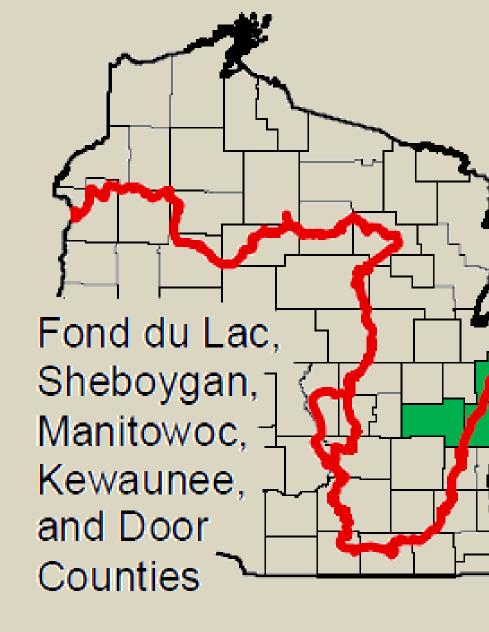
. Ice Age Trail segme

In 1978 the Schuette family donated this land to the city of Manitowoc; 65 acres of rolling hills and forests along the river. Today, we know it as Henry Schuette Park.





Ice Age Trail Alliance Join the Lakeshore Chapter



WALK THE TRAIL ALONG OUTCROPPINGS OF THE NIAGARA ESCARPMENT present and former Lake Michigan shorelines, the crest of eskers, and the edges of bogs, rolling uplands, river valleys and marshes, hilltop remnants of prairie oak, maple beech forest and the occasional urban stretch of trail that passes through many vibrant communities

SCULPTED BY ICE AND WATER

THE STORY BEGINS WITH THE GLACIERS More than 12,000 years ago, an immense flow of glacial ice sculpted a landscape of remarkable beauty

Some of the best evidence of this glacier is found right here in Wisconsin! The route of the Ice Age National Scenic Trail traces the glaciers edge, meandering for one thousand miles through unique glacial features, forests, prairies, lakes and rivers.

The Ice Age Trail began in the 1950's with an idea by the late Ray Zilmer of Milwaukee; to develop an Ice Age Glacier National Forest Park in Wisconsin that would follow along the entire edge of the last glacier.

Ray's idea led to the creation of a nine unit Ice Age National Scientific Reserve in 1964 and National Scenic Trail designation in 1980.



We promote, plan, build and maintain the Ice Age Trail from Fond du Lac County to the Eastern Terminus in Sturgeon Bay.

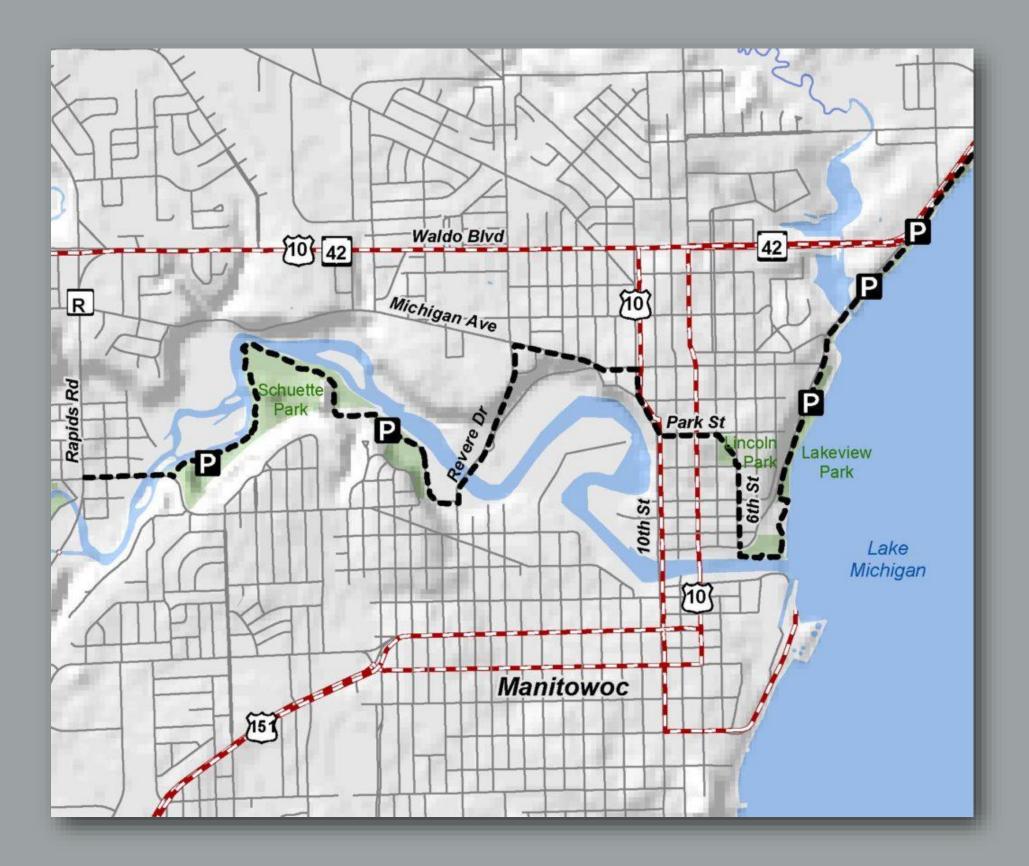


Be a Trail Volunteer

Behind the scenes, a strong community of volunteers across the state work to build and maintain the Trail, making it one of the country's best hiking experiences.

MANITOWOC SEGMENT

rovides scenic views of the Manitowoc river, ghlights the rich maritime history of the area and ludes a lengthy stretch of Lake Michigan shorelin



LAKESHORE CHAPTER PROJECTS IN THE REGION INCLUDE Having a great time while fixing erosion issues on gravel trails, re-routing trails to switchback, cordwalk and boardwalk work along the lake and river. Bird hikes, Tyke hikes, Cold Cache hikes and more!

ANT TO GET INVOLVED?

THERE ARE MANY MILES LEFT TO GO Help build and maintain the Trail



📋 Join Us!

