CONSOLIDATED WATER POWER COMPANY

General Offices P.O. Box 8050, Wisconsin Rapids, WI 54495-8050 A subsidiary of Verso Corporation

September 27, 2019

Secretary
Federal Energy Regulatory Commission
888 1st Street, N.E.
Washington, D.C. 20426

(VIA ELECTRONIC FILING)

Stevens Point Hydroelectric Project, FERC No. 2110 – Article 405, Exotic Species Biennial Monitoring Report – 2018/2019

Dear Secretary:

In accordance with the order approving the Exotic Species Control Plan, Consolidated Water Power Company (CWPCo) is filing the biennial monitoring report for 2018/2019.

CWPCo conducted monitoring during the summers of 2018 (vehicle during July 15th week and and boat July 17th) and 2019 (vehicle July 28th week and boat July August 1st) for the Project. Currently, there are twelve sites monitored, of which purple loosestrife was observed at 3 sites (3, 6, 11) in 2018/19, down from 5 sites in the 2016/17 period. No new sites have been identified since 2013. Overall, the total purple loosestrive plant counts indicate a slight downward trend when compared to previous biennial reports which is attributed to the heavy beetle activitiy impacts for sites 6 and 11.

This report provides a Google Earth based coordinate system for reporting the purple loosestrife locations which was initiated in the 2014/15 biennial report. CWPCo feels the Google Earth coordinate system is more universal for tracking the purple loosestrife colonies.

Administered 2018/19 biennial purple loosestrife control methods were:

- 1. For smaller colonies (less than 5 plants) without observed beetle activity removed plants to best extent possible and disposed of plants in landfill.
- 2. For colonies ranging from 6-50 plants with observed beetle activity either
 - a. removed flower tops as best as possible for landfill, leaving rest of plant for beetles to feed on and populate.
 - b. removed flower tops as best as possible for landfill, leaving rest of plant for beetles to feed on and populate. No raised beetle pots were applied in this biennial period for the Stevens Point project

No observances of curly-leaf pondweed or zebra mussels were noted. One observance for Eurasian water milfoil was located in the 1st Lake area (site #10, Google Earth coordinates 44 degrees, 34', 21" North and 89 degrees, 39', 35" West) with no change from the 2013-17 population observance. Current milfoil levels do not demonstrate any significant negative effects towards fish or wildlife populations with the Project.

CWPCo operating and maintenance personnel do informal monitor during routine activities and did not observe the presence of zebra mussels during the reporting period. The infomal monitoring includes activities such as hydro turbine repairs, trashrack intake cleaning, gate operations (April – November), safety buoy usage and dry, exposed shoreline observations.

CWPCo continues to provide information about invasive species (PUBL-WM-250-95) with the distribution of our recreational brochrures. The brochures are free to the public.

If there are any questions, please feel to contact us at 715-422-3927 or email tom.witt@versoco.com.

Sincerely,

CONSOLIDATED WATER POWER COMPANY

Thomas J. Witt

Thomas J. Witt Resources Manager

cc: File (Stevens Point, LG-90-30, Article 405)

Ms. Cheryl Laatsch, Wisconsin Department of Natural Resources, Madison, WI (email)

Mr. Nick Utrup, U.S. Fish & Wildlife Service, Minneapolis, MN (email)

Purple Loosestrife Monitoring Data - Years 2010 to 2019

<u>Table 1 – Purple Loosestrife Monitoring Site Data</u>

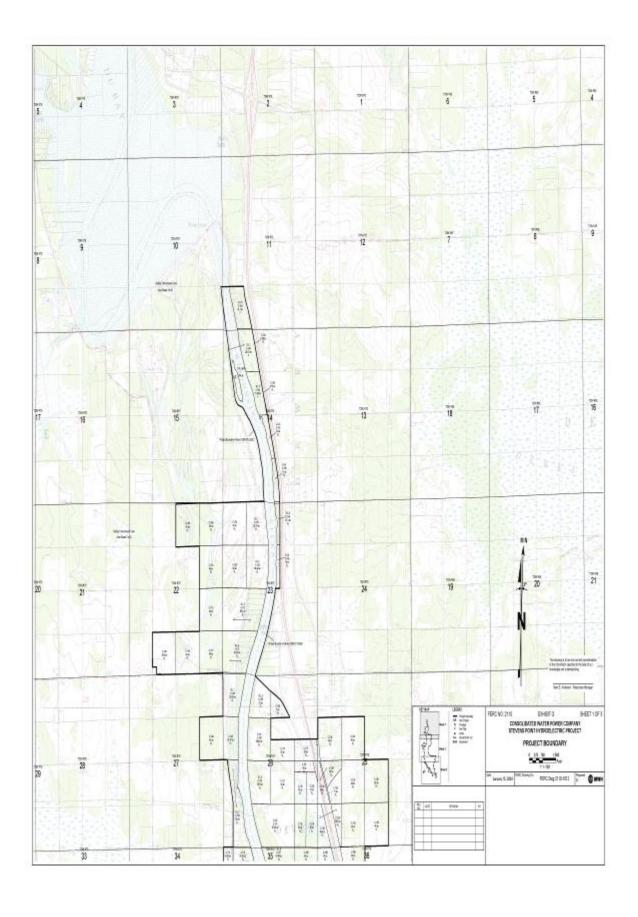
Stevens Point Hydroelectric Project – Purple Loosestrife Monitoring 2010 to 2019

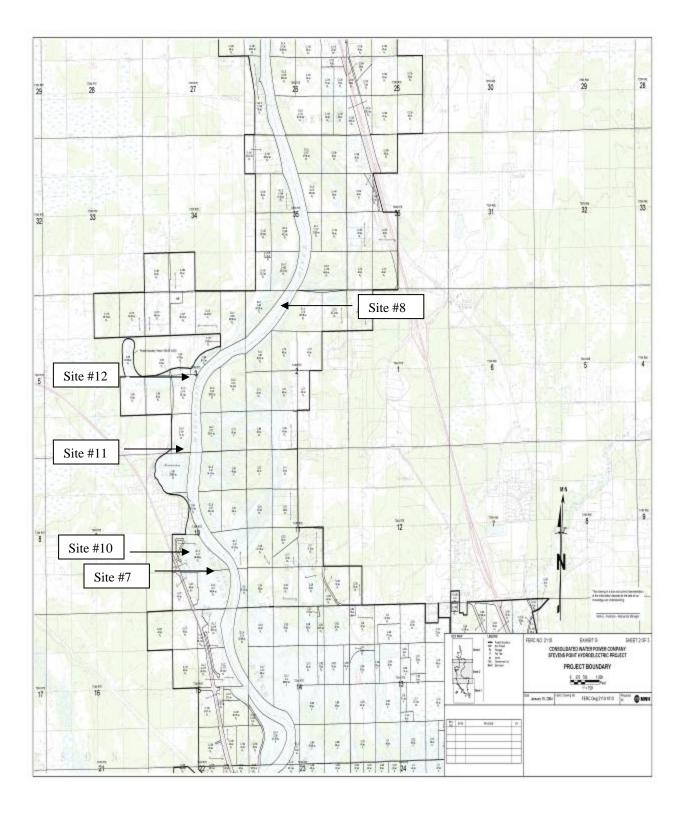
Site	Description	Google	Plt	Beetle	Chem	Action Taken
No		Earth GPS Coordinates (degrees)	Density	Activity	Applied	
1	Small island In center of main reservoir	Lat 44.548, Long -89.621	5 plts 3 plts None None None	Heavy Heavy	No No	2010 – removed flower tops, rest for beetles 2011 - removed flower tops, rest for beetles 2012/13 – no plants 2014/15 – no plants 2016/19 – no plants
2	Small island NW of main reservoir near main channel	Lat 44.545, Long -89.637	15 plts 12 plts 8 plts None None None	Heavy Heavy Heavy	No No No	2010 – removed flower tops, rest for beetles 2011 - removed flower tops, rest for beetles 2012 - removed flower tops, rest for beetles 2013 – no plants 2014/15 – no plants 2016/19 – no plants
3	Sand bar south of Site #2	Lat 44.544, Long -89.635	12 plts 9 plts 6 plts None None None 4 plts 3 plts	Heavy Heavy Heavy Heavy Heavy	No No No No	2010 – removed flower tops, rest for beetles 2011 - removed flower tops, rest for beetles 2012 - removed flower tops, rest for beetles 2013 – no plants 2014/15 – no plants 2016/17 – no plants 2018 – removed flower tops 2019 – removed flower tops
4	W. shoreline of main channel	Lat 44.559, Long -89.645	2 plts None None None None	None	No	2010 - removed plants 2011 - no plants 2012/13 - no plants 2014/15 - no plants 2016/19 – no plants

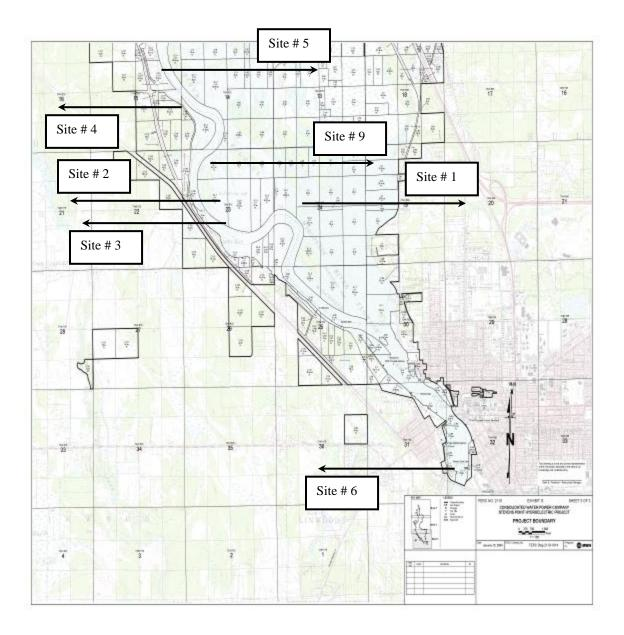
Site	Description	Google	Plt	Beetle	Chem	Action Taken
No		Earth GPS Coordinates (degrees)	Density	Activity	Applied	
5	Small island along W. shoreline & main channel	Lat 44.562, Long -89.650	30 plts	Heavy	No	2010 – removed flower tops, rest for beetles
			20 plts	Heavy	No	2011 - removed flower tops, rest for beetles
			13 plts	Heavy	No	2012 – removed flower tops, rest for beetles
			3 plts	Heavy	No	2013 - removed flower tops, rest for beetles
			1 plt None None	Heavy	No	2014 – removed plant 2015 – no plants 2016 – no plants
			3 plts None	Heavy	No	2016 – no plants 2017 – removed plants 2018/19 – no plants
6	Bedrock	Lat 44.515,	30 plts	Light	No	2010 - removed flower tops,
	below spillway W. side	Long -89.588	25 plts	Light	No	rest for beetles 2011 - removed flower tops, rest for beetles, 2 pots planted 2012 - removed flower tops, rest for beetles
			40 plts	Light	No	
			25 plts	Light	No	2013 - removed flower tops, rest for beetles, 3 pots planted
			23 plts	Light	No	2014 - removed flower tops, rest for beetles, 6 pots planted
			20 plts	Heavy	No	2015 – removed flower tops
			23 plts	Heavy	No	2016 – removed flower tops
			18 plts	Heavy	No	2017 – removed flower tops
			24 plts	Heavy	No	2018 – removed flower tops
			20 plts	Heavy	No	2019 – removed flower tops
7	Small island across from	Lat 44. 569, Long -89.657	4 plts	Medium	No	2010 – removed flower tops, rest for beetles
	old STH 10 recreation		2 plts	Medium	No	2011 - removed flower tops, rest for beetles
	site (CTH HH)		1 plt	Medium	No	2012 - removed flower tops, rest for beetles
	,		None			2013 – no plants
			None			2014/15 – no plants
			None			2016/19 – no plants
8	E. shoreline,	Lat 44.594, Long -89.645	1 plt	None	No	2010 – removed plant
	0.5 miles	Long -09.043	None			2011 – no plants
	downstream new STH 10		None None			2012/13 – no plants
	recreation		None None			2014/15 – no plants 2016/19 – no plants
	site		TAOHC			2010/17 no piants

Site	Description	Google	Plt	Beetle	Chem	Action Taken
No		Earth GPS Coordinates (degrees)	Density	Activity	Applied	
9	Island East of Martin Island Drive (upstream end)	Lat 44. 556, Long -89.644	2 plts None None	None		2013 – removed plants 2014/15 – no plants 2016/19 – no plants
10	1 st Lake area West shoreline area	Lat 44. 573, Long -89.661	2 plts 2 plts 2 plts None 3 plts 5 plts None	Medium Medium Light Medium	No No No No No	2012 - removed flower tops, rest for beetles 2013 – removed plants 2014 – removed plants 2015 – no plants 2016 – removed plants 2017 – removed plants 2018/19 – no plants
11	2 nd Lake east finger on side channel	Lat 44.581, Long -89.660	40 plts 6 plts 12 plts 8 plts 10 plts 7 plts 4 plts None	Light Light Heavy Heavy Heavy Heavy	No No No No No No No	2012 - removed flower tops, rest for beetles 2013 - removed flower tops, rest for beetles 2014 - removed flower tops, rest for beetles 2015 - removed flower tops, rest for beetles 2016 - removed flower tops, rest for beetles 2017 - removed flower tops, rest for beetles 2017 - removed flower tops, rest for beetles 2018 - removed flower tops 2019 - no plants
12	West shore slough above 2 nd Lake	Lat 44.591, Long-89.659	3 plts 2 plts 1 plt None	Heavy Heavy Heavy	No No No	2013 – removed flower tops, rest for beetles 2014 – removed flower tops, rest for beetles 2015 – removed plant 2016/19 – no plants

Notes: No chemical applications for 2010 - 2015. Beetle activity rating based on percentage of leaves with bee-bee holes from beetle feeding: light less than 15%, medium 15% to 30%, heavy greater than 30%.







20190927-5119 FERC PDF (Unofficial) 9/27/2019 1:01:18 PM
Document Content(s)
StPt2019Report.PDF1-8