

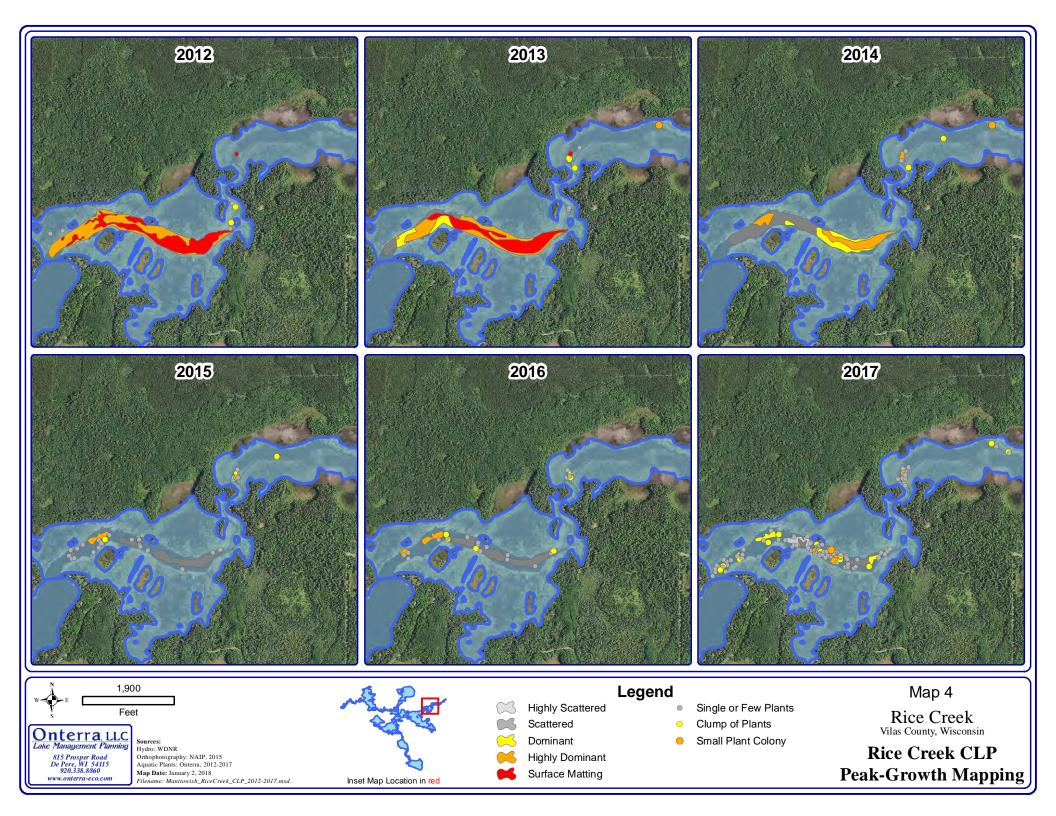
Map Date: January 2, 2018 Filename: Manitowish_RiceCreek_WildRice_2012-2017.mxd

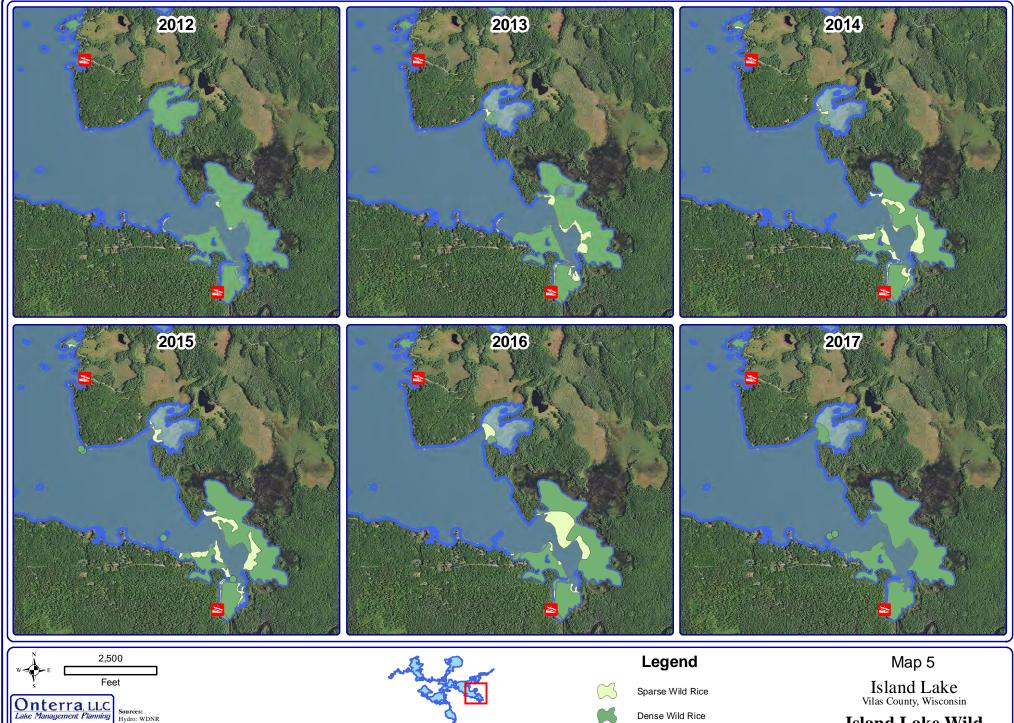
www.onterra-eco.com

Inset Map Location in red

S

Rice Communities





Island Lake Wild Rice Communities



815 Prosper Road De Pere, WI 54115 920.338.8860

www.onterra-eco.com

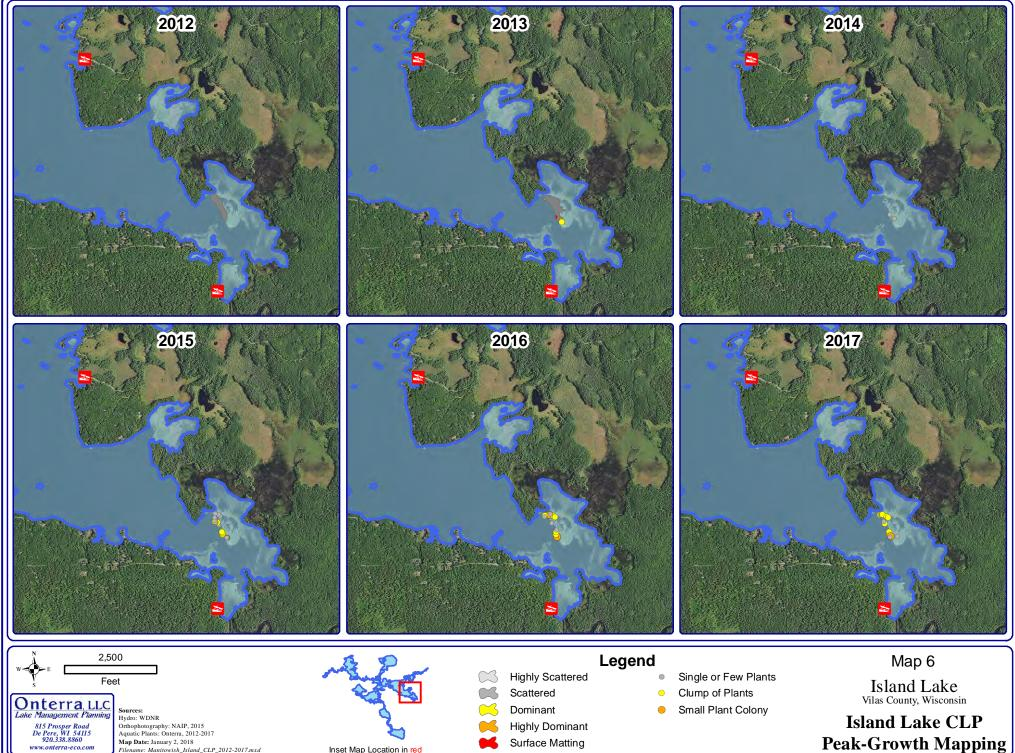
Orthophotography: NAIP, 2015 Aquatic Plants: Onterra, 2012-2017

Map Date: January 2, 2018 Filename: Manitowish_Island_WildRice_2012-2017.mxd



S

Adjacent Wetland Habitat



www.onterra-eco.com

Inset Map Location in red

Peak-Growth Mapping

