## 2012 STAGE 2 REMEDIAL ACTION PLAN UPDATE

for the

## LOWER MENOMINEE RIVER AREA OF CONCERN



December 30, 2012

Wisconsin Department of Natural Resources Office of the Great Lakes

Michigan Department of Environmental Quality Office of the Great Lakes

### 2012 Stage 2 Remedial Action Plan Update for the Lower Menominee River Area of Concern

### Compiled by:

Benjamin Uvaas, WDNR and Sharon Baker, MDEQ. With input and assistance from the Citizen's Advisory Committee:

Mark Erickson, Committee Co-chair Steve Zander, Committee Co-chair Gail Clark, M&M Great Lakes Sport Fishermen John Clark, M&M Great Lakes Sport Fishermen Jim Cox, Tyco Michael Cramer, City of Menominee Nancy Douglas, Menominee Business Development Corporation John Groleau, Fibrek Stephen Kellner, Northern Anglers Fishing Club Jon Kukuk, Nest Egg Marine Trygve Rhude, Chappee Rapids Audubon Society Keith West, UW-Marinette

and Technical Advisory Committee:

Jessica Mistak, MDNR Craig Albright, MDNR Joe Bohr, MDEQ Kendra Axness, WDNR Vic Pappas, WDNR Mike Donofrio, WDNR Tammie Paoli, WDNR Garret Schacht, WDNR Andrew Fayram, WDNR Donalea Dinsmore, WDNR Cheryl Bougie, WDNR Kristin Dufresne, WDNR John Huff, WDNR Nick Utrup, USFWS Betsy Galbraith, USFWS Steve Choy, USFWS Derek Strohl, BLM Greg Cleereman, Marinette County LWCD Rory Alsberg, North American Hydro Jeff Danko, CH2MHill Jon Gumtow, Stantec Ken Potrykus, Foth Chad Cook, UW-Extension

### **Cover Photo:**

A family enjoys the beach at Red Arrow Park, courtesy WDNR.

### Disclaimer

The Great Lakes Water Quality Agreement (GLWQA) is a non-regulatory agreement between the United States and Canada which describes the commitment of each country to restore and maintain the chemical, physical, and biological integrity of the Waters of the Great Lakes and their intention to prevent further pollution and degradation of the Great Lakes Basin Ecosystem (GLWQA Protocol, 2012). The actions identified in this document are needed to meet beneficial use impairment (BUI) removal targets leading to the delisting of the Lower Menominee Area of Concern. These actions are not subject to enforcement or regulatory actions. Implementation of the recommendations described within should result in water quality and habitat benefits.

The actions identified in this 2012 Stage 2 Remedial Action Plan Update do not constitute a list of preapproved projects, nor is it a list of projects simply related to BUIs or generally to improve the environment. Actions identified in this document are directly related to removing a BUI and are needed to delist the Area of Concern.

### Acknowledgments

We, the Wisconsin Department of Natural Resources and the Michigan Department of Environmental Quality, would like to acknowledge the many contributions of members of the Lower Menominee River Area of Concern (AOC) Citizen's Advisory Committee (CAC) and Technical Advisory Committee (TAC) in the development of this 2012 Stage 2 Remedial Action Plan (RAP) Update, development of the Fish and Wildlife Population and Habitat Management Plan, previous RAPs, and development of public outreach materials and activities. CAC and TAC collaboration with state and federal agencies has resulted in materials and activities which reflect local issues and concerns.

### EXECUTIVE SUMMARY

The Wisconsin Department of Natural Resources (WDNR) and the Michigan Department of Environmental Quality (MDEQ) share oversight of the Lower Menominee River Area of Concern (AOC). The 1990 Lower Menominee River Remedial Action Plan (RAP) and the 1996 Lower Menominee River RAP Update describe the historical activities that led to AOC designation, identify the beneficial use impairments (BUIs) for the AOC, summarize the status of those impairments, and offer recommendations for meeting environmental cleanup goals. The 2011 Lower Menominee River Stage 2 RAP outlines a strategic plan for the removal of remaining BUIs, and is the primary tool needed to delist the AOC. The purpose of the 2012 Stage 2 Lower Menominee River RAP Update is to document progress made for the remaining BUIs since the 2011 Stage 2 RAP and their current status. Please review the 1990 and 1996 RAP documents and 2011 Stage 2 RAP for more information.

Six of the potential fourteen BUIs were identified in the Lower Menominee River when it was designated an AOC. Significant upgrades to the City of Marinette's and City of Menominee's wastewater treatment plants have resulted in removal of the "restrictions on recreational contact" impairment, leaving only five impairments to be addressed (WDNR, MDEQ, 2011). Remaining impairments include: restrictions on dredging, degradation of benthos, restrictions on fish consumption, degradation of fish and wildlife populations, and loss of fish and wildlife habitat. Most of the impairments are influenced by the presence of contaminated sediment (Table 1). Arsenic, paint sludge, and coal tar, have been identified as the three most significant contaminants, although other more minor sediment contaminants exist. Log driving, urbanization, invasive species, habitat fragmentation, and stormwater discharges also contribute to the impairments. The cause(s) of the restrictions on fish consumption BUI is currently under investigation.

Much progress has been made toward restoring the Lower Menominee River AOC relating to contaminated sediment. Paint sludge remediation was completed in 1995 by the Lloyd Flanders Furniture Company through Michigan Act 307 authority (WDNR, MDNR 1996). Remediation of the Ansul arsenic contaminated sediment site is underway. Ansul must finish work by November, 2013, to conform with the Administrative Order on Consent (USEPA, 2007). Remediation of the Wisconsin Public Service Corporation (WPSC) coal tar site is underway, and will likely be completed by early 2013. The City of Marinette and WDNR have entered into a cost share agreement to remove legacy contaminated sediment from Menekaunee Harbor. However, work is yet to begin due to inadequate funding related to unforeseen costs. The semi-permeable membrane device (SPMD) study was completed in 2012, detecting some net uptake of PCBs just downstream of the Menominee Dam, and narrowing the search for potential sources of the restrictions on fish consumption.

To remove all impairments, activities beyond the remediation of contaminated sediment sites are also required. State agencies working with the Citizen's and Technical Advisory Committees have drafted the *Fish and Wildlife Population and Habitat Management and Restoration Plan*. This plan is the principal document needed to guide the removal of the "degradation of fish and wildlife populations" and "loss of fish and wildlife habitat" impairments. Construction has begun on phases one and two of the fish passage project.

Significant milestones likely to be reached in 2013 include: completion of sediment remediation at the Ansul arsenic and WPSC coal tar sites; obtaining results from sediment characterization

in the Lower Scott Flowage; completion of phases one and two of the fish passage project; and recommendations from the Fish Consumption Advisory Assessment and Fish Data Roundup activities.

# TABLE OF CONTENTS

CREDITS	i
ACKNOWLEDGMENTS	ii
EXECUTIVE SUMMARY	iii
TABLE OF CONTENTS	v
DEFINITIONS	viii
PURPOSE STATEMENT	10
INTRODUCTION	11
RECENT PROGRESS	14
Ansul Arsenic Site	
WPSC Coal Tar	-
North American Hydro Dam Relicensing & Sturgeon Passage	
Green Island	
Menekaunee Harbor	
Semi-Permeable Membrane Device Study	
STAKEHOLDER ENGAGEMENT	20
BENEFICIAL USE IMPAIRMENT UPDATES	22
RESTRICTIONS ON DREDGING ACTIVITIES	23
RESTRICTIONS ON FISH CONSUMPTION	
DEGRADATION OF BENTHOS	
DEGRADATION OF FISH AND WILDLIFE POPULATIONS & LOSS OF FISH AND \ HABITAT	
RESTRICTIONS ON RECREATIONAL CONTACT (BEACH CLOSINGS)	-
SUMMARY AND CONCLUSIONS	
REFERENCES	35
APPENDICES	38

### **List of Figures**

Figure A.	Lower Menominee River Area of Concern (AOC) as delineated by USEPA	1
Figure B.	Segment Map of the Lower Menominee River Area of Concern	2
Figure C.	Menominee River Watershed including tributaries and dams as they pertain to	
-	the Fish Passage Project	3
Figure D.	Ansul Site, locations of upland soil remedies	4
Figure E.	Ansul Site, sediment arsenic concentrations in shallow "soft sediment"	5
Figure F.	Ansul Site, sediment arsenic concentrations in deeper "semi-consolidated	
-	sediment"	6
Figure G.	Map of the Menominee River showing SPMD sampling sites	7
Figure H.	WPSC Site, upland and river portions of the coal tar remediation site	8
Figure I.	WPSC Site, location of the NAPL (area 1) and PAH (areas 2 & 3) coal tar	
-	contamination	9

### **List of Tables**

Table 1.	Sources of Beneficial Use Impairments for the Lower Menominee River AOC	.13
Table 2.	Lower Menominee River Beneficial Use Impairment Status Summary	.18
Table 3.	Summary of Relevant Environmental Studies	.19
Table 4.	Summary of Community Outreach Activities	.21

## **List of Appendices**

Appendix A Lower Menorminee River AOC beneficial Ose impairment macking Math	Appendix A	Lower Menominee River AOC Beneficial Use Impairment Tracking Matrix
--	------------	---

- Appendix B Letter of Support for the 2012 Stage 2 RAP Update from the Lower Menominee River Citizen's Advisory Committee
- Appendix C Updated Goals, Objectives, and Activities Table from the Lower Menominee River AOC Fish and Wildlife Population and Habitat Management and Restoration Plan

List of Acro	nyms
AOC	Area of Concern
BUI	Beneficial use impairment
CAC	Citizen's Advisory Committee
CSO	Combined sewer overflow
FERC	Federal Energy Regulatory Commission
GLNPO	Great Lakes National Program Office
GLRI	Great Lakes Restoration Initiative
GLWQA	Great Lakes Water Quality Agreement
LaMP	Lakewide Management Plan
MDCH	Michigan Department of Community Health
MDEQ	Michigan Department of Environmental Quality
MDNR	Michigan Department of Natural Resources
NAH	North American Hydro
NAPL	non-aqueous phase liquid
NOAA	National Oceanic and Atmospheric Administration
NTCRA	Non-time critical removal action
PAH	Polycyclic Aromatic Hydrocarbon
PCB	Polychlorinated Biphenyls
ppm	Parts per million
RAP	Remedial Action Plan
SPMD	Semi-permeable membrane device
TAC	Technical Advisory Committee
USEPA	U.S. Environmental Protection Agency
USGS	U.S. Geological Survey
WDNR	Wisconsin Department of Natural Resources
WPSC	Wisconsin Public Service Corporation

### DEFINITIONS

<u>Acceptable Species List</u>- Selected from species found to be dominant in at least one natural area surveyed during the riparian vegetation survey in 2011. Acceptable species include all native and several naturalized species. Several species found on this list are considered only moderately beneficial to the ecosystem; therefore this list is titled "acceptable" instead of "desirable".

<u>Area of Concern (AOC)</u>- Defined by Annex 2 of the 1987 Protocol to the U.S.-Canada Great Lakes Water Quality Agreement (GLWQA) as "geographic areas that fail to meet the general or specific objectives of the Agreement where such failure has caused or is likely to cause impairment of beneficial use or of the area's ability to support aquatic life." These areas are or were the "most contaminated" areas of the Great Lakes, and the purpose of the AOC program is to bring these areas to a point at which they are not environmentally degraded more than other comparable areas of the Great Lakes. When that point has been reached, the AOC can be removed from the list of AOCs in the Annex, or "delisted." The GLWQA can be found at: <u>http://www.ijc.org/rel/agree/quality.html</u>

<u>Beneficial Use Impairment (BUI)</u>- Defined by the Great Lakes Water Quality Agreement as a reduction in the chemical, physical, or biological integrity of the waters of the Great Lakes sufficient to cause impairment to designated use. The Menominee AOC has five BUIs remaining including: restrictions on fish and wildlife consumption; restrictions on dredging activities; degradation of benthos; degradation of fish and wildlife populations; and loss of fish and wildlife habitat.

Beneficial use(s) are ways that a water body can improve the quality of life for people or for fish and wildlife. For example, supplying drinking water and providing habitat for fish and wildlife are both beneficial uses of a water body. If a beneficial use is suppressed or unavailable due to environmental problems, like restrictions on dredging, then that beneficial use is considered impaired. The International Joint Commission provided a list of 14 possible beneficial use impairments in the 1987 amendments to the Great Lakes Water Quality Agreement.

<u>Delisting Target</u>- Specific goals and objectives established to track restoration progress of beneficial use impairments. Once targets have been met, the beneficial use is no longer considered impaired. Targets should be locally derived. Working with the Lower Menominee AOC Citizen's Advisory Committee, delisting targets were developed in partnership with the WDNR and the MDEQ. Wisconsin and Michigan use different criteria when assessing BUIs. The agencies and CAC agreed to implement the most restrictive criteria from either state when developing the Menominee AOC specific delisting targets.

<u>Goal</u>- Goals are broad ideas that may take a long time to achieve. They usually don't change significantly over the life of a project. An example goal statement is, "*Nesting populations of a diverse array of wetland-dependent and riparian-associated birds are consistently present within the AOC*." The delisting targets for the impairments may also be considered the goal statements (in some cases they may be objectives).

<u>Lakewide Management Plan (LaMP)</u>- A Lakewide Management Plan, or "LaMP", is a plan of action to assess, restore, protect and monitor the ecosystem health of a Great Lake. It is used to coordinate the work of all the government, tribal, and non-government partners working to

improve the Lake's ecosystem. A public consultation process is used to ensure that the LaMP is addressing the public's concerns.

<u>Natural Areas</u>- An area that currently has value as fish and wildlife habitat or has the potential to be restored so that it has value as fish and wildlife habitat. Natural areas can be publically or privately held, and can include wetlands or riparian lands within the AOC. Natural areas are not necessarily formally designated State Natural Areas.

<u>Objective</u>- Objectives are the detailed and quantitative activities that are needed in order to meet goals. Objectives are normally accomplished in less time than goals. They are important because they provide a means of measuring progress toward plan implementation. Objectives should be SMART: <u>Specific</u>, <u>Measurable</u>, <u>Achievable</u>, <u>Realistic</u>, <u>Time-constrained</u>.

<u>Polychlorinated Biphenyls (PCBs)</u>- A group of more than 200 compounds, PCBs have been manufactured since 1929 for uses including electrical insulation, hydraulics, fluorescent lights, and carbonless paper to name a few. In 1979, PCBs were banned because of their persistence in the environment and tendency to magnify up the food chain. They have been linked to reproductive problems in wildlife and are suspected of causing developmental problems in human infants.

<u>Polycyclic Aromatic Hydrocarbons (PAHs)</u>- Chemicals commonly associated with oils, greases, and other components derived from petroleum. Some PAH compounds have been identified as cancer or mutation causing.

<u>Ponar Dredge Sampler</u>- A device used to sample sediments from deep flowing waters which essentially takes a bite out of the surficial sediments. These sediments can be analyzed for chemical composition, sediment consistency, particle size distribution, and benthic organisms.

<u>Project</u>- Also referred to as activity. As defined for this document, a project is a specific activity that has been defined with enough detail to understand who will do the work, how it will be done, and where it will be done. The end result of the activity should be visible and concrete. One or more projects may be identified as needed to meet the goals and objectives for the impairments, or an activity might impact more than one BUI. With this definition, "Coordinating with partners to make sure data is consistently collected and used" would not be a project. However, "XY Agency will host a data symposium and write a set of standards for data collection and analysis for the AOC." would be a project.

<u>Protected</u>- A parcel may be considered "protected" by any agreement, ordinance, easement, or management plan which significantly limits the degradation of that parcel's value as fish or wildlife habitat for an approved length of time.

<u>Semi-Permeable Membrane Device (SPMD)</u>- SPMDs are used as passive bio-accumulators in aquatic, sediment, and air environments to measure trace concentrations of organic lipophilic (mixing more easily with oils than water) environmental contaminants like PCBs, PAHs, and organochlorine pesticides when placed in the water column. An SPMD is composed of "lay flat," low-density polyethylene tubing containing a thin film of a pure, high-molecular weight lipid (triolein). The tubing allows for selective diffusion of hydrophobic (water hating) organic chemicals into the lipid (Huckins et al., 1993). The gel matrix is extracted from the tubing and analyzed for contaminants. Because SPMDs bio-accumulate contaminants, they are a cheaper and simpler way to sample water-borne contaminants than the traditional caged fish study to meet sampling needs. Testing has shown that the SPMD's contaminant accumulation

concentrations track similarly to those concentrations found in caged fish. The advantage of using SPMDs is that they cannot metabolize the sequestered (absorbed) compounds, are site specific to where they were suspended, easy to extract, do not need to eat, and the "test subject" will not overdose and die from the contaminants present.

<u>Undesirable Species List</u>- Used for the riparian vegetation survey. Selected from species found to be dominant in at least one natural area surveyed during the riparian vegetation survey in 2011. Undesirable species include non-native and invasive species. Several species are considered prohibited or restricted species according to Wisconsin State Statute NR 40. Management activities will reduce populations of these species in protected natural areas to meet restoration objectives.



Figure A. Lower Menominee River Area of Concern (AOC) as delineated by USEPA. Green Island, which was included in the AOC in the 1996 RAP, is not visible on this map, and is located approximately 5 miles east from Seagull Bar.



Figure B. Segment Map of the Lower Menominee River Area of Concern. Green Island, seen in the map inlay, has not been assigned a segment number.

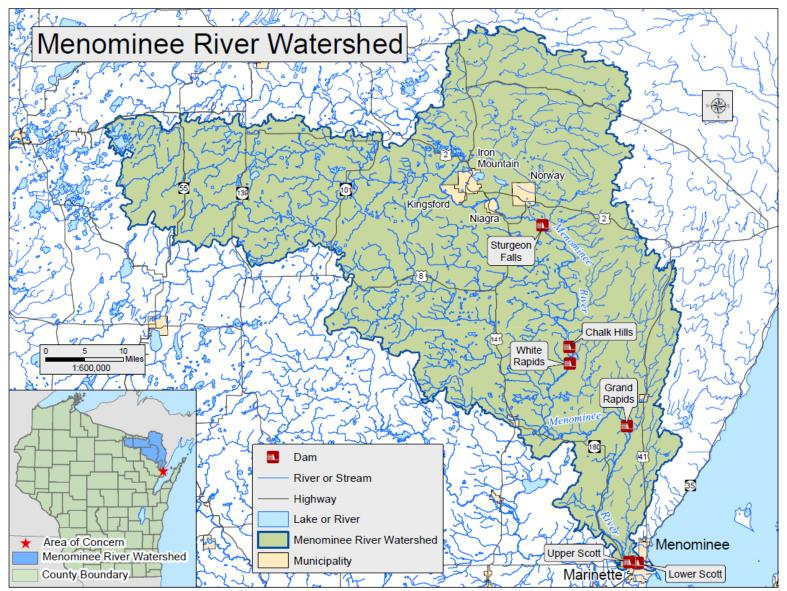


Figure C. Menominee River Watershed including tributaries and dams as they pertain to the Fish Passage Project. The Upper and Lower Scott Dams are commonly referred to as the Park Mill Dam and Menominee or Bridge Street Dams respectively.

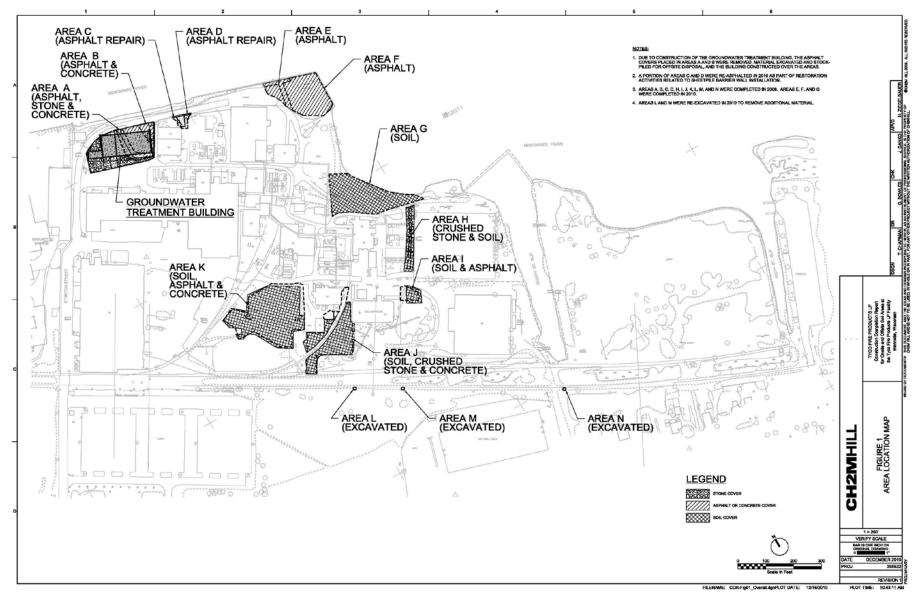
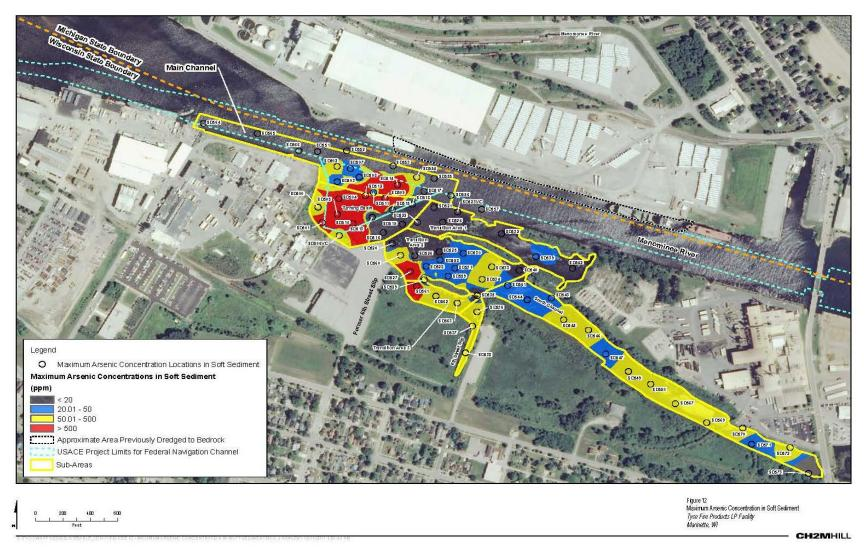
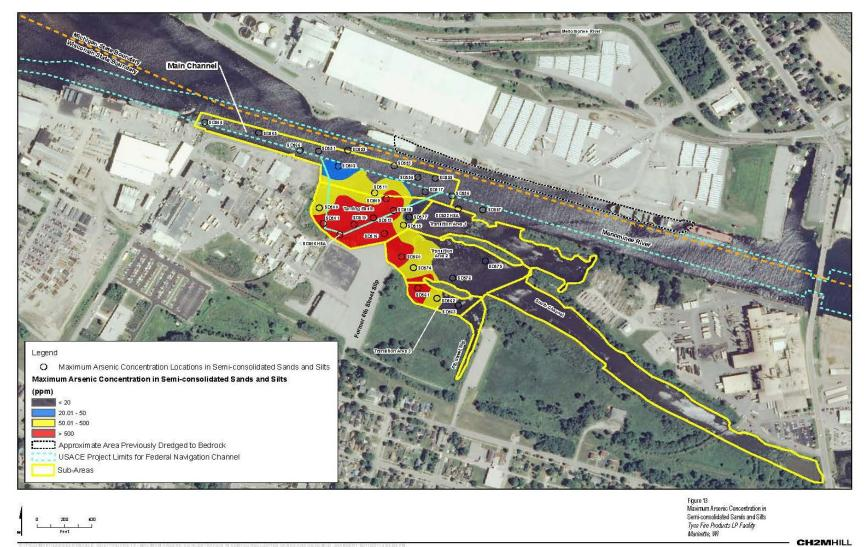


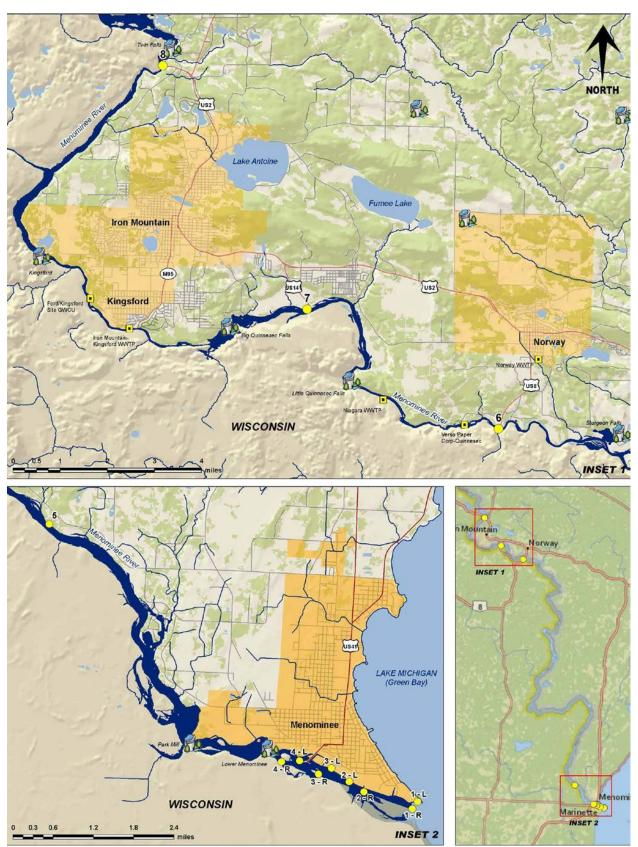
Figure D. Ansul Site, locations of upland soil remedies.



**Figure E.** Ansul Site, sediment arsenic concentrations in shallow "soft sediment." Numbers correspond to sample identification numbers, arsenic concentrations in parts per million located on the legend. Rationale behind displayed contours: 0-20 ppm considered safe and no action is required, 20.01-50 ppm monitored natural recovery is required to a value <20 ppm by 11/01/2023, 50.01-500 ppm must be removed and properly disposed of, >500 ppm considered hazardous waste and must be removed and properly disposed of.



**Figure F.** Ansul Site, sediment arsenic concentrations in deeper "semi-consolidated sediment." Numbers correspond to sample identification numbers, arsenic concentrations in parts per million located on the legend. Rationale behind displayed contours: 0-20 ppm considered safe and no action is required, 20.01-50 ppm monitored natural recovery is required to a value <20 ppm by 11/01/2023, 50.01-500 ppm must be removed and properly disposed of, >500 ppm considered hazardous waste and must be removed and properly disposed of.



**Figure G.** Map of the Menominee River showing SPMD sampling sites in the vicinity of Iron Mountain, MI (Inset 1) and Menominee, MI/Marinette, WI (Inset 2) in 2011.

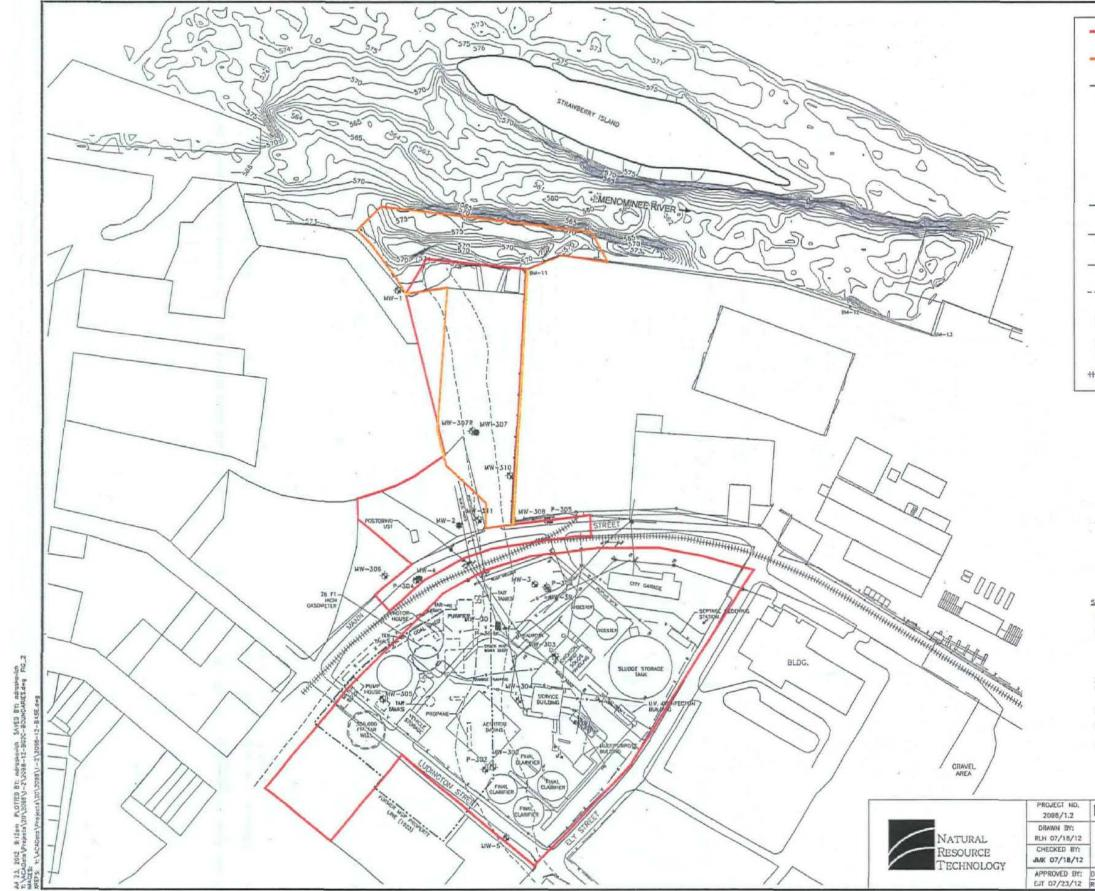


Figure H. WPSC Site, upland and river portions of the Wisconsin Public Service Corporation former manufactured gas plant (MGP) and coal tar remediation site.

	UPLAND PORTION OF THE SITE	
	RIVER PORTION OF THE SITE	
	PROPERTY BOUNDARY	
₩w-s	MONITORING WELL	
∲-302	PIEZOMETER	
₩ <sup>MW-2</sup>	ABANDONED MONITORING WELL	
	GAS LINE	
-w	WATER LINE	
- E	ELECTRICAL LINE	
	FORMER SLOUGH	
	FORMER MGP STRUCTURE	
	EXISTING STRUCTURE	
+HHHHHH	RAILROAD	

SCALE IN FEET

#### SOURCE NOTES:

- SOURCE NOTES:
   THIS DRAWING WAS DEVELOPED FROM A MAP BY THE CITY OF MARINERTE.
   PORTIONS OF THE DRAWING ARE FROM A DIGITAL FILE FROM STS CONSULTANTS, LTD, CONSULTING ENGINEERS, OREEN BAY, WISCONSIN, PROJECT NUMBER 26036, REVISED JANUART 2001. HYDROGIMAPHIC SURVEY OF RNER WAS PERFORMED BY AYNES AND ASSOCIATES ON JULY 24-25, 2001. VERICAL CONTROL IS U.S.G.S. DATUM, BUILDING AND STREET LOCATIONS NORTH OF RALIRGAO TRACKS WERE SUPPLED BY MARKETTE MARINE CORFORATION.
   PORTIONS OF THIS DRAWING ARE FROM HYDRO-SLARCH DRAWING.
   EXISTING STRUCTURES AND UTILITES FROM AND NYE ENDINEERS/ARCHITECTS, ORADING PLAN, DIGITAL FILE 7m/755c06.DWG, RECORD DRAWING REVESIONS 2/72/90.
   WELL LOCATIONS FROM A SURVEY BY WPSC DATED OCTOBER 8. 2003, REVISED OCTOBER 31, 2003.
   BRICK INTERCEPTOR SEWER REPLACEMENT TAKEN FROM DRAWING BY AYRES ASSOCIATES, GREEN BAY, WISCONSIN, JOB NO, 18-0189.10, DRAWING NO, PLO, DIO, SHEET NO. 7, OARTED 3/14/03.
   MONITORING WELLS WW-2R, MW-3CR INSTALLED UNE 2004, SURVEYED BY WPSC IN JANUARY 2005. (NGVD88, MARINETTE COUNTY COORDINATES).

FORMER MGP PROPERTY AND SITE BOU	INDARIES
NTC SEDIMENT REMOVAL ACTION EE, FORMER MARINETTE MGP SITE WISCONSIN PUBLIC SERVICE CORPORA MARINETTE, WISCONSIN	
DRAWING NO: 2098-12-B02C-BOUNDARIES	FIGURE NO.
REFERENCE: -	1.4-1

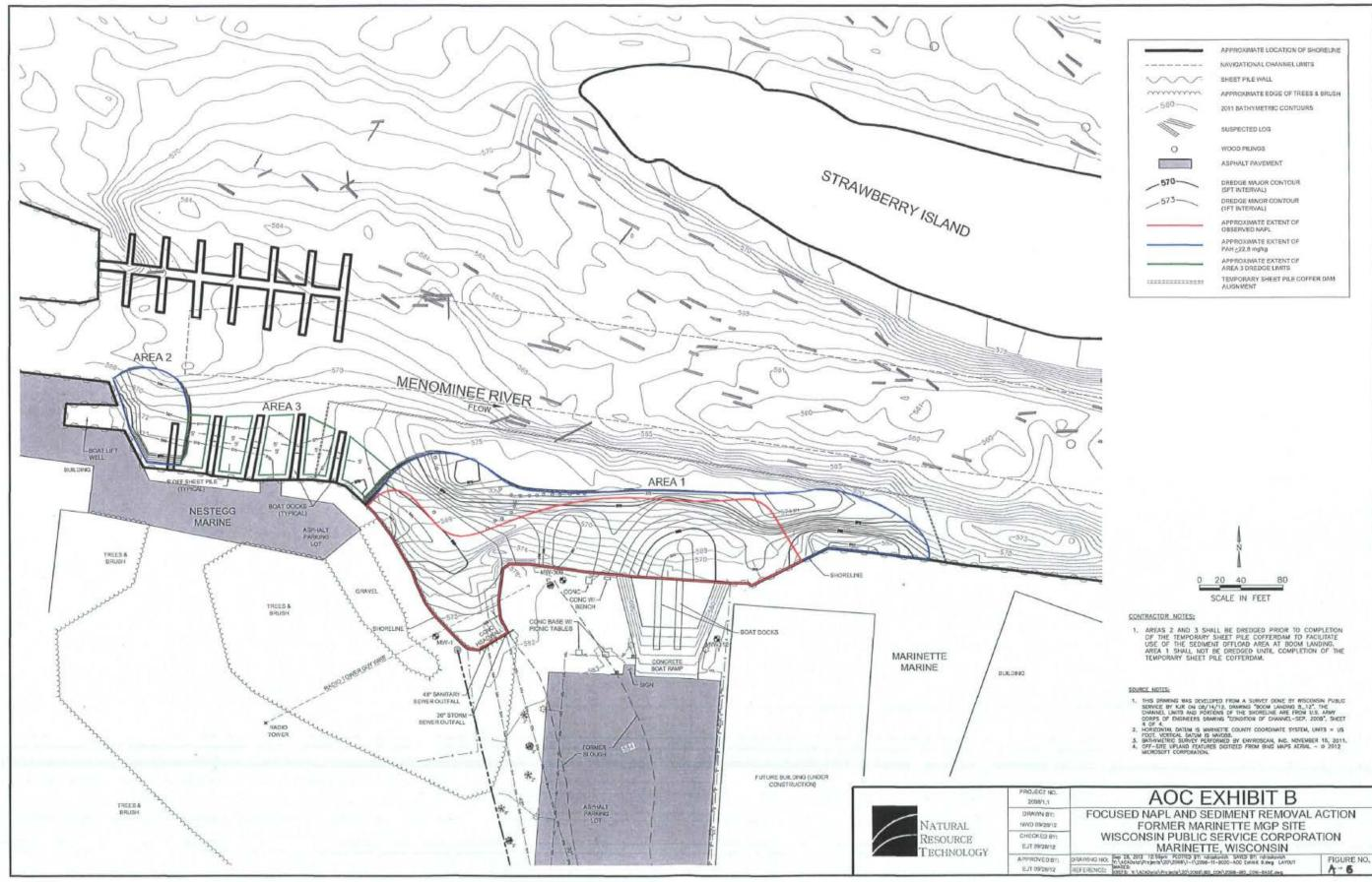


Figure I. WPSC Site, location of the NAPL (area 1) and PAH (areas 2 & 3) coal tar contamination. Also note steel sheet pile cofferdam to be installed prior to excavation of NAPL laden sediment.

### PURPOSE STATEMENT

The Stage 2 Remedial Action Plan (RAP) documents the status of each beneficial use impairment (BUI) within the Lower Menominee River Area of Concern (AOC) and provides a strategic plan for their removal. The purpose of the *2012 Stage 2 Lower Menominee River RAP Update* is to document progress made for the remaining BUIs since the 2011 Stage 2 RAP and the current status of the five remaining BUIs. The 2012 Stage 2 RAP Update includes scientific studies, progress reports for cleanup sites, and monitoring documents to track the restoration progress of each impairment through December 1, 2012. Progress will be assessed based on the Lower Menominee River AOC BUI Restoration Targets established by Wisconsin and Michigan with participation of the Citizen's Advisory Committee in December, 2008 (WDNR-MDEQ, 2008). The projects needed to remove BUIs were recommended by members of the Lower Menominee River AOC Citizen's and Technical Advisory Committees.

Stage 2 RAPs are tools for concisely documenting and communicating progress to partners and stakeholders, and identifying specific actions that are necessary for removing BUIs and ultimately delisting the AOC. "Actions" may include on-the-ground restoration projects, monitoring and assessment projects, placing habitat protections such as conservation easements, and stakeholder engagement processes. The Stage 2 RAP will be updated as needed to incorporate new information that may become available.

### INTRODUCTION

The Wisconsin Department of Natural Resources (WDNR) and the Michigan Department of Environmental Quality (MDEQ) share oversight of the Lower Menominee River Area of Concern (AOC). The 1990 Lower Menominee River Remedial Action Plan (RAP) and the 1996 Lower Menominee River RAP Update describe the historical activities that led to AOC designation, identify the beneficial use impairments (BUIs) for the AOC, summarize the status of those impairments, and offer recommendations for meeting environmental cleanup goals. The 2011 Lower Menominee River Stage 2 RAP outlines a strategic plan for the removal of remaining BUIs, and is the primary tool needed to delist the AOC. The purpose of the 2012 Stage 2 Lower Menominee River RAP Update is to document progress made for the remaining BUIs since the 2011 Stage 2 RAP and their current status.

Six of the potential fourteen BUIs were identified in the Lower Menominee River when it was designated an AOC. Significant upgrades to the City of Marinette's and City of Menominee's wastewater treatment plants have resulted in removal of the "restrictions on recreational contact" impairment, leaving only five impairments to be addressed (WDNR, MDEQ, 2011). Remaining impairments include: restrictions on dredging, degradation of benthos, restrictions on fish consumption, degradation of fish and wildlife populations, and loss of fish and wildlife habitat. Most of the impairments are influenced by the presence of contaminated sediment (Table 1). Arsenic, paint sludge, and coal tar, have been identified as the three most significant contaminants, although other more minor sediment contaminants exist. Log driving, urbanization, invasive species, habitat fragmentation, and stormwater discharges also contribute to the impairments. The cause(s) of the restrictions on fish consumption BUI is currently under investigation.

Areas of Concern are severely degraded geographic areas within the Great Lakes. These areas, 43 within the Great Lakes region, were designated as AOCs primarily due to contamination of river and harbor sediments by toxic pollutants (sometimes referred to as "legacy" pollutants due to the historical industrial development that often was the source of the pollution). Cleaning up these severely degraded areas is a first step toward restoring the chemical, physical, and biological integrity of the lakes as required by the Great Lakes Water Quality Agreement (GLWQA). When AOCs have been cleaned up to the point where they are not more degraded than other comparable non-AOC areas, they are "delisted" or considered restored from the perspective of the AOC program. Former AOCs are then considered to be part of the Lakewide Management Plan (LaMP) program, a "whole lake" program that is also set forth in the GLWQA. The Agreement provides the framework for the U.S. and Canada to work together to restore the chemical, physical, and biological, and biological integrity of the framework for the U.S.

The Lower Menominee River AOC includes the lower three miles of the river from the Upper Scott Dam (Park Mill Dam) to the river's mouth (Figure A). The AOC Boundary extends north of the river mouth to John Henes Park and south of the river mouth past Seagull Bar along Green Bay. Green Island in Green Bay is part of the AOC because of its strong habitat value and biological link to Seagull Bar State Natural Area. There are six islands in the river within the AOC boundary. All of the islands are within the State of Wisconsin's territory. The AOC includes portions of Marinette County in Wisconsin and Menominee County in Michigan (WDNR, MDNR, and MDEQ, 1990 and 1996). Figure A shows the AOC boundaries, Figure B shows the AOC segments, and Figure C shows the entire Menominee River watershed. Prior to combined sewer separation and wastewater treatment plant upgrades, the Menominee River received high loads of bacteria during combined sewer overflow (CSO) events (WDNR, MDNR, 1990). These CSO related bacteria loads led to the "restrictions on recreational contact" (beach closings) BUI. An extensive wetland complex near the mouth of the river was destroyed by log driving activities in the 1800s. Afterwards, wetlands and nearshore areas surrounding the mouth of the River were filled for industrial expansion, and the shorelines hardened to prevent erosion or providing cargo vessel docking facilities. Remaining quality habitat and wetlands are threatened by encroaching invasive plants and access to spawning and juvenile habitat for potamodromous fish like lake sturgeon has been severely limited due to the lack of a safe passage beyond several dams (Figure C). The loss of historic wetlands has contributed to the "degradation of fish and wildlife populations" and the "loss of fish and wildlife habitat" impairment. There are additional unidentified toxic sources within or upstream of the AOC, as elevated levels of polychlorinated biphenyls (PCBs) and mercury can be detected in fish with no access to Lake Michigan (MDCH, 2011). Unidentified toxic sources within the AOC result in the "restrictions on fish consumption" impairment.

Much progress has been made toward restoring the Lower Menominee River AOC in 2012, including:

- Remediation of the Ansul Arsenic site began in July
- Remediation of the Wisconsin Public Service Corporation (WPSC) Coal Tar site began in October
- Federal Energy Regulatory Commission (FERC) required studies are underway by North American Hydro Holdings Incorporated (NAH)
- Unforeseen project costs have delayed the removal of contaminated sediment from Menekaunee Harbor
- MDEQ completed the semi-permeable membrane device study

Further information on the progress made towards restoring the Lower Menominee River AOC is in the "RECENT PROGRESS" section.

Χ

Х

Х

Х

Х

Benthos

and Wildlife

Populations

Loss of Fish and Wildlife Habitat

Restrictions on Recreational Contact

**Degradation of Fish** 

Beneficial Use Impairments	Contaminated Sediments	Combined Sewer Overflow	Loss of Historic Wetlands	Loss of Historic Submerged Aquatic	Loss of Historic Emergent Aquatic Vegetation	Unidentified Toxic Sources	Loss of Shoreline Habitat
Restrictions on Dredging Activities	x						
Restrictions on Fish Consumption						X	
Degradation of							

 Table 1: Sources of Beneficial Use Impairments for the Lower Menominee River AOC.

There are likely additional unidentified toxic sources within or upstream of the AOC, as elevated levels of PCBs and mercury can be detected in fish upstream of the Lower Scott Dam. These sources are probably contaminated sediment. Lost historic wetlands include emergent, submergent, and riparian varieties. Also note that the "restrictions on recreational contact" BUI was removed in 2011 (WDNR, MDEQ, 2011).

Х

Х

Х

Х

Х

Х

Х

### **RECENT PROGRESS**

The current status of the AOC is strongly influenced by progress made since the 1996 RAP update, and the significant progress made since the 2011 Stage 2 RAP. In particular, the progress made removing contaminated sediment was noteworthy. The status of each impairment is briefly summarized in Table 2, and Table 3 contains a summary of studies relevant to BUI status. For a more thorough status of each impairment see Appendix A and Appendix C. Progress on specific areas of interest is described below.

### Ansul Arsenic Site

Ansul is currently in the process of implementing a U.S. Environmental Protection Agency (USEPA) approved work plan to remediate contaminated sediment. In September of 2009 Ansul Incorporated, owned by Tyco International, signed an Administrative Order on Consent with USEPA to complete the following actions (USEPA, 2007). Many remedial activities have been completed by Ansul, see the 2011 Stage 2 RAP for recent history.

- Construct and maintain an impermeable below-ground barrier wall to control the flow of groundwater to the maximum extent practicable (Figure D).
- Cap surface soils on-site with arsenic concentrations equal to or above 32 parts per million (ppm) (Figure D).
- Remove surface soils near the railroads tracks with arsenic concentrations equal to or above 16 ppm (Figure D).
- Collect and treat shallow groundwater on-site. Utilize trees cultivated for high rates of evapotranspiration to further suppress the water table. Conduct a technical review of the latest science for treating groundwater containing large quantities of arsenic every five years.
- Remove and properly dispose of all Menominee River soft sediments with arsenic concentrations equal to or greater than 50 ppm (Figure E).
- Remove and properly dispose of all Menominee River semi-consolidated silts and clays with arsenic concentrations equal to or greater than 50 ppm (Figure F) or, if removal is technically or economically impractical, provide an alternative to removal that protects human health and the environment, is legally implementable, and achieves arsenic concentrations of 20 ppm or less by November 1, 2023.
- Monitor remaining sediments natural recovery to a concentration of 20 ppm or less arsenic by November 1, 2023.

There is no in situ capping provision in the approved remedy. Soft and semi-consolidated sediment containing total arsenic concentrations greater than or equal to 50 ppm will be mechanically dredged using an environmental clamshell bucket and stabilized onsite (CH2MHILL, 2012). The stabilization process will reduce the concentration of leachable arsenic in the sediment to less than 5 ppm, remove free water, and provide sufficient shear strength so it can be accepted by the landfill (CH2MHILL, 2012). Stabilization is accomplished through the addition of a drying agent and chemical reagent. The stabilized soft sediment is then transported for disposal at an offsite nonhazardous (RCRA subtitle D) landfill. Wastewater produced as part of this process is treated by reserve osmosis to reduce arsenic concentrations and discharged to the river. If arsenic concentrations in wastewater cannot be reduced to acceptable levels, wastewater is properly disposed of at an offsite hazardous waste facility.

Dredging began in July, 2012. Ansul hoped to remove approximately 100,000 cubic yards of contaminated sediment in 2012, but when dredging ceased for the 2012 season, only 26,913 cubic yards of material had been removed from the River (CAC, 2012b). Greater than expected amounts of large woody debris were encountered during dredging, which slowed progress and required additional screening/grinding steps during sediment processing. Dredging was halted for approximately 30 days while sediment stabilization protocols were modified to comply with the leachable arsenic, free water, and shear strength requirements. Approximately 223,000 more cubic yards of sediment needs to be removed by November 1, 2013 to comply with the Administrative Order on Consent.

### WPSC Coal Tar

Wisconsin Public Service Corporation (WPSC) is implementing the federally approved non-time critical removal action (NTCRA), and hopes to complete work by early 2013. Issues were first identified when the Marinette Waste Water Treatment Plant was expanded in 1989, and during this expansion surveyors discovered soils contaminated with coal tar and polycyclic aromatic hydrocarbons (PAHs) (WDNR, MDNR, 1990). Site investigations from 1994 to 2002 discovered approximately 4 acres of contaminated soil, and 1.3 acres of contaminated sediment in the nearby Menominee River (Figure H). The source was determined to be a manufactured gas plant (MGP) which operated prior to 1960. WPSC was found to be responsible for the remediation of contaminated soils and sediments. In August of 2012, WPSC signed an Administrative Settlement Agreement and Order on Consent with USEPA (USEPA, 2012) to complete the following contaminated sediment removal actions:

- Dredge non-aqueous phase liquid (NAPL) containing sediments and adjacent sediments containing PAHs as well as upstream near-shore sediments containing PAHs near Nestegg Marine (Figure I).
- Dewater and dispose of dredged sediment in a manner consistent with USEPA and State hazardous waste disposal regulations.
- Meet all applicable or relevant and appropriate requirements during the removal action (although environmental protection permits do not need to be acquired to perform the remediation, the substantive requirements of those permits must be met).

Wisconsin Public Service Corporation is implementing the federally approved NTCRA to accomplish the items above (NRT, 2012). The NTCRA consists of:

- Excavate near-shore PAHs (areas 2 & 3, Figure I)
- Install a sheet pile cofferdam to excavate NAPL laden sediment (area 1, Figure I)
- Backfill excavated areas with sand
- Treat water collected during dredging on upland portion of site prior to returning it to the river
- Mix sediment with dewatering agents to stabilize for transportation
- Transport and off-site disposal of excavated material at a Comprehensive Environmental Response, Compensation, and Liability Act approved disposal facility in accordance with USEPA's Off-Site Rule.

### North American Hydro Dam Relicensing & Sturgeon Passage

North American Hydro Holdings Inc. (NAH) is the owner/operator of two hydroelectric dams within the AOC. Both dams, Upper Scott (Park Mill) and Lower Scott (Menominee), are scheduled for relicensing by FERC in 2015. As part of a relicensing agreement, NAH has

funded assessments of the fisheries community, fish tissue contaminant burden, sediment contamination, native mussel community, riparian and aquatic vegetation, wetlands, archeological resources, endangered resources, erosion, and water quality within their areas of responsibility. The FERC-required studies are taking place upstream of the AOC and in segments 1 and 2 (Figure B). These studies are in various states of progress, all final reports are expected to be received in 2013.

Sediment investigations upstream of the AOC and in segment 1 were completed. Surface sediment samples were collected by ponar dredge sampler and analyzed for metals and organics including arsenic, mercury, PCBs, and PAHs. Three samples were collected in the Upper Scott Flowage and combined into a single composite sample. Three samples were also collected in the Lower Scott Flowage and combined into a single composite sample. Results did not indicate the presence of contamination, however, the technique used is not intended to detect low levels of contamination, contamination at depth, or non-uniform contamination.

Through the relicensing process, NAH is working with State and Federal Agencies to facilitate lake sturgeon passage above the Upper and Lower Scott Dams. Downstream passage for all fish species is also being pursued. The Fish Passage Project was originally to be implemented in four phases, but since the 2011 Stage 2 RAP phase 4 has been dropped due to cost and feasibility. Funding has been received through the Great Lakes Restoration Initiative (GLRI) and NAH partner contributions for phases one and two.

Phase one will install an angled bar rack in front of the Upper Scott Dam turbine intake to redirect fish moving downstream from the Upper Scott Flowage into a chute leading to the tailrace below (CAC, 2012a). Phase two will build a fish elevator into one of the existing empty turbine bays of the Lower Scott Dam (also known as the Menominee or Bridge Street Dam) to lift and sort adult lake sturgeon (CAC, 2012a). As the sturgeon are sorted, biologists will check for fish health or disease and remove any invasive species including sea lamprey. Sturgeon to be passed upstream will be loaded into a tanker truck and transported to a release point above the Upper Scott Dam (also known as the Park Mill Dam). Phase three uses technology similar to phase one to redirect fish into a chute carrying them downstream of the Lower Scott Dam (CAC, 2012a). Construction on phases one & two is scheduled to begin during the summer of 2013, phase three feasibility is being investigated. Upstream passage at phase two could begin as early as autumn 2013.

Fish passage efforts will be protective of upstream fish and wildlife populations. It is expected that 21 additional miles of riverine habitat will be open to Lake Michigan sturgeon (Figure C). Riverine habitat is important for young sturgeon, who need time to grow before reaching Green Bay, and adds spawning habitat for adults. Larger young lake sturgeon are less vulnerable to predation when moving out into Green Bay. The upstream passage of lake sturgeon will also improve the sturgeon population genetics.

### Green Island

Green Island is an approximately 80 acre privately owned island located 5 miles east of Seagull Bar State Natural Area (Figure B). Green Island was identified as critical wildlife habitat in the 1990 RAP, and included within the boundaries of the AOC to facilitate bird population recoveries. The Citizen's Advisory Committee (CAC) and Technical Advisory Committee (TAC) support acquisition of the island for conservation purposes. Acquisition of Green Island, or other conservation easements, is not required to achieve the removal of any impairment to the AOC. In 2011, a plan to fully develop the Island as vacation housing and a resort was proposed by the island's owner. No development has begun to date. Environmental and archeological considerations remain an issue (Schiefelbein, C. L. 2012).

#### Menekaunee Harbor

The City of Marinette and WDNR have entered into an agreement to remove contaminated sediment from historic Menekaunee Harbor (WDNR, 2011a). WDNR is supporting these efforts through an agreement to reimburse the city for 65 percent of the total project cost up to \$1.1 million for the safe excavation, transport, and disposal of the sediments. The money comes from environmental repair funds set aside to remove contaminated sediments in Great Lakes harbors and estuaries. Sediment contaminant levels in Menekaunee Harbor are not as high as in other areas of the lower Menominee River, but concentrations of arsenic, copper, cyanide, lead, zinc, mercury, PCBs, oil and grease, phosphorus, and ammonia-nitrogen have been found at levels affecting the growth and development of aquatic organisms. Contaminant sources are primarily considered to be urban and industrial nonpoint source pollution. Work was to begin in 2012, but complications with dredge spoil disposal and total project cost have delayed work until 2013 or 2014.

#### Semi-Permeable Membrane Device Study

MDEQ conducted a semi-permeable membrane device study on the Menominee River to determine if significant sources of PCBs, PAHs, and organochlorine pesticides exist in the Menominee River watershed and to narrow the search for any such sources (Bohr, 2012). The study used semi-permeable membrane devices (SPMDs) in a screening level effort to measure water column PCB, PAH, and chlorinated pesticide concentrations at sites within and upstream of the AOC (Figure G).

There was no net uptake of PCBs at any of the four sampling sites upstream of the Menominee Dam. This indicates that there is no significant source of PCBs upstream of the Upper Scott Flowage (Bohr, 2012). Some net uptake of PCBs was observed just downstream of the Menominee Dam nearest the south bank, indicating that sediments in either the Lower or Upper Scott Flowage, or both, are a source of PCBs. However, the relatively small uptake suggests that levels of PCBs in the lower Menominee River are probably not different than levels in rivers flowing through typical small cities. Further sediment investigation of the flowages is recommended to ensure that no significant source of PCBs exists in the AOC.

Table 2: Lower Menominee River Beneficial Use Impairment Status Summary (refer to Appendix A and Appendix C for more detail).

Beneficial Use Impairment	Impaired?	Summary of Status and Next Steps	
Restrictions on Dredging	Yes	One of four known contaminated sediment sites has been remediated and cleanup is underway at another two. The remaining site is expected to begin remediation in 2013 or 2014. Lower and Upper Scott Flowage sediments will be investigated in 2013 by GLNPO, consistent with results of the SPMD Study. An area dredge management plan may also be required prior to delisting.	
Restrictions on Fish Consumption	Yes	Sediment characterization work was completed in 2012 and included contaminant sampling NAH as part of FERC dam relicensing requirements and source identification through MDE semi-permeable membrane device study. MDCH and MDEQ are conducting a statewide fis consumption advisory assessment that will compare fish tissue contaminant levels in Michig AOCs, including the Menominee River, to non-AOC reference sites. This assessment will include WI data. The TAC and CAC will review fish tissue assessment results to determine impairment status when the study is complete.	
Degradation of Benthos	Yes	One of four known contaminated sediment sites has been remediated and cleanup is underway at another two. The remaining site is expected to begin remediation in 2013 or 2014. Lower and Upper Scott Flowage sediments will be investigated in 2013 by GLNPO, consistent with results of the SPMD Study.	
Degradation of Fish and Wildlife Populations & Loss of Fish and Wildlife Habitat	Yes	Restoration goals, objectives, and activities have been captured in the "Fish and Wildlife Population and Habitat Management and Restoration Plan." Construction of the first two phases of the Fish Passage Project is expected to be complete in 2013. The CAC and TAC must come to an agreement and final list of sites considered a priority for long term protection. Sites already agreed upon as a priority should pursue design then implementation of habitat improvement and protection projects.	
Restrictions on Recreational Contact	No	Source control has been achieved. Recommendation to remove impaired status approved by GLNPO in March, 2011, see the 2011 Stage 2 RAP for details (WDNR, MDEQ, 2011).	

### Table 3: Summary of Relevant Environmental Studies.

Study	Data Gathering	Data Review	Data Uses	BUI Removal Effort Benefited	Date Results Available
aquatic vegetation survey	WDNR, MDEQ	MDCH, MDEQ, WDNR	evaluate potential aquatic natural areas	degradation of fish and wildlife habitat	2010
USGS swallow study	USGS	USGS, WDNR, MDEQ, MDNR	evaluate reproductive loss of F&W populations success rates and tissue contaminant concentrations		2011
riparian vegetation survey	WDNR	MDCH, MDEQ, WDNR		degradation of fish and wildlife habitat	2011
mussel survey	NAH, WDNR	WDNR, MDEQ, MDNR, NAH	evaluate evidence of native mussel recruitment	loss of fish and wildlife populations	2011
Semi-Permeable Membrane Device (SPMD) Study	MDEQ, WDNR	MDEQ, MDNR, WDNR, TAC	detect PCBs, pesticides, and PAHs	restrictions on dredging activities, restrictions on fish consumption, degradation of benthos	2012
FERC-required sediment sampling	NAH	WDNR, MDEQ, MDNR, NAH	detect metals, mercury, PCBs, PAHs	restrictions on dredging activities, restrictions on fish consumption, degradation of benthos	2012
FERC-required fish tissue sampling	NAH, WDNR	WDNR, MDEQ, MDNR, NAH	detect metals and PCBs in fish tissue	restrictions on fish consumption	2012
NOAA Mussel Watch Program	NOAA	NOAA, WDNR, MDEQ, MDNR	detect PCBs and mercury in mussel tissue	restrictions on fish consumption	2012
WPSC coal tar site investigation	WPSC	WPSC, USEPA, WDNR	Define the degree and extent of landward and waterward contamination	restrictions on dredging activities, degradation of benthos, degradation of F&W habitat, loss of F&W populations	2012
MDCH fish consumption advisory assessment	MDCH, MDNR	MDCH, MDEQ, WDNR	detect mercury, metals, pesticides, and PCBs in fish tissue, compare contaminants in the AOC to those at a reference site	restrictions on fish consumption	2013
USGS Benthos and Plankton Assessment	USGS	USGS, WDNR, MDEQ, MDNR	assess benthic conditions	degradation of benthos	2013
Fisheries Data Roundup	WDNR	WDNR, MDNR, TAC	evaluate evidence of recruitment for appropriate fish species	loss of fish and wildlife populations	2013

### STAKEHOLDER ENGAGEMENT

The Citizen's Advisory Committee (CAC) was formed as a means of incorporating stakeholder feedback into the RAP documents and to serve as ambassadors on AOC issues to the Marinette and Menominee communities. Citizen's Advisory Committee members help the agencies by identifying local issues, developing local targets and goals, serving as a resource for historical information, and assisting in project implementation when possible. Requests to remove the impaired status of a BUI must also be agreed to by the CAC, and the CAC has included a letter of support for this document as Appendix B. The CAC holds regular meetings on the UW-Marinette campus open to all interested parties. Meetings are advertised through the WDNR Open Meeting Calendar, CAC/TAC list serve, and other means. Nine meetings of the CAC were held in 2012.

The CAC developed governing bylaws in June of 2011 to ensure the committee's long term viability and balanced representation of the community. There are presently twelve memberships filled of a possible twenty-six, up three from 2011. Dozens more individuals have attended monthly meetings and currently receive meeting minutes and AOC updates through e-mail.

Citizen's Advisory Committee members also play a critical role in conducting community outreach presenting the AOC educational display and discussing local concerns. The CAC also coordinated a Shoreline Cleanup activity in 2011, and hopes to plan future similar events. CAC members have participated in on-site tours for the sturgeon passage project; participated in onsite tours of the arsenic and coal tar remediation sites; reviewed documents and provided letters of support for AOC BUI related projects; provided local representation or feedback at various state and federal AOC workshops, trainings, and meetings; and participated in state and federal AOC-related conference calls.

Short videos on AOC-related topics are seen as a way to efficiently reach a large, broad audience. Videos can easily be distributed online through agency websites, and then shared through social media outlets. New videos should be produced as agreed upon by agencies and the CAC. The few existing videos pertaining to the Lower Menominee River AOC are available below as examples:

- Menominee River Sturgeon Passage
- USGS Swallow Contaminant Study
- <u>Controlling Phragmites along the Lake Michigan Shoreline</u>

**Table 4:** Summary of community outreach activities undertaken to help keep the local community, businesses, and tourists updated and supportive of projects, and aware of needed actions on their part.

MEDIA	TARGET AUDIENCE	MESSAGES	IMPLEMENTER(S)	COLLABORATORS	FUNDED BY
Interpretive Kiosks	General public, tourists, birders	Dredging improves conditions for aquatic life and recreational opportunities for people. Seagull Bar is important habitat for the AOC.	City of Marinette & Marinette County Land Water Conservation Division	WDNR, UW- Extension, MDEQ, Citizen's Advisory Committee	WDNR CAC support funding
Boat Launch Signs	General public, canoeists, kayakers, boaters, anglers	The Lower Menominee River is an AOC. Efforts are underway to clean up contaminated sediment and restore fish & wildlife habitat.	Marinette County Land Water Conservation Division	WDNR, UW- Extension, MDEQ, City of Marinette, Citizen's Advisory Committee, City of Menominee, North American Hydro	WDNR CAC support funding
Traveling Educational Display & Materials	General public, tourists, people attending Marinette/Menominee community events	The Lower Menominee River is an AOC. Details on major restoration and cleanup projects. The CAC and how they can be involved.	Marinette County Land Water Conservation Division, Citizen's Advisory Committee	WDNR, UW- Extension, MDEQ, Citizen's Advisory Committee	WDNR CAC support funding, display and accessories purchased through a Michigan CAC support grant in 2011

### Next action(s) needed

CAC support funding should be sought from either MDEQ or WDNR to continue presenting and updating the interpretive kiosks, boat launch signs, and traveling educational display on an as needed basis. Expected funding need ranges between \$2,000 and \$10,000 annually. Funding should also be sought to produce one or more short films on the AOC for web based distribution, costing approximately \$1,000 per finished minute of video.

### **BENEFICIAL USE IMPAIRMENT UPDATES**

The following pages summarize the current status of each Beneficial Use Impairment using the format below. An explanation of each section is provided after the heading.

Restoration Target and Status	
Beneficial Use Impairment Name	Status
The 2008 Lower Menominee River AOC Beneficial Use Impairment Restoration Targets (WDNR and MDEQ, 2008) are listed here as separate target components on each row to clearly show the status of each part of the target.	May be: • "Complete" • "Assessment in progress" • "Incomplete" • "Incomplete, in progress"

### Target Concerns

This section may discuss one or more of the following:

- potential concerns about the target, particularly if the target is not specific enough to define a measurable endpoint for the BUI
- if revisions are anticipated and how such changes might be approached including responsible party and timeline
- if the 2008 target was modified and details of any changes

PLEASE NOTE: MDEQ and WDNR have established that when a disagreement regarding restoration targets arose, the more restrictive target would be used.

### **Rationale for Listing**

The section briefly summarizes the reason the BUI was known or suspected at the time of listing. If sources contributing to the impairment have been identified since listing, those are included in this section as well.

### Summary of key remedial actions since the 2011 Stage 2 RAP and current status

"Key remedial actions" are those that directly contributed to the current status of the BUI. A table may be included as an appendix, or reference made to the "RECENT PROGRESS" section to capture a detailed list of past projects. The narrative here explains and leads to the "Next action needed."

#### Next action(s) needed

This section is a narrative listing of assessments, on-the-ground projects, and stakeholder engagement processes that are clearly delineated and directly address the specific BUI. Plans for verifying achievement of delisting targets are listed here if known.

#### Issues (challenges, risks) affecting progress on this BUI

This section lists project contingencies (i.e., one thing has to happen before another can occur), funding obstacles and any other considerations that could affect the timeline for delisting.

### **RESTRICTIONS ON DREDGING ACTIVITIES**

#### **Restoration Target and Status**

Restrictions on Dredging Activities	Status
All remediation actions for known contaminated sediment sources are	Incomplete, in
completed and monitored according to the approved remediation plans and	progress
the remedial action goals have been achieved; and	
An AOC dredge management plan is developed by the communities and	Incomplete
agencies that includes an evaluation of:	
• Restrictions that must remain in place to protect human health and	
the environment	
<ul> <li>Restrictions that must remain in place due to RCRA requirements</li> </ul>	
that are based upon state and federal law	
<ul> <li>Priority areas for navigational use</li> </ul>	
<ul> <li>Priority areas for utility dredging, e.g. utility crossings</li> </ul>	
<ul> <li>Identify costs and funding options for removing dredging restrictions</li> </ul>	
in priority areas	

### **Target Concerns**

MDEQ and WDNR have established that when a disagreement regarding restoration targets arose, the more restrictive target would be used. In this case, MDEQ normally considers only federally designated navigational channels when assessing this impairment (WDNR, MDEQ 2008), while WDNR considers dredging impairments throughout the AOC. The entire AOC will be considered per interstate agreement above.

#### **Rationale for Listing**

The Lower Menominee River is classified as a federal navigable harbor and is used as a diversified cargo port and shipyard. Dredging activities are restricted due to the presence of toxic contaminants in the river's sediments. Their presence increases dredging costs and limits dredge spoil disposal options. The shipping channel in the Lower Menominee River and Harbor has been regularly dredged since 1982. Dredged spoils have been deposited into the open waters of Lake Michigan in Michigan's waters. However, the turning basin was not dredged at that time because of increased costs and limited dredge spoil disposal options from the arsenic contamination. The contamination was so severe that sediments from this portion of the river could have been classified as a hazardous waste if an attempt were made to remove them via dredging (WDNR, MDNR, and MDEQ, 1996).

It is important to note that contaminated sediment sites outside the boundaries of the federal navigation channel also contribute to the impairment. Any location within the AOC where the presence of contaminated sediment increases dredging costs and limits dredge spoil disposal options contributes to the listing of this impairment. This includes the Ansul arsenic, WPSC coal tar, Lloyd Flanders paint sludge, Menekaunee Harbor, and any remaining sites yet to be identified.

#### Summary of key remedial actions since the last RAP and current status

See the *1996 Lower Menominee River Remedial Action Plan* for information on the Lloyd Flanders Paint Sludge site, as its remediation was recorded in that document. Remediation of the Ansul arsenic and WPSC coal tar sites is in progress. Efforts are underway to identify any unknown sources of contamination to the AOC. See the "RECENT PROGRESS" for a

summary of key remedial actions since the 2011 Stage 2 RAP. An area dredge management plan is required prior to delisting.

#### Next action(s) needed

Complete remediation of the Ansul arsenic, WPSC coal tar, and Menekaunee Harbor sites, according to their approved remedies, are the most important steps towards BUI removal. Sediment remediation began at the Ansul arsenic and WPSC coal tar sites in 2012, and needs to be completed. Additional funding is required to begin dredging at Menekaunee Harbor, and is being sought through the GLRI and other means.

The identification of any unknown sources of contamination to the AOC is also important. Results of the SPMD study indicated that sediments in either the Lower or Upper Scott Flowage, or both, are a relatively small source of PCBs. WDNR has formally requested USEPA Great Lakes National Program Office (GLNPO) to pursue sediment characterization of the Lower Scott Flowage through the Great Lakes Legacy Act Program. The request has been accepted and will likely be carried out during 2013. Sediment characterization by GLNPO will be the final determination of sediment quality in the Lower Scott. Reference sampling in the Upper Scott Flowage conducted as part of this effort will address sediment quality concerns there.

A dredge management plan must be completed to remove this impairment. As details relating to site remediation become available, they should be incorporated into an AOC dredge management plan which includes priority areas for navigational and recreational dredging.

#### Issues (challenges, risks) affecting progress on this BUI

The Ansul arsenic site remediation is significantly behind the contaminated sediment removal goal for 2012. To compensate, approximately 223,000 more cubic yards of material will have to be removed by November 1, 2013 to comply with the Administrative Order on Consent. Wisconsin Public Service Corporation began dredging the coal tar site in late October, and hopes to complete the project by early 2013. Complications with dredge spoil disposal and total project cost have delayed dredging in Menekaunee Harbor until 2013 or 2014. If GLNPO sediment investigations indicate additional sources of contaminants exist, they would need to be remediated prior to removal of this impairment.

### **RESTRICTIONS ON FISH CONSUMPTION**

#### **Restoration Target and Status**

Restrictions on Fish Consumption	Status
Sources of PCBs, mercury, and dioxins within the AOC have been	Incomplete, in
controlled or eliminated; and	progress
Waters within the Lower Menominee River AOC are no longer listed as	Incomplete,
impaired due to PCB or dioxin fish consumption advisories in the most	
recent Impaired Waters (303(d)) list for either state; or	
Fish tissue contaminants causing advisories in the AOC are the same or	Assessment in
lower than those in the associated Great Lake or appropriate control site.	progress

### **Target Concerns**

Fish from the waters of Green Bay and the Lower Fox River have access to all segments of the AOC except segment 1 (Figure B). These fish are known to have elevated levels of PCBs in their tissue. To be protective of human health, the fish consumption advisories from both states for these segments are the same as advisories for Green Bay. It's unlikely that all fish consumption advisories in AOC waters will be lifted due to the presence of Green Bay and Lake Michigan fish. BUI removal could occur if studies indicate that fish are not impacted by contamination within the AOC, even though fish consumption advisories will likely remain.

### **Rationale for Listing**

This beneficial use is considered impaired, because of elevated levels of mercury and PCBs in fish tissue that do not meet Wisconsin Department of Health Services, U.S. Food and Drug Association, and/or Michigan Department of Community Health's (MDCH's) health advisory limits (WDNR, MDNR, 1990). Fish from Green Bay have access to all segments of the AOC except segment 1 (Figure B) and may carry contamination in their tissues originating outside of the AOC. These fish are known to have elevated levels of PCBs and mercury in their tissue. There is potential for unidentified toxic sources within or upstream of the AOC, as elevated levels of PCBs and mercury can be detected in fish upstream of the Lower Scott Dam (MDCH, 2011).

Michigan issues fish consumption advisories for Green Bay south of the Cedar River including the Menominee River below the Lower Scott Dam for PCBs, dioxins, and mercury (MDCH, 2011). Michigan also issues advisories for the Menominee River below Quinnesec to the Lower Scott Dam for mercury and PCBs (MDCH, 2011). Wisconsin issues fish consumption advisories for Green Bay and its tributaries, including the Menominee River, up to the first dam for PCBs and mercury (WDNR, 2011b). Wisconsin also issues advisories on the Menominee River from Pier's Gorge, near Quinnesec, downstream to the Lower Scott Dam also for PCBs and mercury (WDNR, 2011b).

### Summary of key remedial actions since the last RAP and current status

Both states update fish consumption guidance based on the most current fish tissue monitoring data and state and federal guidance. Current Michigan and Wisconsin fish consumption advice may be found online at <u>www.michigan.gov/eatsafefish</u>, and http://dnr.wi.gov/topic/fishing/consumption/index.html respectively.

### Next action(s) needed

Results of the SPMD study indicated that sediments in either the Lower or Upper Scott Flowage, or both, are a relatively small source of PCBs. WDNR has formally requested USEPA

GLNPO to pursue sediment characterization of the Lower Scott Flowage through the Great Lakes Legacy Act Program. The request has been accepted and will likely be carried out during 2013. Sediment characterization by GLNPO will be the final determination of sediment quality in the Lower Scott. Reference sampling in the Upper Scott Flowage conducted as part of this effort will address sediment quality concerns there.

Completion of the Fish Consumption Advisory Assessment by MDCH is required. This project will assess whether fish tissue contaminants causing advisories in the AOC are the same or lower than those in Lake Michigan and appropriate control sites. Tissue analysis has begun, but additional fish tissue samples need to be collected for the full analysis. The assessment is expected to be completed in 2013 or 2014. Fish tissue samples were collected as part of the FERC Dam relicensing agreement during 2011 and 2012.

The National Oceanic and Atmospheric Administration (NOAA) Mussel Watch program collected zebra mussel tissue and sediment in three locations near the mouth of the Menominee River in 2011 and 2012 (NOAA Mussel Watch, Table 3). They are being analyzed for chemicals including PCBs and dioxins. Results are not available yet, but may provide additional evidence relating to sediment quality and contaminant body burdens of Menominee River Fish.

#### Issues (challenges, risks) affecting progress on this BUI

It is important to note that current contaminated sediment remediation efforts do not significantly affect the removal of this beneficial use impairment. There is no advisory at this time for consuming fish contaminated with arsenic or PAHs in the AOC.

Several scenarios exist that could slow progress regarding this BUI. If the MDCH assessment observes contaminant levels higher than background in Lake Michigan or other the reference site(s) used, BUI removal would be delayed until a source is identified and remediated. Likewise, if GLNPO sediment investigations detect sources of mercury, PCBs, or dioxins in the AOC, they would need to be remediated prior to removal of this impairment.

# **DEGRADATION OF BENTHOS**

## **Restoration Target and Status**

Degradation of Benthos	Status
All remediation actions for known contaminated sediment sources are completed and monitored according to the approved plan and have met their remedial action goal.	Incomplete, in progress

## Target Concerns

Some concerns have arisen because restoration targets for this BUI do not include monitoring efforts to document the recovery of the benthic community. Sites not impacted by contaminated sediments in the AOC show a relatively healthy benthic community. It's assumed that these communities will re-colonize former degraded areas once contaminated sediment sites have met their remedial goals.

The Lower Menominee River AOC was included in a GLRI-funded study, initiated by WDNR and carried out by the U.S. Geological Survey (USGS), to characterize benthic invertebrate and planktonic communities in Wisconsin's Lake Michigan AOCs and six reference sites (USGS Benthos and Plankton Assessment, Table 3). The Lower Menominee AOC site was included to increase the statistical power of the study. Although the BUI removal target does not require such data, it may be useful for gaining a better understanding of benthic conditions in the AOC.

## **Rationale for Listing**

The 1990 Remedial Action Plan attributes degradation of the benthos in otherwise suitable habitat to toxic conditions caused by contaminated sediment (WDNR, MDNR, 1990). A WDNR Menominee River Survey conducted in August 1957 sampled just below the Ansul Chemical Company, found few bottom-dwelling organisms at this point and populations were composed of known of pollution tolerant varieties [Letter, Committee on Water Pollution, Theodore F. Wisniewski, Director, Division of Water Pollution Control]. Studies conducted in the area over a period between 1974 and 1989 found degraded benthic communities in and around the turning basin (Figure B, Segment 5) and some studies determined there was an absence of benthic organisms. Elevated levels of arsenic, cadmium and mercury were detected in subsequent benthic organism tissue analyses. According to the 1990 RAP, benthic impairments were due to a variety of causes but heavy arsenic pollution was interpreted by USEPA as the likely cause since there were substrate and nutrients available to support a diverse benthic population (WDNR, MDNR, 1990).

#### Summary of key remedial actions since the last RAP and current status

See the *1996 Lower Menominee River Remedial Action Plan* for information on the Lloyd Flanders Paint Sludge site, as its remediation was recorded in that document. Remediation of the Ansul arsenic and WPSC coal tar sites is in progress. Efforts are underway to identify any unknown sources of contamination to the AOC. See the "RECENT PROGRESS" section for a summary of key remedial actions since the 2011 Stage 2 RAP.

#### Next action(s) needed

Complete remediation of the Ansul arsenic, WPSC coal tar, and Menekaunee Harbor sites, according to their approved remedies, are the most important steps towards BUI removal. Sediment remediation began at the Ansul arsenic and WPSC coal tar sites in 2012, and needs

to be completed. Additional funding is required to begin dredging at Menekaunee Harbor, and is being sought through the GLRI and other means.

The identification of any unknown sources of contamination to the AOC is also important. Results of the SPMD study indicated that sediments in either the Lower or Upper Scott Flowage, or both, are a relatively small source of PCBs. WDNR has formally requested USEPA GLNPO to pursue sediment characterization of the Lower Scott Flowage through the Great Lakes Legacy Act Program. The request has been accepted and will likely be carried out during 2013. Sediment characterization by GLNPO will be the final determination of sediment quality in the Lower Scott. Reference sampling in the Upper Scott Flowage conducted as part of this effort will address sediment quality concerns there.

#### Issues (challenges, risks) affecting progress on this BUI

The Ansul arsenic site remediation is significantly behind the contaminated sediment removal goal for 2012. To compensate, approximately 223,000 more cubic yards of material will have to be removed by November 1, 2013 to comply with the Administrative Order on Consent. Wisconsin Public Service Corporation began dredging the coal tar site in late October, and hopes to complete the project by early 2013. Complications with dredge spoil disposal and total project cost have delayed dredging in Menekaunee Harbor until 2013 or 2014. If GLNPO sediment investigations indicate additional sources of contaminants exist, they would need to be remediated prior to removal of this impairment.

## DEGRADATION OF FISH AND WILDLIFE POPULATIONS & LOSS OF FISH AND WILDLIFE HABITAT

Restor	ation Target and Status								
	dation of Fish and Wildlife Populations & Loss of Fish and	Status							
	fe Habitat	Development							
	A local fish and wildlife habitat management and restoration plan has been								
	ped and implemented for the Lower Menominee River AOC that:	complete,							
0	Defines the causes of fish and wildlife population and habitat impairments within the AOC	implementation in progress							
0	Establishes site specific habitat and population objectives for fish								
	and wildlife species within the AOC								
0	Identifies fish and wildlife population restoration programs and								
	activities within the AOC and establishes a mechanism to assure								
	coordination among states and programs for assessment								
	monitoring, implementation activities and associated monitoring;								
	and								
0	The programs and actions necessary to accomplish the	Incomplete, in							
	recommendations are identified in the fish and wildlife management	progress							
	and restoration plan are implemented; and Monitoring conducted according to the Fish and Wildlife Plan shows	Incomplete							
0	consistent improvement in the quality and quantity of habitat or	Incomplete							
	populations identified in the plan								
Please									
0	Removal of this BUI will be based on achievement of								
-	implementation of actions in the steps above, including monitoring								
	conducted according to site plans and showing consistent								
	improvement in quantity or quality of habitat or populations								
	addressed in the criteria. Habitat values and populations need not								
	be fully restored prior to delisting, as some may take many years to								
	recover after actions are complete.								
0	Actions already implemented in AOCs may be reported and								
	evaluated as long as the reports contain all the elements above.								

## Target Concerns

These BUIs are interdependent and are discussed and addressed together. Removal of these BUIs will take place concurrently through implementation of the 2011 *Fish and Wildlife Population and Habitat Management and Restoration Plan.* 

## **Rationale for Listing**

The "degradation of fish and wildlife populations" and "loss of fish and wildlife habitat" BUIs were listed because of the loss of historic wetlands and localized toxicity caused by contaminated sediment. An extensive wetland complex near the mouth of the river was destroyed by log driving activities in the 1800s. Afterwards, land near the mouth of the river was filled for industrial and municipal expansion, and the shorelines hardened to prevent erosion. Remaining quality habitat and wetlands are threatened by encroaching invasive plants and access to spawning and juvenile habitat for potamodromous fish like lake sturgeon has been severely limited due to the lack of a safe passage beyond several dams (Figure C).

Sediment contaminated with arsenic, PAHs, and other heavy metals including cadmium, chromium, copper, lead, mercury, nickel, and zinc have impacted fish populations throughout the AOC (WDNR, MDNR, 1990). Sediment was contaminated through industrial activities and stormwater discharges that took place throughout the 1900s.

#### Summary of remedial actions since the last RAP and current status

Increased interest in lake sturgeon, spotted muskellunge, native mussels, marsh birds, and native vegetation is reflected in the goals and objectives assembled in the Fish and Wildlife Population and Habitat Management and Restoration Plan. Protection and enhancement of existing wetlands, aquatic habitat, and riverine islands remains a strong priority.

Remedial efforts continue to focus on data collection/ review and modification of the restoration objectives:

- Although the objective has not been formally changed (Appendix C), the CAC and TAC have altered habitat protection objectives from a "total area & linear feet" approach, to a "site-specific based approach". In this approach, specific sites are selected as a protection priority, instead of a specified area or amount.
- A complete draft of the *Fish and Wildlife Population and Habitat Management and Restoration Plan* was submitted to USEPA in early 2012. The plan outlines a path to remove these impairments, including a list of activities to meet the restoration goals and objectives. The plan is currently undergoing revision, and a second draft is expected in 2013.
- Restoration objectives for birds have changed from a quantitative approach to a qualitative one. Changes can been seen in Appendix C.
- The final report for a native mussel survey conducted in 2011 was released in 2012.

#### Next action(s) needed

In general, implementation of the *Fish and Wildlife Population and Habitat Management and Restoration Plan* is needed to continue making progress in removing these BUIs. More specifically, the next actions necessary can be generalized into three steps. Step one, review existing data and use it to set measureable restoration objectives. Step two, implement activities to meet those objectives. Step three, monitor the outcomes of activities to decide if each objective has been met.

#### Step One

This step consists primarily of the analysis of existing and forthcoming data, but also includes modification of the restoration goals and objectives. TAC members and state agencies will be largely responsible for this step, although the CAC will participate in any modification of goals or objectives. Significant progress has been made since the last RAP as illustrated above. Remaining required actions needed include:

- A significant amount of sediment quality data is available with more data coming. How sediment remediation affects the overall Fish and Wildlife Plan will have to be determined regularly as new information comes forward.
- Through a project called the "Fish Data Roundup," a subset of the TAC has been working to gather existing fish population data, set populations goals, and evaluate whether or not target species are meeting those goals. A final report including recommendations is expected in early 2013.

- The CAC and TAC must come to an agreement and final list of sites considered a priority for restoration and long-term protection. Several sites and project areas have been selected, but others remain in an undecided category.
- CAC and TAC members must continue to support those involved with implementing sturgeon passage at the Upper and Lower Scott Dams. This will be an ongoing activity until funding is secured for phase 3 (passive downstream passage below the Upper and Lower Scott Dams).

## Step Two

Once existing data has been analyzed the second step will commence. The TAC will work with state and federal agencies and the CAC to begin implementing activities to meet objectives. If data gaps were identified as part of step one they will be addressed in step two. The CAC does not have a tax identification number and cannot apply for grant funding directly. It is expected that state agencies and local partners will apply for the funding that will be required to accomplish all necessary activities. The TAC believes that this step could be completed within two years of completing all contaminated sediment remediation projects, if not sooner. The CAC is presently restoring habitat and removing invasive species from a natural area (Strawberry Island) under the direction of the Federal Bureau of Land Management. The CAC and other partners are also pursuing grant funding for habitat restoration design and other means to ensure long term protection of designated sites.

## Step Three

As activities are implemented the TAC will continuously measure progress towards meeting objectives. Funding needs depend on the type and quantity of monitoring that is required to demonstrate progress. If all objectives have been met, except those associated with fish recruitment or populations, these BUIs will be considered in a state of recovery. Long term monitoring will be used to meet remaining objectives associated with fish recruitment or populations. Once an objective has been met, any remaining activities for it will no longer be pursued. Conversely, if all identified activities for an objective have been completed and monitoring shows that the objective is still not met, additional activities may be sought to meet that objective.

#### Issues (challenges, risks) affecting progress on this BUI

Although the existing delisting target doesn't require the remediation of contaminated sediment sites, it is necessary to complete sediment remediation projects before removing this BUI. Habitat frequently cannot be improved until contamination has been dealt with.

Project implementation is largely contingent on funding from the GLRI. The CAC and TAC must come to an agreement and final list of sites considered a priority for restoration and long term protection. A defined list of the projects necessary to remove these impairments allows grant applicants to quantify their proposal's impact towards removing these impairments, allowing the applicant to more successfully compete for funding.

# **RESTRICTIONS ON RECREATIONAL CONTACT (BEACH CLOSINGS)**

Restora	ation Target and Status	
Restri	ctions on Recreational Contact	Status
		Complete
No wa	terbodies within the AOC are included on the list of non-attaining	
	due to contamination with pathogens from combined sewer	
	ws in the most recent Clean Water Act Water Quality and Pollution	
	I in either states: Section 303(d) and 305(b) Integrated Report	
	ated Report), which are submitted to USEPA every two years; or	
	es where the waterbodies within the AOC are on the list of non-	
	ng waters due to the presence of Combined Sewer Overflows	
•	) or are impacted by upstream CSOs, this BUI will be considered	
	ed when CSOs have been eliminated or are being treated; or	
	es where CSOs still exist and significant progress has been made s their elimination or treatment, this BUI will be considered restored	
when:	s their einmination of treatment, this bot will be considered restored	
	All known sources of bacterial contamination to the AOC originating	
0	in the AOC and tributary watersheds have been controlled or	
	treated to reduce exposures; and	
0	No unpermitted sanitary sewer overflows have occurred within the	
-	AOC during the previous five year period as a result of a less than	
	25-year precipitation event or snow/ice melt conditions; and	
0	Marinette, WI and Menominee, MI have adopted and are	
	implementing storm water reduction programs including an illicit	
	discharge elimination program	

## Target Concerns

The restoration target set in 2008 was modified to identify combined sewer overflows as the primary reason for this impairment, (WDNR, MDEQ, 2011).

## **Rationale for Listing**

Elevated levels of bacteria exceeding water quality standards had been documented in the Menominee River (WDNR, MDNR, 1990). These exceedances were associated with wet weather events causing combined sewer overflows.

## Summary of remedial actions since the last RAP and current status

Significant upgrades to the City of Menominee and City of Marinette wastewater treatment plants have resulted in no combined sewer overflows. Both municipalities are operating within their respective state wastewater discharge permits. The impairment was officially removed in 2011, see the 2011 Stage 2 RAP for more information.

## SUMMARY AND CONCLUSIONS

Five of the six BUIs identified in the Lower Menominee River AOC still remain. The "restrictions on recreational contact" BUI was removed from the AOC after its cause, combined sewer overflows, was remedied. Causes of the remaining impairments have been identified or are currently under investigation.

Contaminated sediment affects four of the five remaining BUIs (Table 1). Remediation of known and any undiscovered contaminated sediment sites within the AOC will lead to the removal the "restrictions on dredging" and "degradation of benthos" impairments. Contaminated sediment removals will benefit the "degradation of fish and wildlife populations" and "loss of fish and wildlife habitat" BUI removal effort. Paint sludge remediation was completed in 1995 by the Lloyd Flanders Furniture Company through Michigan Act 307 authority (WDNR, MDNR, and MDEQ, 1996). Remediation of the Ansul arsenic contaminated sediment site is underway. Ansul must finish work by November, 2013, to conform with the Administrative Order on Consent (USEPA, 2007). Remediation of the WPSC coal tar site is underway, and will likely be completed by early 2013. The City of Marinette and WDNR have entered into a cost share agreement to remove legacy contaminated sediment from Menekaunee Harbor. However, work is yet to begin due to inadequate funding related to unforeseen costs. With adequate funding, dredging could begin in 2013.

Loss of historic wetlands, including loss of submergent and emergent plant communities, contributes to the "degradation of fish and wildlife populations" and "loss of fish and wildlife habitat" impairments. Implementation of the "Fish and Wildlife Population and Habitat Management and Restoration Plan" along with contaminated sediment remediation will remove these two impairments. Total costs and funding sources to complete the required activities have not been identified. The Great Lakes Restoration Initiative is expected to play a critical role in funding. Partners along with local and state agencies will need to investigate costs and apply for funding to complete these projects. Complete implementation of the *Fish and Wildlife Population and Habitat Management and Restoration Plan* is expected to take three to five years (2015-2017), but may take longer if additional contaminated sediment sites are identified in the AOC.

Unidentified toxic sources are considered the cause of the "restrictions on fish consumption" impairment. The 2012 SPMD study indicated that sediments in either the Lower or Upper Scott Flowage, or both, are a relatively small source of PCBs to the AOC (Bohr, 2012). WDNR has formally requested USEPA GLNPO to pursue sediment characterization of the Lower Scott Flowage through the Great Lakes Legacy Act Program. The request has been accepted and will likely be carried out during 2013. Reference sampling in the Upper Scott Flowage conducted as part of this effort will address sediment quality concerns there. The Fish Consumption Advisory Assessment will be completed in 2013 or 2014, and provide recommendations regarding the BUI status. The results of both efforts will guide the next step to removal of the "restrictions on fish consumption" BUI. BUI removal could be recommended in 2013, or additional sediment remediation may be required first, pending results from these activities.

Wisconsin and Michigan will use the 2011 Stage 2 RAP and subsequent RAP updates as the primary tools needed to remove BUIs and delist the AOC. The 2012 Stage 2 RAP update documents progress made for the remaining BUIs since the 2011 Stage 2 RAP, outlines the

current status of each BUI, and identifies activities needed to remove all BUIs. Additional updates will be produced on an as needed basis to effectively communicate progress to the public as well as local, state, and federal agencies.

## REFERENCES

Bohr, J. 2012. Investigation of PCB, PAH, and Pesticide Concentrations in the Menominee River Using Semi-Permeable Membrane Devices. Michigan Department of Environmental Quality, Water Bureau Draft Staff Report.

CH2MHILL, January 2012, for Tyco Fire Products LP. Draft Final Design Report: Menominee River Sediment Removal Project adjacent to Tyco Fire Products LP Facility, Marinette, WI. http://www.epa.gov/region05/cleanup/rcra/ansul/pdfs/ansul-report-201201.pdf

Huckins, J.N., G.K. Manuweera, J.D. Petty, D. Mackay, and J.A. Lebo, 1993. Lipid-containing semipermeable membrane devices for monitoring organic contaminants in water. Environmental Science and Technology, 27(12):2489-2496.

Lower Menominee River Citizens Advisory Committee (CAC), August 2012a, Lower Menominee River Area of Concern Citizens Advisory Committee Meeting Minutes. Retrieved 12/5/12 from UW-Extension website, http://fyi.uwex.edu/aocs/menominee/citizen-advisorycommittee/meeting-minutes/

Lower Menominee River Citizens Advisory Committee (CAC), November 2012b. Lower Menominee River Area of Concern Citizens Advisory Committee Meeting Minutes. Retrieved 12/5/12 from UW-Extension website, http://fyi.uwex.edu/aocs/menominee/citizen-advisorycommittee/meeting-minutes/

Michigan Department of Community Health (MDCH), 2011. 2011-2012 Michigan Fish Advisory: A Family Guide to Eating Michigan Fish. http://www.michigan.gov/documents/FishAdvisory03\_67354\_7.pdf

Natural Resource Technology (NRT) Environmental Consultants, September 2012, for Wisconsin Public Service Corporation (WPSC). Plans and Specifications: Focused NAPL and Sediment Removal Action Former Marinette MGP Site City of Marinette, Marinette County, WI. NRT Project Number: 2098 http://www.epa.gov/region5/cleanup/marinette/pdfs/marinette-napl-201210.pdf

Schiefelbein, C. L. 2012. Personal communication. Wisconsin Department of Natural Resources Water Management Specialist, Green Bay, WI.

United States Environmental Protection Agency (USEPA), September 2007. Statement of Basis for Ansul Fire Protection Stanton Street Facility. EPA Docket No. V-W-13-C-001. http://www.epa.gov/Region5/cleanup/rcra/ansul/pdfs/ansul sb.pdf

United States Environmental Protection Agency (USEPA), October 2012. Administrative Settlement Agreement and Order on Consent for Removal Action. EPA ID No. WID 006 125 215. http://www.epa.gov/region5/cleanup/marinette/pdfs/marinette-aoc-201210.pdf

Wisconsin Department of Natural Resources (WDNR) and Michigan Department of Natural Resources (MDNR), September 1990. The Lower Menominee River Remedial Action Plan: Stage One Report, PUBL WR-246 90.

http://dnr.wi.gov/topic/greatlakes/documents/MenomineeRiverRAPStage1Report1990.pdf

Wisconsin Department of Natural Resources (WDNR), Michigan Department of Natural Resources (MDNR), and Michigan Department of Environmental Quality (MDEQ), February 1996. *The Lower Menominee River Remedial Action Plan Update*. PUBL WR-410 96. <u>http://dnr.wi.gov/topic/greatlakes/documents/MenomineeRiverRAP1996.pdf</u>

Wisconsin Department of Natural Resources (WDNR) and Michigan Department of Environmental Quality (MDEQ), December 2008. *Lower Menominee River AOC Beneficial Use Impairment Restoration Targets*.

http://dnr.wi.gov/topic/greatlakes/documents/MenomineeRiverDelistingTargets2008.pdf

Wisconsin Department of Natural Resources (WDNR) and Michigan Department of Environmental Quality (MDEQ), December 2011. *Stage 2 Remedial Action Plan for the Lower Menominee River Area of Concern. http://dnr.wi.gov/topic/greatlakes/documents/Stage2RAPLowerMenomineeRiver.pdf* 

Wisconsin Department of Natural Resources (WDNR) Weekly News Article, October 2011a. *Removal of Contaminated Sediment Aims at Improving Marinette Harbor Water Quality*. <u>http://dnr.wi.gov/news/Weekly/Article\_Lookup.asp?id=1944</u>

Wisconsin Department of Natural Resources (WDNR), 2011b. *Choose Wisely-2012: A health guide for eating fish in Wisconsin.* PUBL-FH-824 2012. http://dnr.wi.gov/topic/fishing/documents/fishadvisoryweb2012low.pdf

# **APPENDICES**

- Appendix A Lower Menominee River AOC Beneficial Use Impairment Tracking Matrix
- Appendix B Letter of Support for the 2012 Stage 2 RAP Update from the Citizen's Advisory Committee
- Appendix C Updated Goals, Objectives, and Activities Table from the Fish and Wildlife Population and Habitat Management and Restoration Plan

Appendix A

Lower Menominee River AOC Beneficial Use Impairment Tracking Matrix

Beneficial Use	Project Lead	*Project	Actions/Tasks	Funding	Start Date	Targeted Completion	Comments
Impairment Name		Туре	Needed	Source		Date	
Restrictions on Dredging Activities	MDEQ, WDNR, NAH	1, 2	Investigate potential of additional contaminated sediment sites	MI GLRI State Capacity, NAH	2010	2012	IN PROGRESS, INCOMPLETE: SPMD study did not find unknown sources of PAHs, but the Lower Scott Flowage is suspected to be a source of PCBs. FERC dam relicensing agreement required sediment analysis work completed in 2012, results were inconclusive. GLNPO Performing Legacy Act characterization of the Upper and Lower Scott Flowages in 2013.
Restrictions on Dredging Activities	Tyco, WPSC, EPA, WDNR	3, 5	"Degradation of Benthos"	TYCO, WPSC, City of Marinette, WDNR	2012	2013	IN PROGRESS, INCOMPLETE: See items under "Degradation of Benthos".
Restrictions on Dredging Activities	Cities of Marinette and Menominee, WDNR, MDEQ	4, 5	Develop a dredge management plan	unknown	unknown	unknown	INCOMPLETE: Required per 2008 restoration target. Start and completion dates are contingent on completion sediment cleanups.
Restrictions on Fish Consumption	MDEQ, WDNR, NAH	1, 2	Investigate potential of additional contaminated sediment sites	MI GLRI State Capacity, NAH	2010	2013	IN PROGRESS, INCOMPLETE: SPMD study did not find unknown sources of PAHs, but the Lower Scott Flowage is suspected to be a source of PCBs. FERC dam relicensing agreement required sediment analysis work completed in 2012, results were inconclusive. GLNPO Performing Legacy Act characterization of the Upper and Lower Scott Flowages in 2013.
Restrictions on Fish Consumption	MDCH, WDNR, MDEQ, NAH	1, 2	MDCH fish consumption advisory assessment	NAH, GLRI	January, 2011	2013	Compare fish tissue contaminants in the AOC to those collected from reference sites. Some fish tissue data collected for FERC dam relicensing purposes is being used for this effort.
Degradation of Benthos	Tyco, EPA, WDNR	3	Completion of arsenic contaminated sediment remediation	Тусо	July, 2012	November, 2013	Under Administrative Order on Consent with the U.S. EPA, Tyco must complete dredging in the Menominee River by 11/01/2013.
Degradation of Benthos	WPSC, EPA, WDNR	3	Completion of coal tar contaminated sediment remediation	WPSC	October, 2013	2013	Under Administrative Order on Consent with the U.S. EPA, WPSC must complete dredging in the Menominee River
Degradation of Benthos	City of Marinette, WDNR	3	Completion of contaminted sediment remediaiton at Menekaunee Harbor	City of Marinette, WDNR	2013	2013	The City was unable to use dredge spoil disposal sites as anticipated, delaying work until 2013 or 2014 pending adequate funding.
Degradation of Benthos	TYCO, WPSC, City of Marinette, EPA	5	remediation work is complete	TYCO, WPSC, City of Marinette, WDNR	unknown	unknown	Start and completion dates are contingent on completion of sediment cleanups. Recovery monitoring will begin at each site as its remedy is completed.
Degradation of Fish and Wildlife Populations	CAC, TAC		See Appendix F for a list of activities	MI, WI GLRI State Capacity	2010	2015-2017	These BUIs are interdependent and are discussed and addressed together
Loss of Fish and Wildlife Habitat	MDEQ, WDNR, CAC, TAC	1,2,3,4,5	See Appendix F for a list of activities	MI, WI GLRI State Capacity	2010	2015-2017	These BUIs are interdependent and are discussed and addressed together

\*Project types

1:Baseline assessment through data gathering 2:Compile & analyze existing data 3:On-the-ground remediation or restoration project 4:Stakeholder engagement and/or community education & outreach 5:Verification of target achievement through monitoring or other documentation

6:BUI removal process.

Appendix B

Letter of Support for the 2012 Stage 2 RAP Update from the Lower Menominee River Citizen's Advisory Committee



Michigan Department of Environmental Quality Office of the Great Lakes Richard Hobrla, AOC Program Manager Constitution Hall 6 Floor, South Tower 525 West Allegan Street Lansing, Michigan 48909-7973 Wisconsin Department of Natural Resources Office of the Great Lakes Kendra Axness, LaMP and AOC Coordinator PO Box 7921 101 S Webster Street Madison, WI 53703-7921

Dear Mr. Hobrla and Mrs. Axness,

The Lower Menominee River Citizens Advisory Committee (CAC) supports the Draft Lower Menominee River Area of Concern Stage 2 Remedial Action Plan (RAP) Update and requests your review and concurrence. The Stage 2 RAP Update was prepared by the Michigan Department of Environmental Quality (MDEQ) and Wisconsin Department of Natural Resources (WDNR) in cooperation with the Lower Menominee River Citizen Advisory and Technical Committees. The Technical Committee is comprised of CAC members and representatives from state and federal natural resource agencies. We understand that the Stage 2 RAP is the primary document that will be used to track progress on BUI restoration, assessment, and removal, as well as describing the path for delisting the AOC.

The format of the document consists of several parts. The *Introduction* provides key information for understand the AOC and briefly identifies the source of each BUI. *Recent Progress*, highlights the progress of key activities since the last update. The *Beneficial Use Impairment Updates* contain progress of key activities plus the critical next steps for BUI removal. The BUI Tracking Matrix is the second part of the document and is meant to provide an easy reference guide to ongoing and future remedial activities. The matrix includes where identified: targeted start and end dates, funding sources, and the project lead for each. The tracking matrix is intended to be fairly dynamic, frequently changing with continuous updates as progress is made or additional issues identified.

If you have any questions please contact Mark Erickson Michigan CAC Co-chair (906-863-1954), Steve Zander Wisconsin CAC Co-chair (715-923-7776), or Sharon Baker Michigan AOC Coordinator (517-335-3310, or Ben Uvaas Wisconsin AOC Coordinator (920-662-5465).

Sincerely,

Frenhand

Mark Erickson, Michigan Co-chair

Steve Zander, Wisconsin Co-chair

C.C. Stephen Galarneau, WDNR Victor Pappas, WDNR

Appendix C

Updated Goals, Objectives, and Activities Table from the Lower Menominee River AOC Fish and Wildlife Population and Habitat Management and Restoration Plan

# **GOALS, OBJECTIVES, AND ACTIVITIES TABLE**

		GOALS		
Long-term protection is in place for natural areas <sup>1</sup> and wetlands within the AOC, including Seagull Bar and riverine islands	Nesting populations of a diverse array of wetland-dependent and riparian- associated birds are consistently present within the AOC.	Enhanced lake sturgeon population	Diverse & functional native fish and mussel assemblages in the AOC that sustain natural recruitment.	Restore a healthy and diverse native vegetation community
		APPLICABLE AOC SEGMENTS		
1-6 and 7-8	All	All	Designate appropriate segments for each species	Specify based on natural areas delineation and prioritization
		OBJECTIVES		
XX acres of natural areas within reaches 1-6 and XX linear feet within reaches 7-8 are protected.	Maintain or enhance habitat conducive to colonial waterbird rookery activity on known or prospective rookeries.	Provide access to approximately 21 river miles to the Lake Michigan sturgeon population (version 1.1 of the Fish Passage and Protection Plan, October 29, 2009).	There is evidence of recruitment within the AOC below the Lower Scott Dam for the following fish species: walleye, yellow perch, muskellunge, whitefish, smallmouth bass, largemouth bass, and northern pike.	Invasive species comprise no more than 33% of the vegetation community in protected natural areas of the AOC.
	Monitor the rookery activity of known or prospective rookeries.	Provide safe downstream passage beyond AOC segment 1 to sturgeon (version 1.1 of the Fish Passage and Protection Plan, October 29, 2009).	There is evidence of recruitment in segment 1 for the following fish species: walleye, yellow perch, smallmouth bass, largemouth bass, and northern pike. There is evidence of recruitment within the AOC for native mussel species.	

#### AOC Segments:

1: Lower Scott Flowage

5: Adjacent to Tyco property; includes USACE-designated turning basin

2: Lower Scott Dam to western edge of the Tyco property

3: Maintained shipping channel

4: Maintained shipping channel/breakwater

6: South Channel and Menekaunee Harbor

7: Green Bay shoreline - Michigan

8: Green Bay shoreline - Wisconsin

<sup>1</sup> A "natural area" is an area that currently has value as fish and wildlife habitat or has the potential to be restored so that it has value as fish and wildlife habitat. Natural areas can be publically or privately held, and can include wetlands or riparian lands within the AOC. Natural areas are not necessarily formally designated State Natural Areas.

Tracking Number		ACTIVITIES TO MEET RESTORATION GOALS	Funding Status	Funded By	Cost or Cost Estimate	Project Management	Progress and Date Completed	Prerequisites to Project Initiation	Additional Comments
1		Compile historical monitoring data to establish trends and assess fishery status. Also, assess the potential for existing fisheries programs to provide the needed data regarding fish assemblage and recruitment within the AOC.	Funded	WDNR OGL Capacity Grant	5,000	WDNR	In Progress		Partners include MDNR, MDEQ, and US FWS, expected completion in early 2013
2		Analyze the results of the 2010 aquatic vegetation survey and 2011 riparian vegetation survey. Identify aquatic and riparian natural areas.	Not Applicable		none	TAC	Complete, 2011		Identified several natural areas in Michigan
3	Plans	Identify existing mechanisms in place for wetland, aquatic, and riparian protection. Identify possible gaps, and ways to fill the gaps.	Not Applicable		none	TAC	In Progress		
4	Existing Data and Restoration Plans	Review results of the 2011 semi-permeable membrane device (SPMD) study and assess implications for habitat restoration.	Not Applicable		none	TAC	Complete, 2012		Lower Scott Flowage suspected as a source of PCBs. No additional PAH sources suspected
5	isting Data	Review Ansul site remediation plans and assess the implications for habitat restoration.	Not Applicable		none	TAC	In Progress		Activity pursued through South Channel Restoration Team
6	Ē	Review segment 1 sediment characterization and assess the implications for habitat restoration.	Not Applicable			TAC	In Progress	Contingent on adequate federal funding	GLNPO sediment characterization
7		Review the Menekaunee Harbor sediment remediation plan for habitat restoration implications.	Not Applicable			TAC	Incomplete		Costs related to spoil disposal have delayed dredging until 2013 or 2014
8		Review WPSC coal tar site remediation plans and assess the implications for habitat restoration.	Not Applicable			TAC	Incomplete	none	Remediation expected to be complete in early 2013

DECEMBER, 2012

Tracking Number		ACTIVITIES TO MEET RESTORATION GOALS	Funding Status	Funded By	Cost or Cost Estimate	Project Management	Progress and Date Completed	Prerequisites to Project Initiation	Additional Comments
9		Conduct an aquatic vegetation survey.		U.S. EPA, WDNR, and MDNRE	15,690	WDNR	Complete, 2010		Rio Vista Slough and lakeshore excluded from survey
10		Conduct a riparian vegetation survey. Inventory, map, and ground-truth lands within the AOC, include information about ownership and protection status for these lands.	Funded	WDNR OGL Capacity Grant	16,500	WDNR	Complete, 2012		Survey area dependent on landowner agreements
11		Conduct a semi-permeable membrane device (SPMD) study including segment 1 and below the Menominee Dam.	Funded	MDEQ	70,000	MDEQ	Complete, 2012		Lower Scott Flowage suspected as a source of PCBs. No additional PAH sources suspected
12	Studies	Characterize segment 1 sediments.	Needs Funding	Great Lakes Legacy Act	unknown	GLNPO, WDNR	In Progress	Contingent on adequate federal funding	GLNPO sediment characterization
13	Field Stu	Conduct a mussel survey in the Park Mill Flowage and segments 1, 2, 3, 4, and 6a. Surveys will assess hydro dam impacts as well as serve as a baseline for evaluating subsequent sediment remediation & habitat enhancement efforts.		NAH / WDNR OGL Capacity Grant	6,093	WDNR	Complete, 2012		Costs shared by NAH (\$4,200) and WDNR (\$1,893)
14		Conduct fish population recruitment surveys in segment 1 and below the Menominee Dam.	Needs Funding		unknown	WDNR, MDNR	In Progress		Sampling planned from the Lower Scott Flowage,spring 2013
15		Identify whether Lake Michigan fish currently have access to the pocket in Seagull Bar or determine what actions would be needed to provide access.	Needs Funding		< \$1,000		Incomplete	TAC must determine what metrics will be used to determine fish passage.	Access thought to be largely dependent on water levels, activity may be LaMP not AOC.
16		Conduct a title/deed search to identify property ownership of Michigan natural areas where ownership is unclear	Funded	MDEQ	2,000	MDEQ	In Progress		Results expected by early 2013

Tracking Number		ACTIVITIES TO MEET RESTORATION GOALS	Funding Status	Funded By	Cost or Cost Estimate	Project Management	Progress and Date Completed	Prerequisites to Project Initiation	Additional Comments
17		Complete phase 1 of the fish passage and protection plan: Downstream passage around the Park Mill Dam	Yes	North American Hydro/ GLRI	\$2.2M	NAH, US FWS, River Alliance of Wisconsin	In Progress		Completion of construction planned for 2013
18		Complete phase 2 of the fish passage and protection plan: Fish lift and research facility construction at the Menominee Dam	Yes	North American Hydro/ GLRI	\$2.2M	NAH, US FWS, River Alliance of Wisconsin	In Progress		Completion of construction planned for 2013
19	tect	Complete phase 3 of the fish passage and protection plan: Downstream passage around the Menominee Dam.	Needs Funding		unknown	NAH, US FWS, River Alliance of Wisconsin	Incomplete	Completion of phases 1- 2 and project feasability study	
20		Use conservation easements, local (city and county) ordinances, conservation programs, state and federal regulations and acquisition to protect natural areas where possible.	Needs Funding		unknown	MDEQ, WDNR	In Progress	completion of priority project list	Seagull Bar State Natural Area and Strawberry Island considered protected
21	Habita	Complete a wetland restoration project in Rio Vista Slough improving hydraulic connection to the River and provided enhanced spawning opportunities for northern pike and spotted muskellunge	Needs Funding		unknown	MDEQ	No	Sediment analysis and land ownership determination required prior to earth moving.	Details require further consideration by TAC and CAC
22		Improve Strawberry Island's vegetation community, by removing buckthorn and honeysuckle species, maintaining habitat conducive to heron and egret rookery activity	Needs Funding or Volunteer Support	BLM, WDNR	< \$1,000	BLM	In Progress		BLM and UW-Marinette hosted a buckthorn removal workdays in 2011 and 2012, may require professional work crew with added cost

Tracking Number		ACTIVITIES TO MEET RESTORATION GOALS	Funding Status	Funded By	Cost or Cost Estimate	Project Management	Progress and Date Completed	Prerequisites to Project Initiation	Additional Comments
23		Increase the hydrologic connection between South Channel and Menekaunee Harbor by removing debris and excess riprap under the Ogden Street Bridge	Needs Funding		unknown	WDNR or City of Marinette	Incomplete	Remediation of upstream Ansul site and Menekaunee Harbor downstream	Details require further consideration by TAC and CAC
24	Projects <sup>2</sup>	Complete a habitat restoration project in Menekaunee Harbor for increased fish and wildlife habitat.	Needs Funding	GLRI	unknown	WDNR or City of Marinette	Incomplete	Contingent on adequate federal funding	
25	Protection Pro	Complete a habitat restoration project in the South Channel and transition area for increased fish and wildlife habitat.	Needs Funding		unknown	WDNR or City of Marinette	Incomplete	Remediation of arsenic contaminated sediment in 2013 required first	
26	n and	Complete a habitat restoration project on the Blueberry Islands as a potential rookery site.	Needs Funding		unknown	WDNR or MDEQ	Incomplete		Protection of Islands being pursued through FERC relicensing process
27	Habitat Restoratio	Conduct a fisheries habitat enhancement project in the River Park Campground Channel	Needs Funding		unknown	MDEQ or MDNR	Incomplete	Determine site ownership, feasability, and funding	Details require further consideration by TAC and CAC
28		Complete a habitat restoration project on Boom Island as a potential rookery site.	Needs Funding		unknown	WDNR or City of Marinette	Incomplete	Protections agreed on with the City of Marinette	Protection of the Island's habitat may cost nothing and management of invasive plant may cost very little.

Tracking Number		ACTIVITIES TO MEET RESTORATION GOALS	Funding Status	Funded By	Cost or Cost Estimate	Project	Progress and Date Completed	Prerequisites to Project Initiation	Additional Comments
29		Monitoring rookery activity of heron and egret species on all riverine islands	Needs Funding		unknown	WDNR or MDEQ	Incomplete		Data currently being gathered by recreational birders, could serve this need
30	50	Monitoring rookery activity of shorebird species along Seagull Bar	Needs Funding		unknown	WDNR or MDEQ	Incomplete		Data currently being gathered by recreational birders, could serve this need
31	Monitoring	Establish a monitoring program to evaluate fish passage efforts, upon project completion. The program could include larval assessments, fish counts, tagging, or other means of documenting the movements of fish within the system.			unknown	North American Hydro, US FWS	Incomplete	Phase one and two fish Passage structures will not be complete until 2013	Monitoring will occour after completion
32		Repeat fish recruitment studies, mussel survey, bird survey, and aquatic vegetation survey after the restoration & protection projects have been completed to confirm targets have been achieved.	Needs Funding		unknown	Various	Incomplete	To be completed after sediment remediation and habitat restoration activities are complete, 2016	Monitoring will occour after completion

<sup>1</sup> A "natural area" is an area that currently has value as fish and wildlife habitat or has the potential to be restored so that it has value as fish and wildlife habitat. Natural areas can be publically or privately held, and can include wetlands or riparian lands within the AOC. Natural areas are not necessarily formally designated State Natural Areas.

<sup>2</sup>Additional habitat restoration and protection projects may be identified once the "Existing Data and Restoration Plans" activities have been completed.

TAC- Technical Advisory Committee, MDEQ- Michigan Department of Environmental Quality, WDNR- Wisconsin Department of Natural Resources, MDNR- Michigan Department of Natural Resources, NAH- North American Hydro, GLNPO- Great Lakes National Program Office, BLM- Bureau of Land Management, USFWS- United States Fish and Wildlife Service, and CAC Members