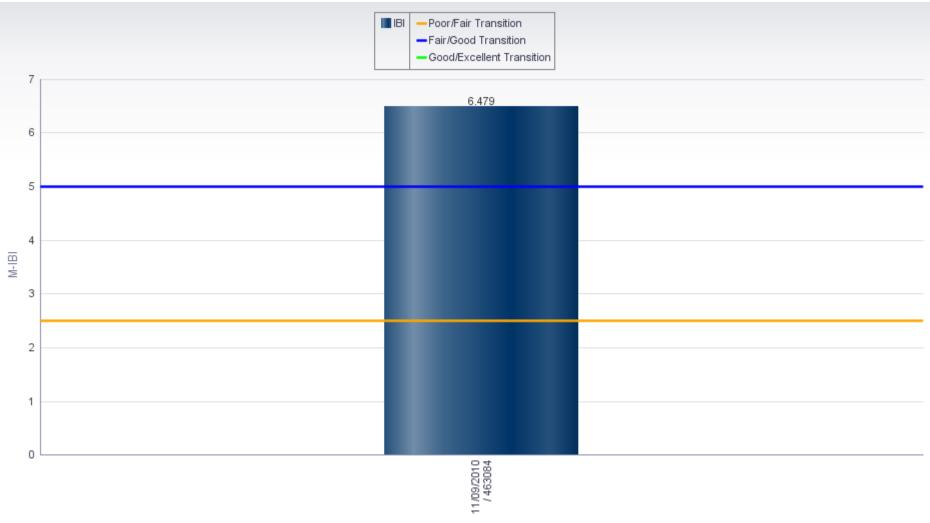
WBIC: 21300

Official Name: Cedar Creek

County: Ozaukee

Watershed: Cedar Creek, Milwaukee River South



Segment #: 1 WATERS ID: 10051

Date / Station ID

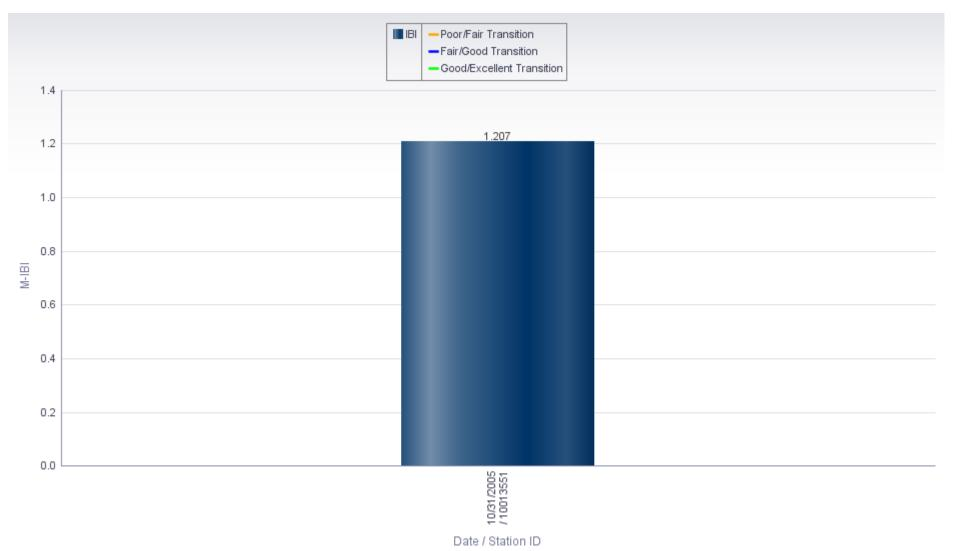
**WBIC:** 44700

44700 Official Name: Fish Creek Local Name: Fish Creek

Local Name. 1131

County: Ozaukee, Milwaukee

Watershed: Milwaukee River South



#### Date Report Ran: 07/12/2013

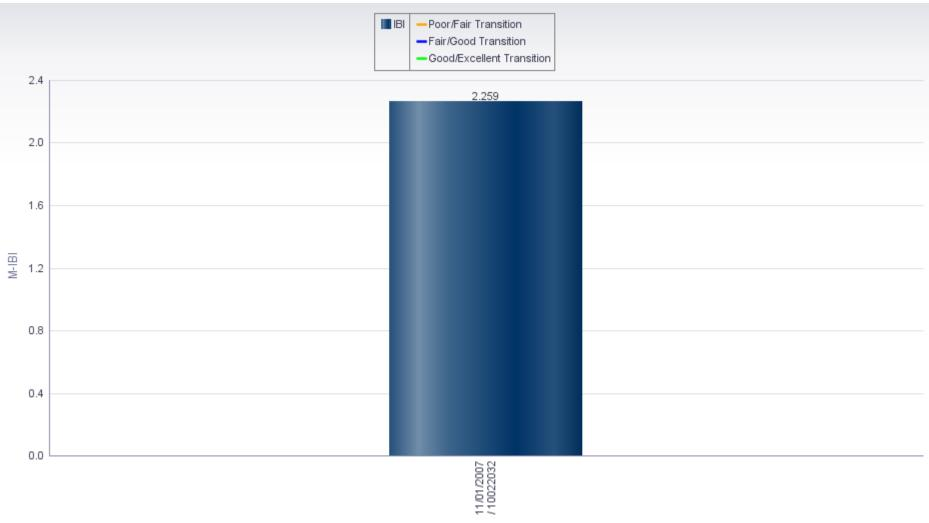
Segment #: 1 WATERS ID: 3924909

**WBIC:** 19600

9600 Official Name: Indian Creek Local Name: Indian Creek

County: Milwaukee

Watershed: Milwaukee River South



Date / Station ID

#### Date Report Ran: 07/12/2013

**Segment #:** 1 **WATERS ID:** 10005

Date Report Ran: 07/12/2013

**Segment #:** 1 **WATERS ID:** 9999

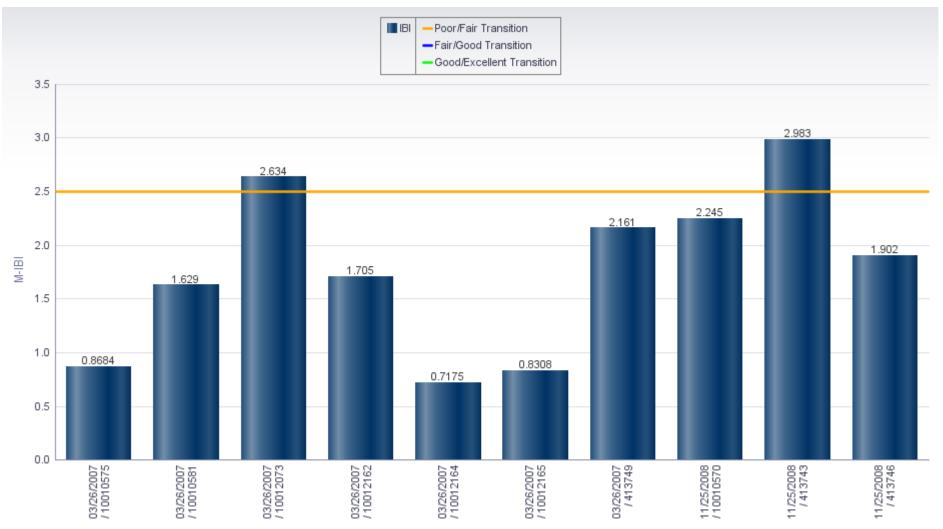
**WBIC:** 19400

Local Name: Lincoln Creek

Official Name: Lincoln Creek

County: Milwaukee

Watershed: Milwaukee River South



Date / Station ID

Date Report Ran: 07/12/2013

Segment #: 2

WATERS ID: 426381

 WBIC: 15000
 Official Name: Milwaukee River

 Local Name:
 Milwaukee River

County: Ozaukee, Milwaukee

Watershed: Milwaukee River South



Date Report Ran: 07/12/2013

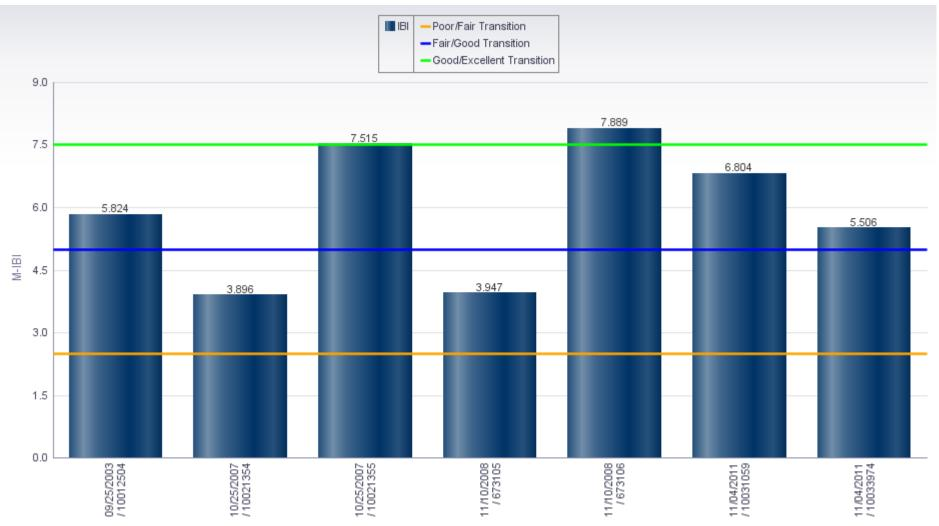
**Segment #:** 3 **WATERS ID:** 481566

 WBIC:
 15000
 Official Name:
 Milwaukee River

Local Name: Milwaukee River

County: Ozaukee, Washington

Watershed: North Branch Milwaukee River, East and West Branches Milwaukee River, Milwaukee River South

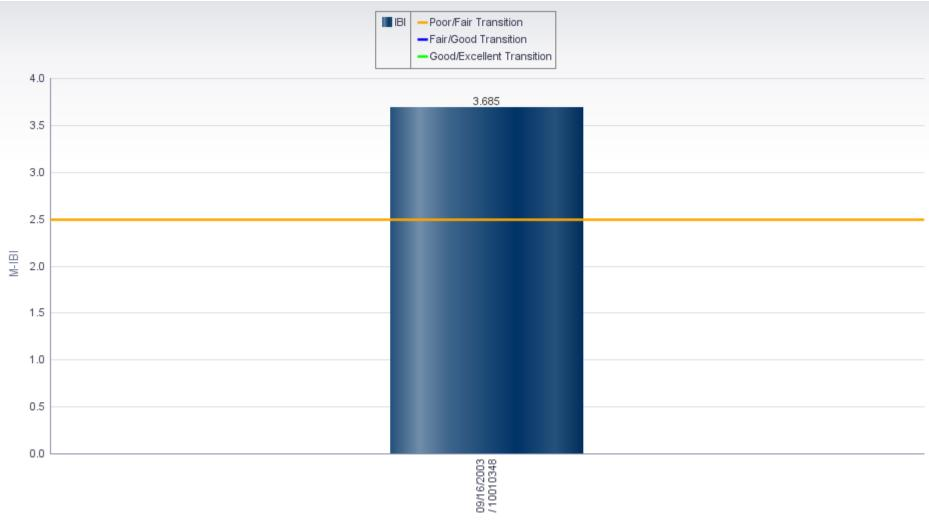


Date / Station ID

#### WBIC: 15000 Official Name: Milwaukee River Local Name: Milwaukee River

County: Ozaukee

Watershed: Milwaukee River South



Date / Station ID

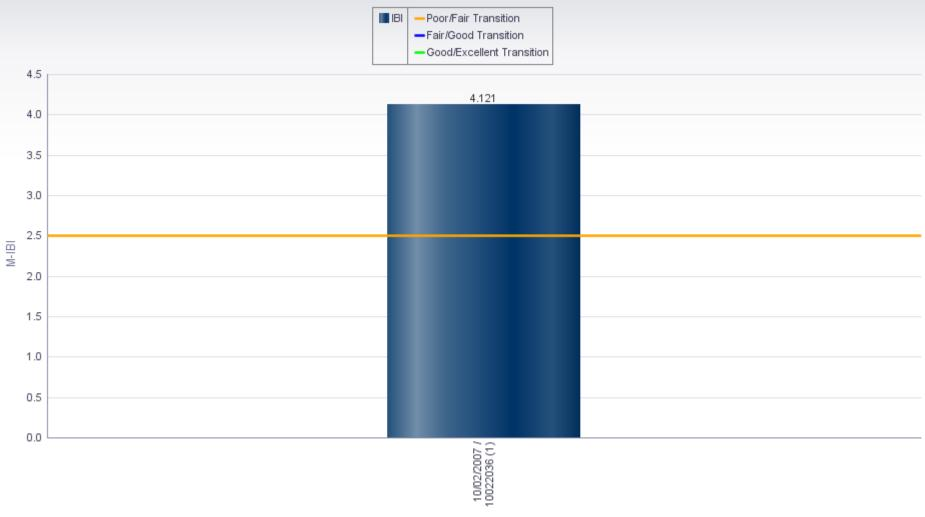
#### Date Report Ran: 07/12/2013

**Segment #:** 5 **WATERS ID:** 1854856

WBIC: 20500 Official Name: Pigeon Creek Local Name: Pigeon Creek

County: Ozaukee

Watershed: Menomonee River, Milwaukee River South



Date / Station ID

#### Date Report Ran: 07/12/2013

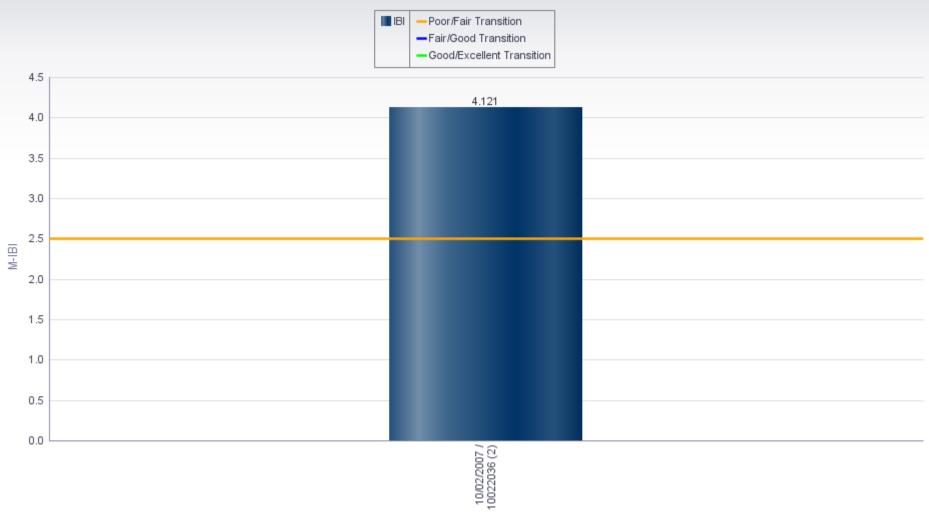
Segment #: 1 WATERS ID: 10011

**WBIC:** 20500

20500 Official Name: Pigeon Creek Local Name: Unnamed

County: Ozaukee

Watershed: Milwaukee River South



Date / Station ID

Date Report Ran: 07/12/2013

Segment #: 2 WATERS ID: 3988556

Date Report Ran: 07/12/2013

WATERS ID: 3993907

Segment #: 1

WBIC: 5031399 Official Name: Unnamed

Local Name: Mole Creek

County: Ozaukee

Watershed: Milwaukee River South

