From: Bruce D. Meissner

Bruce D. Meissner@releeinc.com>

Sent: Thursday, August 12, 2021 11:16 AM

To: McKnight, Kevin - DNR

Subject: Panzen Transfer

Attachments: Panzen Transfer Co. (former) Well Abandonment Forms.pdf

Hi Kevin

My guys were able to locate all 11 wells at the Panzen Transfer site and abandon them. I've attached the abandonment forms.

Let me know if you'd like a hard copy mailed.

Take care,

Bruce



Bruce D. Meissner, P.G., V.P. Environmental Compliance Manager Robert E. Lee & Associates, Inc.

1250 Centennial Centre Boulevard, Hobart WI 54155 O: 920-662-9641 F: 920-662-9141 M: 920-606-9048 bmeissner@releeinc.com www.releeinc.com

MW-1

State of Wis., Dept. of Natural Resources dnr.wi.gov

Well / Drillhole / Borehole Filling & Sealing

Form 3300-005 (R 4/08)

Page 1 of 2

Notice: Completion of this report is required by chs. 160, 281, 283, 289, 291-293, 295, and 299. Wis. Stats... and ch. NR 141, Wis. Adm. Code. In accordance with chs. 281, 289, 291-293, 295, and 299, Wis. Stats... failure to file this form may result in a forfeiture of between \$10-25,000, or imprisonment for up to one year, depending on the program and conduct involved. Personally identifiable information on this form is not intended to be used for any other purpose, Return form to the appropriate DNR office and bureau. See instructions on reverse for more information.

☐ Verification Only o	of Fill ar	nd Seal		=	iking Water ste Managemen	Ħ	Watershed/Wa Other:	astewater [3	K]Remedia	ation/Redevelopment
1. Well Location Inform	nation			-		2. Facility	/ Owner Inf	ormation	11 5	
County		e Well # of	Hi	сар#		Facility Name	е			
WINNEBAGO	Removed	Well MW	1					Fransfer Co (Form	er)	
Lattitude / Longitude (Degi	rees and t	-		ode (ee	e instructions)	Facility ID (F	ID or PWS)			
cattlode / congitude (Deg	rees and r	'N	leti iou C	voge (se	e instructions)			0371120368		
		- N				License/Perr	nit/Monitoring	#		
		w								
1/4 NW 1/4 SE		Section	Towns	ship F	Range [x] E	Original Well	Owner			
or Gov't Lot #		36	18	N	14 🛱 w	0				
Well Street Address			_			Present Well	Owner			
2655 STH 116						Mailing Adds	ess of Preser	t Oumar		
Well City, Village or Town				Well Z	P Code	waning Audi	ess of Freser	it Owner		
Town of Rushford				5498	30-	City of Prese	nt Owner		State	ZIP Code
Subdivision Name				Lot #		Ony or ricoc	an omici		Ciaic	Lii Gode
						4 Pump I	Iner Scree	n, Casing & Seal	ing Mate	rial
Reason For Removal From	n Service	WI Uniqu	e Well #	of Repl	acement Well					
Site Closure							piping remov	ved?		Yes No NA
3. Well / Drillhole / Box	rehole in	formation	1		The second	Liner(s) re				Yes No NA
[X] Monitoring Well	O	riginal Cons	struction	n Date (i	mm/dd/yyyy)	Screen re	moved?			Yes No NA
						Casing let	ft in place?		ᆜ	Yes [X] No N/A
Water Well				n Repor	t is available,	Was casir	ng cut off belo	w surface?		Yes No UN/A
Borehole / Drillhole	P	lease attac	n.			Did sealin	g material ris	e to surface?		Yes No NA
Construction Type:				_		Did mater	ial settle after	24 hours?		Yes X No NA
X Drilled	Driven (Sa	ndpoint)	Ļ	Dug			, was hole ret			Yes LINO XIN/A
Other (specify):						If bentonit with water	e chips were to from a known	used, were they hyd n safe source?	rated [x]	Yes No No N/A
Formation Type:								g Sealing Material		Asia Company
[x] Unconsolidated Form	nation		Bedroo	:k		Condu	ctor Pipe-Grav	rity 🔲 Conductor	Pipe-Pump	ped
Total Well Depth From Gr		ace (fl.) IC:	asina D	iameter	(in.)		ed & Poured nite Chips)	Other (Expl	ain):	
	13.5				2.38	Sealing Mate	SELECTION OF THE PROPERTY OF THE PROPERTY OF			
Lower Drillhole Diameter	(in.)		asing D	epth (ft.)		-	ement Grout		Clay-San	d Slurry (11 lb./gal. wt.
And the analysis of the second	8					Sand-C	Cement (Conc	rete) Grout	Bentonite	-Sand Slurry " "
\AZ==		ſ lv	Г	٦,,,	Unknown	Concre	ite		Bentonite	Chips
Was well annular space g		[]Y		No	L Unknown			Monitoring Well Bon	eholes Only	y:
If yes, to what depth (feet))?	Depth t	o Water	(feet)	0	X Benton	ite Chips	☐ Bento	nite - Cem	ent Grout
				6.4	8	X Granul	ar Bentonite	☐ Bento	nite - Sand	Slurry
5. Material Used To Fill	Well / Dri	lihole			- 4 -	From (ft.)	To (ft.)	Cubic Fee	et	
Topsoil						Surface	0.5	0.01		
Granular Bentonite				_		0.5	1.5	0.02		
3/8" Hole Plug						1.5	13.5	0.02		
6. Comments	-		-			11.0	15.5	0.20	Bi-fi	·
MW-1										
Management - 2		*								
7. Supervision of Wor				LA					DNR Use	Only
Name of Person or Firm D	-	g & Sealin	g Lice	nse#	Date of Fi		g (mm/dd/yyy	y) Date Received	No	ted By
Robert E. Lee & Associa	ates, Inc.					8/10/2021			4 254	the william of the same
Street or Route		C				elephone Nun		Comments		
See No. of the last of the las	entennial	Centre Blv		ם מול		920) 662-9		Wadi	F	to Cioned
City Hobart			State WI	ZIP C	lode 155-	Signature of	Person Doin	g-vvork	Da	te Signed 8-11-2(
HUDAIL			AAT	1 34	133-					11 - 1

Mw-2

State of Wis., Dept. of Natural Resources dnr.wi.gov

Well / Drillhole / Borehole Filling & Sealing Form 3300-005 (R 4/08) Page 1 of 2

Notice: Completion of this report is required by chs. 160, 281, 283, 289, 291-293, 295, and 299, Wis. Stats., and ch. NR 141, Wis. Adm. Code. In accordance with chs. 281, 289, 291-293, 295, and 299, Wis. Stats., failure to file this form may result in a forfeiture of between \$10-25,000, or imprisonment for up to one year, depending on the program and conduct involved. Personally identifiable information on this form is not intended to be used for any other purpose. Return form to the appropriate DNR office and bureau. See instructions on reverse for more information.

☐ Verification Only	of Fill and Se		Route t	o: inking V	<i>N</i> ater		Watershed/Wa	astewater [2	Remedia	ation/Redevelop	ment
vernication only	Of I in and Oct	"	=		anageme	ent 🔲	Other:				
1. Well Location Infor	mation	To pare		1		2. Facility	/ Owner Inf	formation	# 47	1	1 0
County	WI Unique Well	# of	licap #			Facility Name	e				
WINNEBAGO	Removed Well	W2					Panzen '	Transfer Co (Form	er)		
Lattitude / Longitude (Deg			Codo (ann inni	torations	Facility ID (F	ID or PWS)				
Latilitude / Longitude (Deg			Code (s	see irisi	tructions	"		0371120368			
	''					License/Perr	mit/Monitoring) #			
74/74 NW 14 SI	E Section	Town	nship	Range	[x] E	Original Well	Owner				
or Gov't Lat#	36	13	8 N	14	٦Ĥ٧		-				
Well Street Address			·			Present Well	Owner				
2655 STH 116						A-ition Add	and of Decem	-1 0			
Well City, Village or Town	1		Well	ZIP Co	de	- Walling Addr	ess of Preser	III OWINE			
Town of Rushford			549	980-		City of Prese	nt Owner		State	ZIP Code	
Subdivision Name			Lot #			Only or ricoc	an ounc		Otato	L. 0000	
Reason For Removal Fro	m Sanda MIII	nique Well	# of Rei	nlacem	ent Well	4. Pump, L	Iner, Scree	n, Casing & Seal	ing Mate	rial	
Site Closure	in service ivi o	nque vven	# Of Itc	piaceiii	CITE TYCH		d piping remo	ved?	[x]	Yes DNo D	J _{N/A}
3. Well / Drillhole / Bo	mhole Informa	tion -			_	Liner(s) re				Yes No [J _{N/A}
5. Well / Drilliole / Bu	The second secon	Construction	on Date	(mm/de	d/www)	Screen re			[x]	Yes No [J _{N/A}
X Monitoring Well	Ong., or v	20110110011	J., Duie	(Control of the other	ft in place?			Yes [X]No	□ _{N/A}
Water Well	If a Moll	Construct	ion Ren	ort is av	ailahle	_	ng cut off bek	ow curtoco?		Yes X No [□ _{N/A}
Borehole / Drillhole	please a		ion rep	01(10 10)	unabio,		•	se to surface?		Yes No [
Construction Type:							ial settle afte			Yes [x]No [$\exists_{N/A}$
[X] Drilled	Driven (Sandpoint	1)	Dug	3		The second second	, was hole ret				x] _{N/A}
Other (specify):								used, were they hyd n safe source?		Yes No C	
Formation Type:						Required Me	thod of Placin	ng Sealing Material			
[x] Unconsolidated For	mation	Bedro	ck				ctor Pipe-Gra	vity 📙 Conductor	Pipe-Pump	oed	
Total Well Depth From G	round Surface (ft.) 13.5	Casing I	Diamete		2.38		ed & Poured nite Chips) erials	U Other (Exp	lain):		
Lower Drillhole Diameter	(in.) 8	Casing I	Depth (f	t.)			ement Grout Cement (Cond	crete) Grout		d Slurry (11 lb./g -Sand Slurry " "	_
Was well annular space (Yes	□N₀		Unknow	For Monitoria	ng Wells and	Monitoring Well Bore	Bentonite choles Only		
If yes, to what depth (feet	t)? Dep	th to Wat	er (teet)			[X] Benton	ite Chips	_	nite - Cem		
						[X] Granul	ar Bentonite	L Bento	nite - Sano	Slurry	
5. Material Used To Fil	Well / Drillhole	-			11.	From (ft.)	To (ft.)	Cubic Fee	et	201 00 0	
Topsoil						Surface	0.5	0.01			
Granular Bentonite	1					0.5	1.5	0.02			
3/8" Hole Plug						1.5	13.5	0.26	112		
6. Comments			7 : 6								
MW-2											
7. Supervision of Wo	rk		1 1				7		DNR Use	Only	
Name of Person or Firm		aling Lic	ense #		Date of	Filling & Sealin	g (mm/dd/yy)	y) Date Received		ted By	
Robert E. Lee & Associ		200 200				8/10/2021		h Lugar Puna'	W 2-1		
				Telephone Number Comments				7			
	Centennial Centre	Blvd				(920)662-		2		عرجان المثال	
City		State		Code		Signature of	Person Doin	g Work	Da	te Signed	(

MW-3

State of Wis., Dept. of Natural Resources

Well / Drillhole / Borehole Filling & Sealing

Form 3300-005 (R 4/08) Page 1 of 2

Notice: Completion of this report is required by chs. 160, 281, 283, 289, 291-293, 295, and 299, Wis. Stats... and ch. NR 141, Wis. Adm. Code. In accordance with chs. 281, 289, 291-293, 295, and 299, Wis. Stats., failure to file this form may result in a forfeiture of between \$10-25,000, or imprisonment for up to one year, depending on the program and conduct involved. Personally identifiable information on this form is not intended to be used for any other purpose. Return form to the appropriate DNR office and bureau. See instructions on reverse for more information.

Route to:

Verification Only o	of Fill a	nd Seal		• iking Water ste Managemen		Vatershed/Was Other:	stewater [x]	Remediati	ion/Redevelopment
1. Well Location Inform	nation		Level of Earl	F. W. 1971	2. Facility	/ Owner Info	rmation		
		e Well # of	Hicap #		Facility Name	•	and the second s		
WINNEBAGO	Removed	MW3	1			Panzen T	ransfer Co (Former)	ĺ	
Lattitude / Longitude (Degr	noc and		nd Code (se	ee instructions)	Facility ID (F	ID or PWS)			
*	ees and i	, N	Ju Code (se	re il su ucuons)			0371120368		
		— N			License/Pern	nit/Monitoring	#		
		'w							
1/4 NW 1/4 SE		Section To	wnship R	Range [x] E	Original Well	Owner			
or Gov't Lot#		36	18 N	14	Present Well	Owner			
Well Street Address					resent rien	Owner			
2655 STH 116					Mailino Addr	ess of Present	Owner		
Well City, Village or Town			Well ZI	P Code					
Town of Rushford			5498	30-	City of Prese	nt Owner	s	tate Z	IP Code
Subdivision Name			Lot #		The state of the state of	Process Service (1997)		A	
					4. Pump. L	Iner. Screen	, Casing & Sealing	a Materia	al
Reason For Removal From	Service	WI Unique W	all # of Repli	acement vveii				$[x]_{Ye}$	
Site Closure						piping remove	eu ?	$[x]_{Ye}$	
3. Well / Drillhole / Bor			Est Date /	as as Islah basas A	Liner(s) re			$[x]_{Ye}$	
X Monitoring Well	۲	riginal Construc	mon Date (r	nin/dd/yyyy)	Screen re				
Water Well	 			4.1		t in place?			
Borehole / Drillhole		f a Well Constru lease attach.	ction Repon	t is available,	1	ng cut off below		l lye	
Construction Type:						g material rise		[X] _{Ye}	73
r 1	Oriven (Sa	ndooint)	Dug			ial settle after		HY	
	Jilveii (38	паротт)				was hole reto e chips were us		ed F.	
Other (specify):							sed, were they hydrate safe source?	$[x]_{Y_{\epsilon}}$	es UNO UN/A
Formation Type:							Sealing Material		
[X] Unconsolidated Form	ation	Bed	Irock			ctor Pipe-Gravit ed & Poured		(CASE 15 - COMMAND COMM	d
Total Well Depth From Gro		Account to the second of the s	Diameter		(Bento	nite Chips)	Other (Explain):	
	13.	5		2.38	Sealing Mate	rials			
Lower Drillhole Diameter (i	in.) 8	Casin	g Depth (ft.)		1=	ement Grout			Slurry (11 lb./gal. wt.)
					1 🖳	Cement (Concre			Sand Slurry " "
Was well annular space gr	outed?	[]Yes	☐ No	Unknown	Concre			entonite C	hips
If yes, to what depth (feet)		Depth to W	ater (feet)				onitoring Well Boreho	0.300007 (0.070	ot Coast
on Francisco construction Francisco			5.	7.3	[X] Benton	ite Chips ar Bentonite	=	e - Cemen e - Sand S	
			٠.		10.00	e control		s - Sanu S	nurry
5. Material Used To Fill \	Well / Dr	ilhole			From (ft.)	To (ft)	Cubic Feet		-
Topsoil					Surface	0.5	0.01		
Granular Bentonite					0.5	1.5	0.02		
3/8" Hole Plug					1.5	13.5	0.26		
6. Comments							EL THE		F 112
MW-3									
7 Punamida	<u> </u>						The second second second	ID 11 4	S
7. Supervision of Worl		- 9 Costina I	ioona - #	Deta of F	line 9 Casta	n (man lel al hace -		VR Use C	
Robert E. Lee & Associa		ig & Sealing L	icense #	Date of FI	8/10/2021) Date Received	Note	d By
Street or Route	ics, Ille.			l fra	elephone Nun		Comments		
	ntennial	Centre Blvd			920) 662-9				
City		Stat	e ZIP C				Work	Date	Signed
Hobart		l w		155-	1000	Person Doing			Signed 8-11-21

State of Wis., Dept. of Natural Resources dnr.wi.gov

MW-4

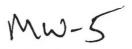
Well / Drillhole / Borehole Filling & Sealing Form 3300-005 (R 4/08) Page 1 of

Page 1 of 2

Notice: Completion of this report is required by chs. 160, 281, 283, 289, 291-293, 295, and 299, Wis. Stats., and ch. NR 141, Wis. Adm. Code. In accordance with chs. 281, 289, 291-293, 295, and 299, Wis. Stats., failure to file this form may result in a forfeiture of between \$10-25,000, or imprisonment for up to one year, depending on the program and conduct involved. Personally identifiable information on this form is not intended to be used for any other purpose. Return form to the appropriate DNR office and bureau. See instructions on reverse for more information.

Route to:

☐ Verification Only o	of Fill and Sea	I F	Drinking Waste M	Water Ianagemen		Watershed/Wa Other:	stewater [X	Remedi	ation/Redevelopn	nent
1. Well Location Inform	nation	7 7 1 1	77.7		2. Facility	/ Owner Info	ormation	指加		
	WI Unique Well #	of Hic	ap#		Facility Name					
WINNEBAGO	Removed Well M	W4					Transfer Co (Forme	r)		
Lattitude / Longitude (Degr			ode (see in	structions)	Facility ID (F	ID or PWS)				
Estimate / Estignate (Degr	'N		ode (ace iiii	an accorda			0371120368			
		1			License/Perr	nit/Monitoring	#			
	_^	<u>' — —</u>								
WIN NW W SE	Section	Towns	hip Rang	e [x] E	Original Well	Owner				
or Gov't Lot #	36	18	N 14	Пw	Present Well	Oumor				
Well Street Address		-			r resent vven	Owner				
2655 STH 116					Mailing Addr	ess of Presen	t Owner			
Well City, Village or Town			Well ZIP Co	ode	Trialing / Gu	055 011 (0501)	· Owner			
Town of Rushford			54980-		City of Prese	nt Owner		State	ZIP Code	
Subdivision Name			Lot#					0.0.0		
					4 Pump I	iner Screen	n, Casing & Seali	na Mate	rial	
Reason For Removal From	Service WI Un	ique Well #	of Replacen	nent Well						٦
Site Closure					4	l piping remov	red?	[v]	Yes No L	N/A
3. Well / Drillhole / Bor				11	Liner(s) re				Yes No	-l _{N/A}
[X] Monitoring Well	Original C	onstruction	Date (mm/c	dd/yyyy)	Screen re	moved?		[A]	Yes No	
Water Well					Casing let	ft in place?		님	Yes [X]No [N/A
=			Report is a	vailable,	Was casir	ng cut off belo	w surface?		Yes X No [-IN/A
Borehole / Drillhole	please at	tacn.			Did sealin	g material rise	e to surface?		Yes No	¬N/A
Construction Type:		_	-		Did mater	ial settle after	24 hours?			JN/A
[X] Drilled	Oriven (Sandpoint)	L	Dug			was hole reto				I _{N/A}
Other (specify):					with water	from a known	ised, were they hydrosafe source?	ateo [x]	Yes DNo C	$\exists_{N/A}$
Formation Type:					Required Me	thod of Placing	g Sealing Material			
[X] Unconsolidated Form	ation	Bedrock				ctor Pipe-Grav	ity 🔲 Conductor I	Pipe-Pump	ped	
Total Well Depth From Gro		Casing Dia	meter (in.)		X Screen	ed & Poured nite Chips)	Other (Expla	ain):		
	13.5			2.38	Sealing Mate					
Lower Drillhole Diameter (in.)	Casing De	pth (ft.)		1 🗀 🧻	ement Grout		Clay-San	d Slurry (11 lb./ga	al. wt.)
	8		100/000		Sand-C	Cement (Concr	rete) Grout	Bentonite	-Sand Slurry " "	
Mas well secular space or	mutada [] _{Yes} [] _{No} □	Unknown	Concre	ite		Bentonite	Chips	
Was well annular space gr				OHRIOWH			fonitoring Well Bore	holes Only	y :	
If yes, to what depth (feet)	Dept	h to Water	(feet)	34	[X] Benton	ite Chips	L Benton	nite - Cem	ent Grout	
			٠١٠	71	[X] Granul	ar Bentonite	☐ Bentor	nite - Sano	Slurry	
5. Material Used To Fill	Well / Drillhole				From (ft.)	To (ft)	Cubic Fee	t	-20 02 00	
Topsoil					Surface	0.5	0.01		_	
Granular Bentonite	-				0.5	1.5	0.02			
3/8" Hole Plug					1.5	13.5	0.26			
6. Comments				100	1.0	10.0	0.20	100		
MW-4										
7. Supervision of Wor								ONR Use		
Name of Person or Firm D		ling Licen	se#	Date of Fi		g (mm/dd/yyy)) Date Received	No	ted By	
Robert E. Lee & Associa	tes, Inc.				8/10/2021				d and	
Street or Route					elephone Nun		Comments			
	entennial Centre		hin -		920) 662-				THE LETT	.,,,,
City		State	ZIP Code		Signature of	Person Doing	vvork	Da	8-11-2	1
Hobart		WI	54155-			. /			0-11-0	1



State of Wis., Dept. of Natural Resources dnr.wi,gov

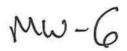
Well / Drillhole / Borehole Filling & Sealing

Form 3300-005 (R 4/08)

Page 1 of 2

Notice: Completion of this report is required by chs. 160, 281, 283, 289, 291-293, 295, and 299. Wis. Stats., and ch. NR 141. Wis. Adm. Code. In accordance with chs. 281, 289, 291-293, 295, and 299, Wis. Stats., failure to file this form may result in a forfeiture of between \$10-25,000, or imprisonment for up to one year, depending on the program and conduct involved. Personally identificable information on this form is not intended to be used for any other purpose. Return form to the appropriate DNR office and bureau. See instructions on reverse for more information.

		Ro	ute to					-	7		
Verification Only of	Fill and Seal		=	nking W ste Mai	/ater nagemen		Vatershed/Wa Other:	stewater [3	K] Remedia	ation/Redeve	lopment
1. Well Location Informa	ation			-			/ Owner Info	ormation	ami ser	#1 /E · ×	-
	VI Unique Well # of	Hic	ap#	100		Facility Name	A STATE OF THE STA		1900-1		
i IR	Removed Well MW5						Panzen 7	Transfer Co (Forme	er)		
WINNEBAGO .				!4		Facility ID (F	ID or PWS)				
Lattitude / Longitude (Degre		etnoa C	ooe (se	ee insti	uctions)	(4)		0371120368			
	'N					License/Perr	nit/Monitoring	#			
	·w .		. — .								
%/% NW % SE	Section	Towns	nip F	Range	[x] E	Original Well	Owner				
or Gov't Lot #	36	18	N	14	Π̈́w						
Well Street Address						Present Well	Owner				
2655 STH 116						Mailian Adds	ess of Presen	1 Ouman			
Well City, Village or Town			Well Z	IP Cod	e	ivialling Addr	ess of Presen	it Owner			
Town of Rushford			5498	80-		City of Prese	nt Owner		State	ZIP Code	
Subdivision Name			Lot #			Oily or ricos	an Owner		Olaic	Zii Oode	
		187-11-8	(0		-6187-0	4. Pump, L	Iner, Screen	n, Casing & Seali	ing Mater	rial	
Reason For Removal From	Service WI Unique	vvell #	of Repl	laceme	nt vveii				[x]		□ _{N/A}
Site Closure	-				•	1	I piping remov	/ear	[x]		
3. Well / Drillhole / Bore			D 1. 1			Liner(s) re			[x]		
X Monitoring Well	Original Cons	truction	Date (i	mmvaa	yyyy)	Screen re				[v]	
Water Well			_				ft in place?				
Borehole / Drillhole	If a Well Con-		Repor	rt is ava	ailable,	1	ng cut off belo			Yes X No	
Construction Type:				-			g material rise			Yes No	
	iven (Sandpoint)	Г	Dug				ial settle after			Yes [X] No	
	iven (Sanopoint)	_] Dug				was hole reto			Yes ∐No	X N/A
Other (specify):								ised, were they hydi i safe source?	ated [x]	Yes LINO	N/A
Formation Type:	_							g Sealing Material			
[X] Unconsolidated Forma	tion	Bedrock					ctor Pipe-Grav ed & Poured			red	
Total Well Depth From Grou	und Surface (ft.) Ca 13.5	sing Dia	meter		2.38		nite Chips)	Other (Expla	ain):		
Lower Drillhole Diameter (in	.) 8 Ca	sing De	pth (ft.))		Neat C	ement Grout		Clay-Sand	d Slurry (11 li	b./gal. wt.)
	8					1 ==	Cement (Conci	rete) Grout	Bentonite	-Sand Slurry	
Was well annular space gro	uted? []Ye	s [No	\Box u	Inknown	Concre		L	Bentonite		
If yes, to what depth (feet)?			(feet)			For Monitorin	ng Wells and N	Monitoring Well Bore			
in yes, to what depth (leet)?	Верине	vvalci	6.5	3		[X] Benton	ite Chips		nite - Ceme		
		(د، و	, 0		[X] Granul	ar Bentonite	<u></u> Bentoi	nite - Sand	Slurry	
5. Material Used To Fill W	/ell / Drillhole			716		From (ft.)	To (ft.)	Cubic Fee	t		
Topsoil						Surface	0.5	0.01			
Granular Bentonite						0.5	1.5	0.02			
3/8" Hole Plug						1.5	13.5	0.26			
6. Comments											
MW-5											
7. Supervision of Work			7.				THE PERSON	CHANGE AND A	DNR Use	Only	
Name of Person or Firm Do		Licen	se#	l	ate of Fi	lling & Sealing	g (mm/dd/yyyy			ted By	
Robert E. Lee & Associate						8/10/2021			19.	T situ	
					elephone Nun	nber	Comments		This is a second	1 1 1	
	tennial Centre Blvd	l			(920) 662-9	9641	1	e i mele		
City		State	ZIP C			Signature of	Person Doing	Work	Dat	te Signed	1.
Hobart		33/I	1 54	155		/	-		- 1	0-11-	0



State of Wis., Dept. of Natural Resources dnr.wi.gov

Well / Drillhole / Borehole Filling & Sealing

Form 3300-005 (R 4/08)

Page 1 of 2

Notice: Completion of this report is required by chs. 160, 281, 283, 289, 291-293, 295, and 299, Wis. Stats., and ch. NR 141, Wis. Adm. Code. In accordance with chs. 281, 289, 291-293, 295, and 299, Wis. Stats., failure to file this form may result in a forfeiture of between \$10-25,000, or imprisonment for up to one year, depending on the program and conduct involved. Personally identificable information on this form is not intended to be used for any other purpose. Return form to the appropriate DNR office and bureau. See instructions on reverse for more information.

☐ Verification Only o	of Fill and S	Seal		ute to: Drinking V Waste Ma		. =	Vatershed/Was Other:	stewater [3	K]Remedia	ation/Redevelopmen
1. Well Location Inform	nation		3-57	13.4		2. Facility	/ Owner Info	rmation		
County	WI Unique W		Hica	ap#		Facility Name				
WINNEBAGO	Removed We	MW6						ransfer Co (Form	er)	
Lattitude / Longitude (Degr	oos and Minu		od Co	de (see ins	tructions)	Facility ID (F	ID or PWS)			
e constant (Degi	ces and wind	'N	100 00	ide (see ii isi	u dedons)			0371120368		
		N				License/Pern	nit/Monitoring	#		
		'w _	- —				_			
%/% NW % SE	Sect	ion T	ownsh	ip Range	[x] E	Original Well	Owner			
or Gov't Lot #	3	66	18	N 14	Π̈́w	Present Well	2			
Well Street Address						Present vveii	Owner			
2655 STH 116						Mailing Adds	ess of Present	Oumar		
Well City, Village or Town			V	Vell ZIP Coo	de	avialiting Audit	ess of Flesent	Owner		
Town of Rushford				54980-		City of Prese	nt Owner		State	ZIP Code
Subdivision Name			L	ot#		Only or riese	in Onlici		Diale	Zir Code
						4 Dump I	Iner Screen	, Casing & Seal	ing Mate	dol do
Reason For Removal Fron	Service W	Unique W	/ell # o	of Replacement	ent Well					
Site Closure			_		_	Pump and	l piping remove	ed?	[x]	
3. Well / Drillhole / Bor	Committee of the second					Liner(s) re				Yes $\square_{N_0} [x]_{N_i}$
X Monitoring Well	Origina	al Constru	ction [Date (mm/do	d/yyyy)	Screen re	moved?			Yes [X] No N
						Casing lef	t in place?			Yes No No
Water Well			uction	Report is av	ailable,	Was casir	ng cut off belov	v surface?		Yes No No
Borehole / Drillhole	pleas	e attach.				Did sealin	g material rise	to surface?		Yes \square_{No} \square_{N}
Construction Type:			_	1		Did mater	ial settle after :	24 hours?	닏	Yes [X] No N
X Drilled	Oriven (Sandpo	oint)		Dug			was hole reto			Yes INo No
Other (specify):						with water	e chips were us from a known	sed, were they hyd safe source?	rated [x]	Yes No No
Formation Type:								Sealing Material		
[X] Unconsolidated Form	ation	Пве	drock			Conduc	ctor Pipe-Gravi	y Conductor	Pipe-Pump	ed
Total Well Depth From Gro		(ft.) Casir	10 Diar	meter (in.)			ed & Poured nite Chips)	Other (Expl	ain):	
	13.5				2.38	Sealing Mate	Haracon Control Control			
Lower Drillhole Diameter (in.)	Casir	ng Dep	oth (ft.)			ement Grout		Clay-San	d Siurry (11 lb./gal. w
	8					Sand-C	Cement (Concre	ete) Grout	Bentonite	-Sand Slurry " "
Mas well service space or	en de de	Yes		No Di	Jnknown	Concre	te		Bentonite	Chips
Was well annular space gr					JIMORAN			onitoring Well Bore	eholes Only	<i>t</i> :
If yes, to what depth (feet)	7	Depth to V				[X] Benton		☐ Bento	nite - Ceme	ent Grout
			4.	SZ-		X Granula	ar Bentonite	☐ Bento	nite - Sand	Slurry
5. Material Used To Fill	Well / Drillho	le				From (ft.)	To (ft.)	Cubic Fee	t	
Topsoil						Surface	0.5	0.01		124.
Granular Bentonite						0.5	1.5	0.02		
3/8" Hole Plug						1.5	13.5	0.26		
6. Comments						1.0	15.5	0.20	HIX-THE	
MW-6	4									
7. Supervision of Wor	k						711+11	A SALIM	DNR Use	Only
Name of Person or Firm D	oing Filling &	Sealing	Licens	e#	Date of Fi		(mm/dd/yyyy	Date Received	No	led By
Robert E. Lee & Associa	tes, Inc.					8/10/2021		- dr. 951 m.		
Street or Route					1.57	elephone Num		Comments		
No.	entennial Cen				(920) 562-9		//		
City		Sta	1	ZIP Code		Signature of	Person Doing	Work	Dat	te Signed
Hobart	97	\	VI	54155-				200	2	3-11-21

MW-7

State of Wis., Dept. of Natural Resources dnr.wi.gov

Well / Drillhole / Borehole Filling & Sealing Form 3300-005 (R 4/08) Page 1 of 2

Notice: Completion of this report is required by chs. 160, 281, 283, 289, 291-293, 295, and 299. Wis. Stats... and ch. NR 141, Wis. Adm. Code. In accordance with chs. 281, 289, 291-293, 295, and 299, Wis. Stats... failure to file this form may result in a forfeiture of between \$10-25,000, or imprisonment for up to one year, depending on the program and conduct involved. Personally identifiable information on this form is not intended to be used for any other purpose. Return form to the appropriate DNR office and bureau. See instructions on reverse for more information.

	Route to:		7000	f. 1	
Verification Only of Fill and Seal	Drinking Water Waste Managemen	=	Vatershed/Wa Other:	stewater [X]Rem	ediation/Redevelopment
1. Well Location Information		2. Facility	/ Owner Info	rmation	
County WI Unique Well # of	Hicap #	Facility Name	•		
WINNEBAGO Removed Well MW7_				ransfer Co (Former)	
	hod Code (see instructions)	Facility ID (F	ID or PWS)		
'N	nos cose (see mensemen)			0371120368	
		License/Perr	nit/Monitoring	#	
*_,wl_		Original Well	Owner		
J. S.	ownship Range [x] E	Original Well	Owner		
or Gov't Lot# 36	18 N 14 W	Present Well	Owner		
Well Street Address					
2655 STH 116		Mailing Addr	ess of Presen	t Owner	
Well City, Village or Town	Well ZIP Code				
Town of Rushford	54980-	City of Prese	nt Owner	State	ZIP Code
Subdivision Name	Lot#				
Reason For Removal From Service WI Unique V	Vell # of Replacement Well	4. Pump, L	iner, Screen	n, Casing & Sealing Ma	ate <u>rial</u>
Site Closure		Pump and	l piping remov	red?	[x] _{Yes} □ _{No} □ _{N/A}
3. Well / Drillhole / Borehole Information		Liner(s) re	moved?		[x] _{Yes} \square_{No} $\square_{N/A}$
Original Constr	uction Date (mm/dd/yyyy)	Screen re	moved?		[x] _{Yes} □ _{No} □ _{N/A}
X Monitoring Well		Casing le	ft in place?		$\square_{Yes} [\mathbf{X}]_{No} \square_{N/A}$
Water Well If a Well Consti	ruction Report is available,	Was casir	ng cut off belo	w surface?	Tyes X No DN/A
Borehole / Drillhole please attach.			g material rise		[X] _{Yes} \square_{No} $\square_{N/A}$
Construction Type:			ial settle after	1 1111111111111111111111111111111111111	$\square_{Yes} [\mathbf{x}]_{No} \square_{N/A}$
[X] Drilled Driven (Sandpoint)	Dug	If yes	was hole reto	opped?	□Yes □No XNA
Other (specify):		If bentonit	e chips were u	sed, were they hydrated safe source?	[x] _{Yes} \square_{No} $\square_{N/A}$
Formation Type:				g Sealing Material	- 1100 — 110 — 1107
	edrock		ctor Pipe-Grav	ity Conductor Pipe-Po	umped
	ng Diameter (in.)	X Screen	ed & Poured nite Chips)	Other (Explain): _	
13.5	2.38	Sealing Mate			
Lower Drillhole Diameter (in.) Casi	ng Depth (ft.)		ement Grout	Clay-5	Sand Slurry (11 lb./gal. wt.
8	***************************************	Sand-C	Cement (Concr	rete) Grout Bento	nite-Sand Slurry " "
Was well annular space grouted?	□ No □ Unknown	Concre	ite	☐ Bento	nite Chips
		For Monitoni		fonitoring Well Boreholes (-
	Vater (feet)		ite Chips		
2	10.01	[X] Granul	ar Bentonite	Bentonite - S	and Slurry
5. Material Used To Fill Well / Drillhole		From (ft)	To (ft.)	Cubic Feet	
Topsoil		Surface	0.5	0.01	
Granular Bentonite		0.5	1.5	0.02	
3/8" Hole Plug		1.5	13.5	0.26	
6. Comments					T. Dell'Estate
MW-7					
7 Companiel an of March				1 punt	les Out
7. Supervision of Work Name of Person or Firm Doing Filling & Sealing	License # Date of F	illing & Scotle	g (mm/dd/yyy		Jse Only Noted By
Robert E. Lee & Associates, Inc.	LICEISE # Date OF	8/10/2021		y) Date Neceived	Noted by
Street or Route	l In	elephone Nun		Comments	Take Williams
1250 Centennial Centre Blvd		920) 662-			
City	ate ZIP Code		Person Doing	Work	Date Signed , , O
155.0	WI 54155-	(1-		0-11-2

MW-8R

State of Wis., Dept. of Natural Resources dnr.wi.gov

Well / Drillhole / Borehole Filling & Sealing Form 3300-005 (R 4/08) Page 1 of 2

Notice: Completion of this report is required by chs. 160, 281, 283, 289, 291-293, 295, and 299, Wis. Stats., and ch. NR 141, Wis. Adm. Code. In accordance with chs. 281, 289, 291-293, 295, and 299, Wis. Stats., failure to file this form may result in a forfeiture of between \$10-25,000, or imprisonment for up to one year, depending on the program and conduct involved. Personally identifiable information on this form is not intended to be used for any other purpose. Return form to the appropriate DNR office and bureau. See instructions on reverse for more information.

☐ Verification Only	of Fill and Seal		e to: Drinking Water Waste Managem		Watershed/Wa	stewater [3	∢] Remedia	ation/Redevelopment
1. Well Location Inform	nation				/ Owner Info	ormation		reme governe
County	WI Unique Well # of	Hicap	#	Facility Nam	The state of the s	Officauoti	CHIEF CHIEF	teritoria de la constante de l
•	Removed Well			T dominy than		Fransfer Co (Forme	er)	
WINNEBAGO	MW8			Facility ID (F	ID or PWS)		,	
Lattitude / Longitude (Deg	rees and Minutes) M	ethod Code	(see instruction	is)		0371120368		
'	— — - 'N			License/Per	mit/Monitoring	#		
	·w							
%/% NW	Section	Township	Range [x] E	Original Wel	l Owner			
or Gov't Lot #	36	18	$N = 14 \square V$					
Well Street Address		10	14 v	Present Wel	l Owner			
2655 STH 116								
Well City, Village or Town		We	II ZIP Code	Mailing Add	ress of Presen	it Owner		
Town of Rushford			54980-	City of Deep			lou-t-	710.0-1-
Subdivision Name		Lot	#	City of Prese	ent Owner		State	ZIP Code
				4 Pump I	Iner Screen	n, Casing & Seal	ing Mater	ioi
Reason For Removal From	n Service WI Unique	e Well # of F	Replacement Wel	"				
Site Closure					d piping remov	red?	[x] _\	
3. Well / Drillhole / Box				Liner(s) re			[x]	
[X] Monitoring Well	Original Cons	truction Da	te (mm/dd/yyyy)					
Water Well	-	To see the	W 0 W 0	_	ft in place?		- H	Yes [X] No NA
Borehole / Drillhole	If a Well Con		eport is available,	Was casi	ng cut off belo	w surface?		Yes No NA
Construction Type:	picass attack			Did sealir	ng material rise	e to surface?	[x] _\	
	Debuga (Candaciat)				rial settle after			Yes [X] No DN/A
_	Driven (Sandpoint)	Пп	ug		, was hole reto		rated	Yes No XNA
Other (specify):						used, were they hydrosafe source?	[x]	Yes UNO UN/A
Formation Type:					AND DESCRIPTION OF THE PROPERTY.	g Sealing Material		
[X] Unconsolidated Form	nation	Bedrock			ctor Pipe-Grav	rity Conductor	Pipe-Pump	ed
Total Well Depth From Gr	The second secon	sing Diame	25. 15.		ned & Poured nite Chips)	Other (Expl	ain):	
T	13.5		2.38	Sealing Mate				
Lower Drillhole Diameter	in.) 8 Ca	sing Depth	(π.)		Cement Grout			Slurry (11 lb./gal. wt.
				Concre	Cement (Conci	rete) Grout \Box		-Sand Slurry " "
Was well annular space g	routed? [']Y	es 🔲 N	lo Unknov	un I —		اسا Monitoring Well Bore	Bentonite	NCC 50.7 S # 17 TW
If yes, to what depth (feet)	? Depth to	Water (fee	et)	[X] Benton	nite Chins		nite - Ceme	
	(4)	•	7.42	[x] Granu	ar Bentonite		nite - Sand	
5. Material Used To Fill	Well / Drillhole		444	From (ft.)	To (ft.)	Cubic Fee	-	i
Topsoil				Surface	0.5	0.01		
Granular Bentonite	,			0.5	1.5	0.02		
3/8" Hole Plug				1.5	13.5	0.26		
6. Comments	4-5				1000	0.20	70 7	
MW-8R (MW-8 replace	ement)							
						The second		- A-W
7. Supervision of Wor				FW 00 "	TIME		DNR Use	
Name of Person or Firm D		License	₽ Date of			y) Date Received	Not	led By
Robert E. Lee & Associa	nes, inc.			8/10/2021 Telephone Nur		Comments	THE PARTY NAMED	TO SITE OF THE PARTY.
	entennial Centre Blv	ıj		(920) 662-		Continents		
City			P Code		Person Doing	-Work	Det	le Signed
Hobart		wi	54155-	J.g.10.0.0			۳۵"	6-11-21

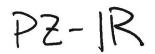
Mw-9

State of Wis., Dept. of Natural Resources dnr.wi.gov

Well / Drillhole / Borehole Filling & Sealing Form 3300-005 (R 4/08) Page 1 of 2

Notice: Completion of this report is required by chs. 160, 281, 283, 289, 291-293, 295, and 299. Wis. Stats., and ch. NR 141. Wis. Adm. Code. In accordance with chs. 281, 289, 291-293, 295, and 299, Wis. Stats., failure to file this form may result in a forfeiture of between \$10-25,000, or imprisonment for up to one year, depending on the program and conduct involved. Personally identificable information on this form is not intended to be used for any other purpose. Return form to the appropriate DNR office and bureau. See instructions on reverse for more information.

☐ Verification Only of Fill and Seal	Route to: Drinking Water Waste Managemen		Watershed/Wa	estewater [x]	Remediatio	n/Redevelopment		
1. Well Location Information		2. Facility	/ Owner Info	ormation	ETECT			
County WI Unique Well # of	Hicap #	Facility Name						
WINNEBAGO Removed WellMW9			Panzen 7	Transfer Co (Former	•)			
Lattitude / Longitude (Degrees and Minutes) Metho	d Code (see instructions)	Facility ID (F	ID or PWS)					
	a code (see instructions)			0371120368				
		License/Perr	nit/Monitoring	#				
· _ · · w _								
1/4 NW 1/4 SE Section To	vnship Range [x] E	Original Well	Owner					
or Gov't Lot # 36	18 N 14	Present Well	Outpor					
Well Street Address		-riesent vven	Owner					
2655 STH 116		Mailing Addr	ess of Presen	t Owner				
Well City, Village or Town	Well ZIP Code	Triuming , tau,	000 011 10001	it owner				
Town of Rushford	54980-	City of Prese	nt Owner	k	State ZIF	P Code		
Subdivision Name	Lot#							
Pagent For Bonard From Contine Mil Unique We	II # of Replacement Well	4. Pump, L	Iner, Scree	n, Casing & Sealin	g Material			
A SAME AND A SAME ASSESSMENT OF THE SAME ASSE	ii # Of Preplacement vven	Pump and	piping remov	vert?	[x] _{Yes}	No DNA		
Site Closure 3. Well / Drillhole / Borehole Information		Liner(s) re			$[x]_{Yes}$			
40.00 (A-0.00	tion Date (mm/dd/yyyy)	Screen re			$[x]_{Yes}$			
X Monitoring Well	aon Date (miradiy))))		ft in place?		□Yes	f1 []		
Water Well If a Well Construe	ction Report is available,		ng cut off belo	w curface?	Tyes	Tari C		
Borehole / Drillhole please attach.	nuon report is uvanable,	1	ig cat on belo ig material rise		$[x]_{Yes}$			
Construction Type:			ial settle after		□Yes			
X Drilled Driven (Sandpoint)	Dug		was hole reti		Yes	F1		
Other (specify):				used, were they hydra	ted [x] _{Yes}			
Formation Type:				g Sealing Material	LAIYes	s LINO LIN/A		
P 1 "			ctor Pipe-Grav		ipe-Pumped			
X Unconsolidated Formation Bed Total Well Depth From Ground Surface (ft.) Casing		[X] Screen	ed & Poured	Other (Explain				
13.5	2.38	Sealing Mate	nite Chips)	- 01.01 (2.410.	<i>y</i>			
	Depth (ft.)		ement Grout		Clay-Sand St	lurry (11 lb./gal. wt		
8	THE STATE OF THE S		Cement (Conc		ž.	and Slurry " "		
	Пи Пи	Concre			Bentonite Ch			
Was well annular space grouted?	□ No □ Unknown			Aonitoring Well Boreh	oles Only:			
If yes, to what depth (feet)? Depth to Wa		X Benton		Bentoni	te - Cement	Grout		
	5.33	[X] Granul	ar Bentonite	☐ Bentoni	te - Sand Slu	urry		
5. Material Used To Fill Well / Drillhole		From (ft.)	To (ft.)	Cubic Feet				
Topsoil		Surface	0.5	0.01		•		
Granular Bentonite		0.5	1.5	0.02				
3/8" Hole Plug		1.5	13.5	0.26				
6. Comments					6.2			
MW-9								
7. Supervision of Work			SHIRE OF THE S	D	NR Use Or	nly		
Name of Person or Firm Doing Filling & Sealing Li	cense # Date of F	iling & Sealin		y) Date Received	Noted	Ву		
Robert E. Lee & Associates, Inc.		8/10/2021						
Street or Route		elephone Nun		Comments				
1250 Centennial Centre Blvd		920) 662-						
City State		Signature of	Person Doing	VVOIK	Date S	Signed 21		



State of Wis., Dept. of Natural Resources dnr.wi.gov

Well / Drillhole / Borehole Filling & Sealing

Form 3300-005 (R 4/08) Page 1 of 2

Notice: Completion of this report is required by chs. 160, 281, 283, 289, 291-293, 295, and 299. Wis. Stats., and ch. NR 141, Wis. Adm. Code. In accordance with chs. 281, 289, 291-293, 295, and 299, Wis. Stats., failure to file this form may result in a forfeiture of between \$10-25,000, or imprisonment for up to one year, depending on the program and conduct involved. Personally identificable information on this form is not intended to be used for any other purpose. Return form to the appropriate DNR office and bureau. See instructions on reverse for more information.

☐ Verification Only of Fill a	and Seal		Drinking Waste M	Water Janagemer	. =	Vatershed/Wa	stewater [3	K]Remedia	ation/Redevelopment			
1. Well Location Information		I LANGE			2. Facility / Owner Information							
County WI Uniq	ue Well # of	Hic	ap#		Facility Name							
WINNEBAGO Remove	ed Well PZ1	2				Panzen T	ransfer Co (Form	er)				
Lattitude / Longitude (Degrees and			odo (soo in	etnuctions)	Facility ID (FI	D or PWS)						
Lattitude / Longitude (Degrees and	12	iethod C	ode (see ii s	structions)			0371120368					
	—'N				License/Pern	nit/Monitoring	#					
	'w											
7/1/2 NW 1/4 SE	Section	Townsl	hip Rang	e [x] E	Original Well	Owner						
or Gov't Lot #	36	18	N 14	Π̈́w								
Well Street Address					Present Well	Owner						
2655 STH 116												
Well City, Village or Town			Well ZIP Co	ode	-Mailing Addn	ess of Present	l Owner					
Town of Rushford			54980-		03. (0			lo	hin o			
Subdivision Name			Lot#		City of Prese	nt Owner		State	ZIP Code			
							Tarren caranti					
Reason For Removal From Service	e WI Uniqu	e Well #	of Replacen	nent Well	4. Pump, L	iner, Screer	n, Casing & Seal					
Site Closure	_				Pump and	piping remov	ed?		Yes \square No \square N/A			
3. Well / Drillhole / Borehole I	nformation	,			Liner(s) re	moved?		[x]	Yes \square_{No} $\square_{N/A}$			
k	Original Con:		Date (mm/c	dd/yyyy)	Screen re	moved?		[x]	Yes No NA			
X Monitoring Well	2:08 9 2:030.0		\$110000		Casing lef	t in place?			Yes ONO ON/A			
Water Weli	If a Well Cor	estruction	Report is a	vailable		g cut off belo	w surface?	$\overline{}$	Yes X No N/A			
Borehole / Drillhole		We assert the	g material rise			Yes DNo DN/A						
Construction Type:					CESTAL STATE OF THE STATE OF TH	ial settle after			Yes [X]No $\square_{N/A}$			
	Sandpoint)	Г	Dug		1 SELECTION OF THE PROPERTY	was hole reto		_				
	on apoint,	_	7009		If bentonite	e chips were u	sed, were they hyd safe source?	rated r1				
Other (specify):								[X]	Yes No No N/A			
Formation Type:	_						Sealing Material					
[X] Unconsolidated Formation		Bedrock				tor Pipe-Grav	· 🗖		ped			
Total Well Depth From Ground Su	rface (ft.) C	asing Dia	ameter (in.)			nite Chips)	Other (Expl	ain):				
26				2.38	Sealing Mate	rials	_	,				
Lower Drillhole Diameter (in.) 8	c	asing De	pth (ft.)		☐ Neat C	ement Grout	<u>_</u>	1 1	d Slurry (11 lb./gal. wt.)			
0				4	Sand-C	ement (Concr	ete) Grout	1	-Sand Slurry " "			
Was well annular space grouted?	[]	es [\bigcap_{N_0}	Unknown	☐ Concre		L	Bentonite				
If yes, to what depth (feet)?		o Water	(foot)		For Monitorin		fonitoring Well Bord					
if yes, to what depth (leet)?	Серин	O Praici	10 -	7	[X] Benton			nite - Cem				
			12.5) ([X] Granula	ar Bentonite	Bento	nite - Sand	Slurry			
5. Material Used To Fill Well / D	rillhole				From (ft.)	To (ft)	Cubic Fee	et				
Topsoil					Surface	0.5	0.01					
Granular Bentonite					0.5	1.5	0.02					
3/8" Hole Plug					1.5	26	0.54					
6. Comments			-	_	1 1.5	20	0.54	ni.				
PZ-1R												
7. Supervision of Work					17.30			DNR Use	Only			
Name of Person or Firm Doing Fill	ling & Sealin	g Licen	se#	Date of F	illing & Sealing	mm/dd/yyy			ted By			
Robert E. Lee & Associates, Inc.	100				8/10/2021			ibe ii	41.5 (1211			
Street or Route				·	elephone Num		Compents					
1250 Centennia	l Centre Blv	d		25	920) 662-9	ACTION OF CO.						
City		State	ZIP Code			Person Doing	Work	Da	te Signed			
Hobart		WI	54155-			-4			8/11/2021			

PZ-2

State of Wis., Dept. of Natural Resources dnr.wi.gov

Hobart

WI

54155-

Well / Drillhole / Borehole Filling & Sealing

Notice: Completion of this report is required by chs. 160, 281, 283, 289, 291-293, 295, and 299. Wis. Stats., and ch. NR 141. Wis. Adm. Code. In accordance

8/11/2021

with chs. 281, 289, 291-293, 295, and 299, Wis. Stats., failure to file this form may result in a forfeiture of between \$10-25,000, or imprisonment for up to one year, depending on the program and conduct involved. Personally identificable information on this form is not intended to be used for any other purpose. Return form to the appropriate DNR office and bureau. See instructions on reverse for more information Route to: X Remediation/Redevelopment Drinking Water Watershed/Wastewater Verification Only of Fill and Seal Waste Management Other: 1. Well Location Information Facility / Owner Information County WI Unique Well # of Removed Well___ Hicap # acility Name Panzen Transfer Co (Former) P7.2 WINNEBAGO acility ID (FID or PWS) Lattitude / Longitude (Degrees and Minutes) Method Code (see instructions) 0371120368 * N icense/Permit/Monitoring # W Original Well Owner 1/4/1/4 Section Township NW SE Range [x] E or Gov't Lot # 36 W resent Well Owner Well Street Address 2655 STH 116 Mailing Address of Present Owner Well City, Village or Town Well ZIP Code Town of Rushford 54980-City of Present Owner State ZIP Code Subdivision Name ot # Pump, Liner, Screen, Casing & Sealing Material WI Unique Well # of Replacement Well Reason For Removal From Service \square_{No} X Pump and piping removed? Site Closure $[x]_{Yes} \square_{No}$ Liner(s) removed? 3. Well / Drillhole / Borehole Information $[x]_{Yes} \square_{No}$ Original Construction Date (mm/dd/yyyy) Screen removed? [X] Monitoring Well [x]_{Yes} \square_{No} Casing left in place? Water Well Yes X No If a Well Construction Report is available, Was casing cut off below surface? Borehole / Drillhole please attach. $[X]_{Yes}$ \square_{No} Did sealing material rise to surface? Construction Type: $\square_{\text{Yes}} [x]_{\text{No}}$ Did material settle after 24 hours? X Drilled Dua Driven (Sandpoint) If yes, was hole retopped? $\square_{\mathsf{Yes}} \square_{\mathsf{No}} [X]_{\mathsf{N/A}}$ If bentonite chips were used, were they hydrated with water from a known safe source? Other (specify): $[x]_{Yes} \square_{No} \square_{N/A}$ Required Method of Placing Sealing Material Formation Type: Conductor Pipe-Gravity Conductor Pipe-Pumped X Unconsolidated Formation Bedrock Screened & Poured Other (Explain): Total Well Depth From Ground Surface (ft.) Casing Diameter (in.) (Bentonite Chips) 2.38 25 Sealing Materials Neat Cement Grout Lower Drillhole Diameter (in.) Casing Depth (ft.) Clay-Sand Slurry (11 lb./gal. wt.) Bentonite-Sand Slurry " " Sand-Cement (Concrete) Grout ■ Bentonite Chips []Yes Was well annular space grouted? No Unknown or Monitoring Wells and Monitoring Well Boreholes Only: If yes, to what depth (feet)? Depth to Water (feet) [X] Bentonite Chips Bentonite - Cement Grout [x] Granular Bentonite Bentonite - Sand Slurry 5. Material Used To Fill Well / Drillhole From (ft.) To (ft.) **Cubic Feet** Surface Topsoil 0.5 0.01 **Granular Bentonite** 0.5 1.5 0.02 1.5 3/8" Hole Plug 25 0.52 6. Comments PZ-2 7. Supervision of Work **DNR Use Only** Name of Person or Firm Doing Filling & Sealing License # Date of Filling & Sealing (mm/dd/yyyy) Date Received Noted By 8/10/2021 Robert E. Lee & Associates, Inc. Street or Route elephone Number Comments 1250 Centennial Centre Blvd 920) 662-9641 Signature of Person Doing Work City State ZIP Code Date Signed