

Memorandum

May 4, 2018

To:	David Morrison, United States Environmental Protection Agency	Ref. No.:	11156937
	Kristina Miller, United States Environmental Protection Agency		
	James Mitchell, United States Environmental Protection Agency		
	Jacob Hassan, United States Environmental Protection Agency		
	Robert Thiboldeau, Wisconsin Department of Health Services		
	John Sager, Wisconsin Department of Natural Resources		
	Pat Schanen, Douglas County		
	Kathy Ronchi, Douglas County		
	Dave Longsdorf, Douglas County		

From:	GHD/dh/23	Tel:	501-224-1926
CC:	Dyron Hamlin, MS, PE, CIH; Bradley Free		
Subject:	Summary of Perimeter Air Monitoring Results: May 3, 2018 – B	etween 00:00) and 23:59

The purpose of this memorandum is to provide Superior Refining Company LLC (SRC) site management and local, state and federal regulators a summary of GHD's site perimeter air monitoring activities and results at the Husky Superior Refinery conducted from May 3, 2018 between 00:00 and 23:59 Central Daylight Time (CDT). Air monitoring activities were conducted in accordance with the Air Monitoring Plan developed in consultation with the United States Environmental Protection Agency, Wisconsin Department of Natural Resources, Wisconsin Department of Health Services, Douglas County Emergency Management Agency, and Douglas County Health and Human Services.

GHD continued to monitor air quality with 15 AreaRAE monitors located at the refinery site perimeter. Monitor maintenance was conducted by GHD following the Site protocols. The AreaRAE monitors were equipped with a photo ionization detector (PID) (10.6 eV lamp) for monitoring volatile organic compounds (VOCs) and electrochemical sensors specific for carbon monoxide (CO), hydrogen sulfide (H₂S), and flammability (LEL). GHD monitored meter status and continuous air quality monitoring results via telemetry from the refinery control room. Results were documented through data logging.

VOC detections were logged above the community action levels at some monitors on May 3, 2018. These readings were investigated with handheld air monitoring equipment and confirmed to be caused by sensor error rather than airborne VOC concentrations from the refinery. Therefore, the VOC detections do not constitute as exceedances of community action levels.




Perimeter monitoring locations and status with respect to community action levels over the period of May 3, 2018 between 00:00 and 23:59 are presented on Figure 1.

Perimeter air monitoring results for VOCs and H₂S over this period are presented on Figures 2 and 3.

The information contained in this memorandum will be considered preliminary until a final Quality Assurance/Quality Control (QA/QC) review of the data is completed. At the completion of the project, all data collected through real-time monitoring will be compiled, summarized, and reported to SRC. Data contained in the final report will go through GHD's final QA/QC process, including review by a GHD Certified Industrial Hygienist (CIH).



es: 2015 TIGER/Line Shapefiles, prepared by the U.S. Census Bureau, 2015; U.S. Geological Survey, National Geospatial Technical Operations Center - National Elevation Dataset, 2015; Imagery © Google.



Legend					
Perimeter Monitoring Locations					
•	COIs Above Community Action Levels				
	COle Delaws Community Action Lawele				

- COIs Below Community Action Levels
- \bullet COIs Above Community Action Levels Due to Sensor Drift and are Not Site Related



HUSKY ENERGY – SUPERIOR REFINERY FIRE SUPERIOR, WISCONSIN

MAY 3, 2018 - 00:00 TO 23:59

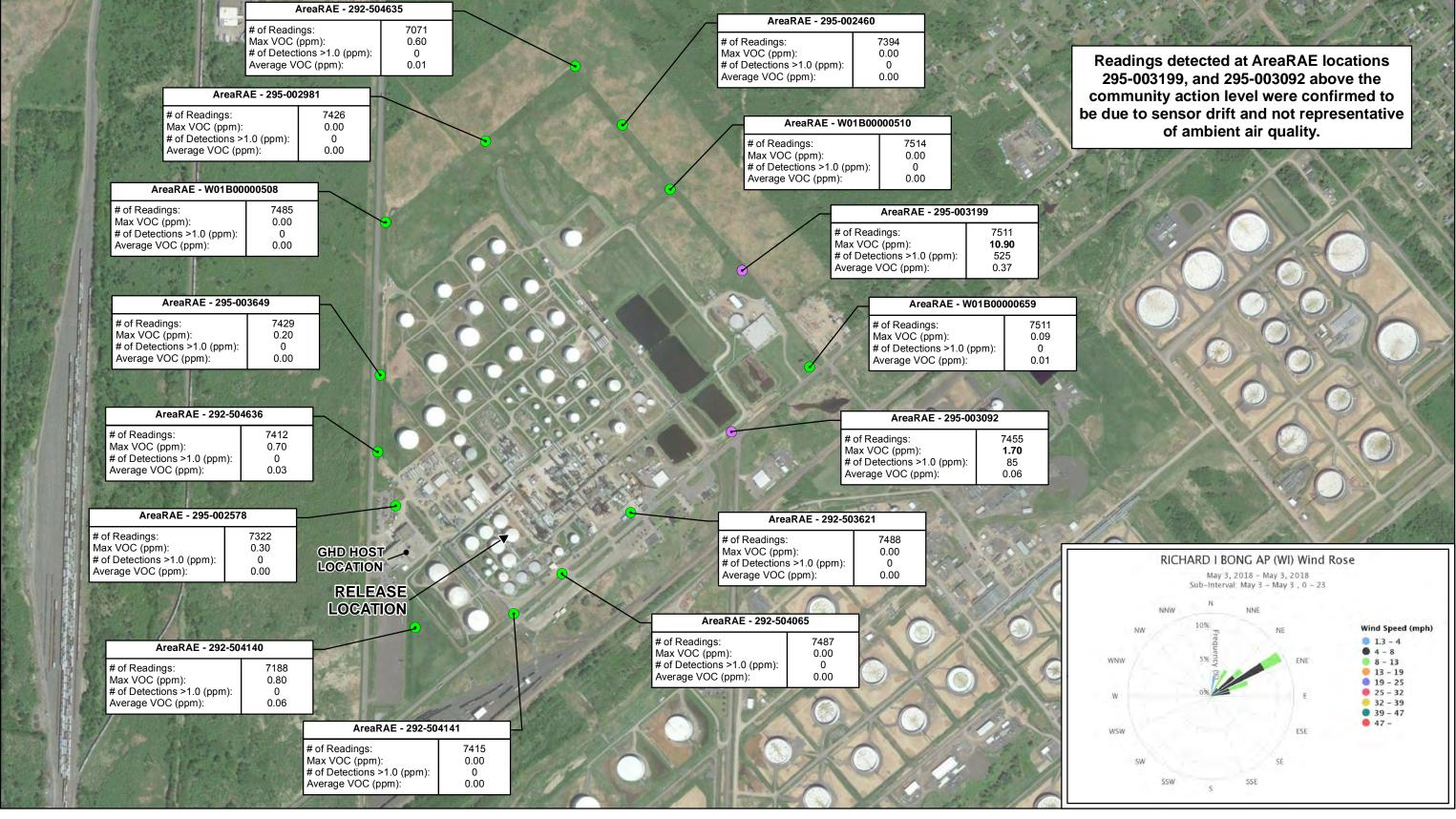
SUMMARY OF PERIMETER ZONE AIR MONITORING RESULTS

May 4, 2018

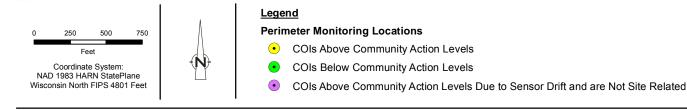
FIGURE 1



11156937-00



ces: 2015 TIGER/Line Shapefiles, prepared by the U.S. Census Bureau, 2015; U.S. Geological Survey, National Geospatial Technical Operations Center - National Elevation Dataset, 2015; Imagery © Google.





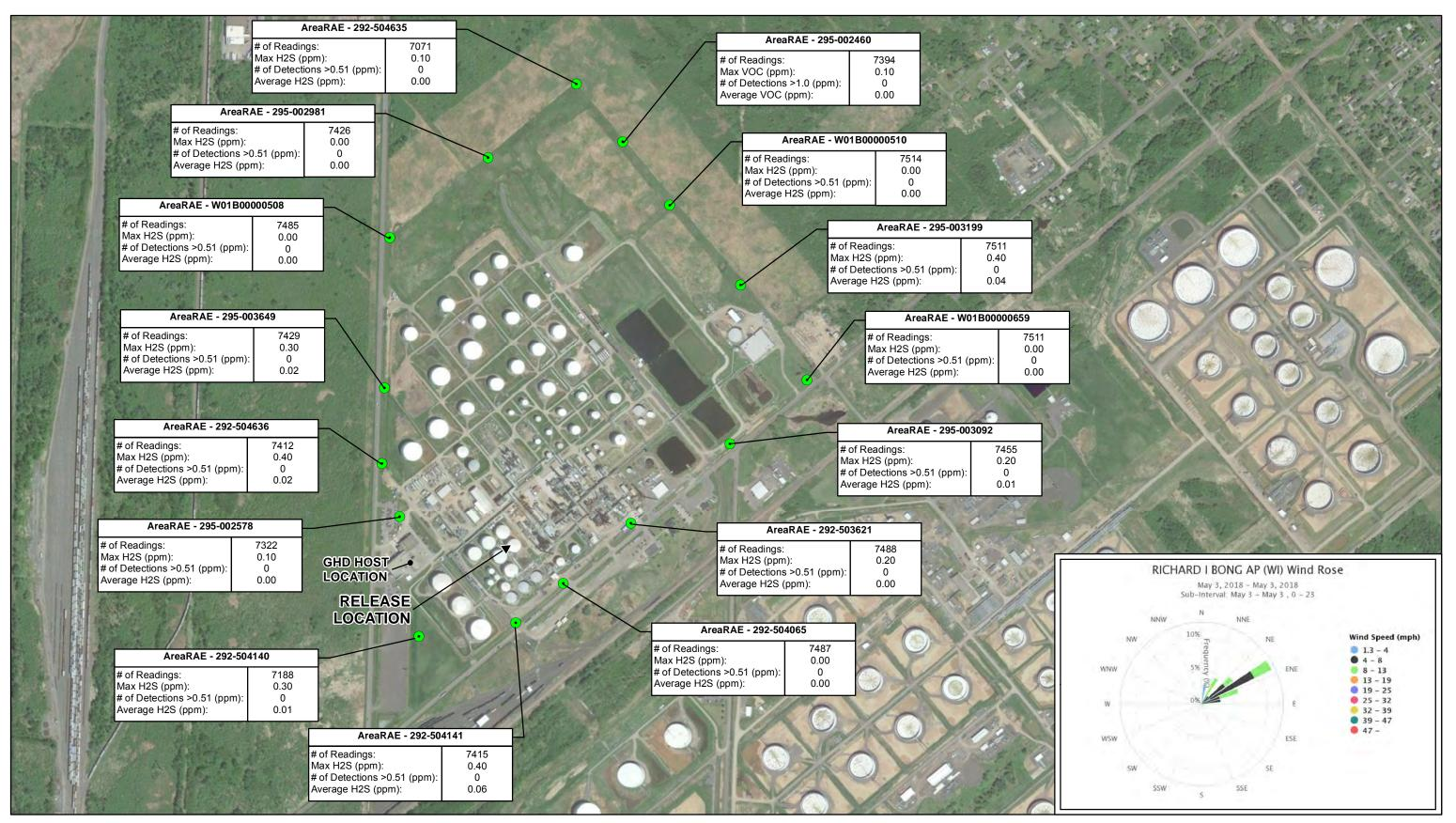
HUSKY ENERGY – SUPERIOR REFINERY FIRE SUPERIOR, WISCONSIN

PERIMETER ZONE AIR MONITORING RESULTS - VOCS (PPM) MAY 3, 2018 - 00:00 TO 23:59

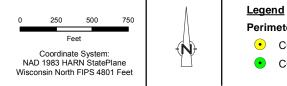
May 4, 2018

11156937-00

FIGURE 2



ces: 2015 TIGER/Line Shapefiles, prepared by the U.S. Census Bureau, 2015; U.S. Geological Survey, National Geospatial Technical Operations Center - National Elevation Dataset, 2015; Imagery @ Google.







HUSKY ENERGY – SUPERIOR REFINERY FIRE SUPERIOR, WISCONSIN

MAY 3, 2018 - 00:00 TO 23:59

PERIMETER ZONE AIR MONITORING RESULTS - H2S (PPM)

FIGURE 3

11156937-00 May 4, 2018

