
# Aquatic Macrophyte Survey of the St. Croix/Gordon Flowage Douglas County, Wisconsin

#### **JANUARY 2008**



Prepared By UW-Stevens Point, Center for Watershed Science and Education B. Swenson, K. Homan, N. Turyk





The St. Croix/Gordon Flowage aquatic macrophyte study and report were the result of a cooperative effort between the Gordon/St. Croix Flowage Association, and University of Wisconsin Stevens Point (UWSP). Thank you all for the collaboration and direction provided. Special thanks to:

- Student Associates at the Center for Watershed Science and Education (CWSE) for assistance with sample collection.
- Lorna & Roger Wilson and Steve & Esther Alf for their assistance in data collection and outstanding hospitality.
- Brian Olson for his assistance in data collection.
- The Lookout Restaurant, ICO (Inter City Oil), and the Trading Post.
- Tuverson's and Wedge's Resorts for their accommodations of workers during the survey.
- Dave Beigel for the use of his boat during the survey.
- Dr. Robert Freckmann, Dr. Emmet Judziewicz, and Darrin Hoverson for aid in plant identification.

## **Table of Contents**

INTRODUCTION 1
METHODS 2
RESULTS & DISCUSSION 4
Simpson Diversity Index 10
Floristic Quality Index 10
Aquatic Invasive Species 13
CONCLUSIONS 14
APPENDIX 17
List of Figures
Figure 1. Survey points for aquatic macrophyte survey using the Wisconsin
DNR point intercept method 2
Figure 2. Depths as they relate to mechanical harvesting on the St.
Croix/Gordon Flowage 4
Figure 3. Dominant sediment type at each sample site in the St. Croix/Gordon
Flowage 5
Figure 4. Frequency of occurrence for aquatic plant species (found at >10% of
the sites) in St. Croix/Gordon Flowage 9
Figure 5. Location and density of northern water milfoil in the St.
Croix/Gordon Flowage
Figure 6. Maximum Coefficient of Conservatism value found at each sample site in the St. Croix/Gordon Flowage 12
Figure 7. Location of curly-leaf pondweed beds in the western portion of the S
Croix/Gordon Flowage, June 2007 13
oroix/ dordon riowage, Jane 2007
List of Tables
Table 1. Aquatic plant species identified in 1994 and 2007 surveys in the St.
Croix/Gordon Flowage
Table 2. Statistics for the 1994 aquatic plant survey in St. Croix/Gordon
Flowage
Table 3. Species diversity index of some northern Wisconsin reservoirs 10
Table 4. Median floristic quality indices for St. Croix/Gordon Flowage,
statewide, and Northern Lakes Forest Flowages 10 Table 5. Coefficient of Conservatism values for species present in the St.
Croix/Gordon Flowage 11
51 517, 551 4511 1 16 wage 11



## INTRODUCTION

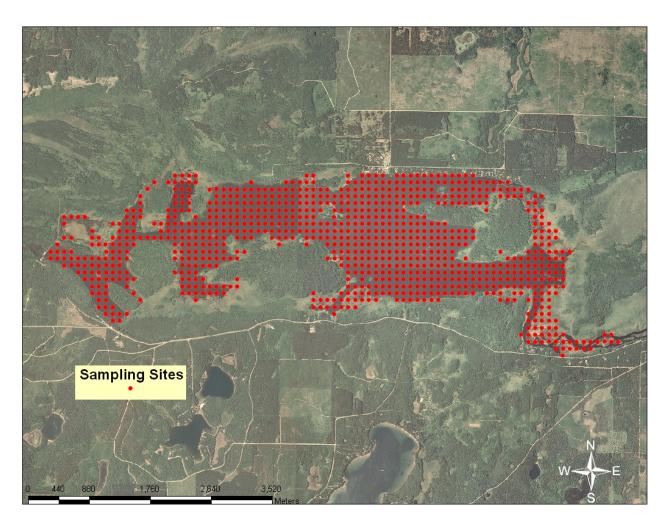
A survey of aquatic plants was conduced in the St. Croix/Gordon Flowage during the summer of 2007. The information in the survey was obtained to evaluate the aquatic plant community and can be used as baseline information or in the development of an aquatic plant management plan. The St. Croix/Gordon Flowage is a 1,913 acre impoundment of the St. Croix River. It is located just west of Gordon in Douglas County. Just below this impoundment is the beginning of the St. Croix National Scenic Riverway.

Aquatic plants play a significant role in a reservoir's ecosystem. They provide habitat for the fishery and other aquatic organisms, stabilize the sediment, reduce erosion, buffer temperature changes and waves, infuse oxygen into the water, and utilize nutrients that may otherwise be used by algae. The species of plants that comprise an aquatic plant community can provide insight into the health of the aquatic ecosystem. Some species are present only in specific conditions and may not be tolerant of disturbance, whereas, other species are very tolerant of such disturbances. Abundant growth of invasive aquatic plant species (such as Eurasian water milfoil and curly-leaf pondweed) can significantly alter the aquatic plant and fish communities in a lake. In Wisconsin the spread of these species is occurring at an alarming rate as they are transported from lake to lake by boats, trailers, and fishing equipment.

## **METHODS**

The aquatic plant survey in the St. Croix/Gordon Flowage was conducted by UW-Stevens Point from July 30-August 3, and August 6-7. The survey was accomplished using the Wisconsin Department of Natural Resources (WDNR) point intercept sampling protocol. The GPS coordinates for the grid which consisted of 894 sites was provided by the WDNR (Figure 1). The grid was laid out with equal spacing between all points; to ensure future replication and thorough coverage of the flowage. The shape of the lake and the size of the littoral zone are the two factors used to determine the number of points and their spacing. The GPS points were uploaded onto an aerial photograph that was used in the field. A handheld GPS unit was also used to locate sampling sites while in the field.

Figure 1. Survey points for aquatic macrophyte survey using the Wisconsin DNR point intercept method.



A pole mounted rake was used to collect an aquatic plant sample at each accessible site. The rake had a double rake head with fourteen teeth on each side with a width of 13.8 inches. After the rake was brought up each species present was assigned a fullness rating. Ratings ranged from 0 (plants not present) to 3 (plants overflowing the rake tines). At each site depth and dominant sediment type were also recorded.

A boat with three survey members was used during the St. Croix/Gordon Flowage survey. Volunteers drove the boats while staff from the UWSP CWSE raked, identified, and recorded aquatic plants. There were a number of points that were inaccessible by boat. If the water was too shallow for the boats kayaks were used to access as many of the points as possible. The rake method was unusable while working from a kayak; because of this only visual observations were made at these sites. Even with kayaks 150 of the sites were not accessible.

Two invasive plants species currently exist in the St. Croix/Gordon Flowage. Eurasian water milfoil, EWM (*Myriophyllum spicatum*) and curly-leaf pondweed, CLP (*Potamogeton crispus*) exist in relatively small numbers near the west end of the flowage. The CLP has been around for at least two years while the Eurasian water milfoil was just discovered in small quantities near the boat landing in July 2007. Because CLP matures, produces turions, and dies off in late June the CLP was surveyed by volunteers in June 2007 using air photos and a handheld GPS units to record the location of CLP beds.

## RESULTS & DISCUSSION

The survey was based on 894 sites that were assigned using the WDNR's point-intercept protocol; 744 of these points were accessible to sample during this survey. Ninety-three percent (691) of the 744 sites had vegetative growth. The points that were not surveyed were inaccessible by boat or kayak; causes included water too shallow, the points were placed on land, or the points were in water which was landlocked. Twenty-nine sites were sampled using the kayaks.

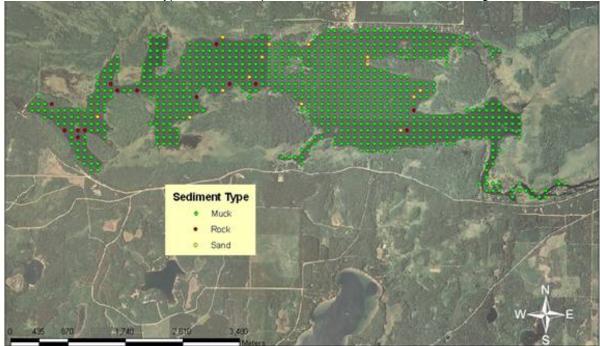
The deepest depth at which aquatic plant growth was found was 17.1 ft. In the St. Croix/Gordon Flowage aquatic plants are capable of growing this deep due to the exceptional level of water clarity; plant growth at such depths is uncommon in many flowages in Wisconsin. Few areas in the Flowage are deeper than 17 feet and, therefore, aquatic plants can grow throughout most of the flowage. The St. Croix/Gordon Flowage is a relatively shallow body of water. Forty-seven percent of the sites sampled had a depth of 3 feet or less; the majority of these sites occur in the eastern portion of the flowage where many of the flowage's residents live (Figure 2).

DEPTH (F

Figure 2. Depths as they relate to mechanical harvesting on the St. Croix/Gordon Flowage.

Dominant sediment type was assessed at each site. Using the DNR protocol for aquatic plant surveys the categories of sand, muck, or rock were given for dominant sediment type; only one classification was allowed per site. Muck was the dominant sediment type throughout the flowage; 96% of the sites had mucky bottoms. Of the remaining sites, 2% consisted of sand and 2% of the sites had sediment predominantly composed of rocks (Figure 3).

Figure 3. Dominant sediment type at each sample site in the St. Croix/Gordon Flowage.



Fifty-eight aquatic plant species were collected and identified in the survey conducted in July/August 2007. This is much higher than the number of species found in eight northern flowages sampled in 1994 where only thirty-seven species of aquatic plants were identified. The survey in 1994 consisted of approximately 320 sites, which is less that half of the number of sites in the 2007 survey. This may account for the difference in the number of species that were identified. A difference in sampling technique may also account for some of this variance. The 2007 survey employed the point-intercept method that was recently adopted by WDNR as recommended methodology, the 1994 survey used the previous WDNR transect method. This involved sampling approximately 80 transects and within each transect four points were selected at varying depths: 0-0.5m, 0.5-1.5m, 1.5-2.5, and the last point at a depth deeper than 2.5m (Weber, et al. 1994). A list of aquatic plant species from both surveys is shown in Table 1.

Table 1. Aquatic plant species identified in 1994 and 2007 surveys in the St. Croix/Gordon Flowage.

Genus\species	Common Name	1994	2007
Alisma trivale	Northern water plantain		х
Asclepias incarnata	Swamp milkweed		х
Bidens beckii	Water marigold	х	х
Brasenia schreberi	Watersheild	Х	х
Calla palustris	Wild calla	Х	х
Carex camosa	Bristly sedge	Х	
Carex sp	Sedges	X	
Ceratophyllum demersum	Coontail	Х	х
Ceratophyllum echinatum	Spiny hornwort		х
Chara spp.	muskgrass	х	х
Cicuta bubifera	Water hemlock		х
Drepanocladus fluitans	water moss	Х	
Dulichium arundinaceum	Three way sedge		х
Eleocharis acicularis	Needle spikerush		х
Eleocharis palustris	Creeping spikerush	х	х
Elodea Canadensis	Common waterweed	х	х
Elodea Nuttallii	Slender waterweed		х
Equisetum fluviatile	Water horsetail		х
Filamenouts Algae			х
Iris versicolor	Northern blue flag	х	х
Lemna minor	Small duckweed	Х	
Lemna trisulca	Forked duckweed	Х	х
Lemna turionifera	Turion duckweed		х
Myosotis scorpioides	Common forget-me-not		х
Myriophyllum sibiricum	Northern water milfoil	Х	х
Myriophyllum spicatum	Eurasian water milfoil		х
Najas flexilis	Slender naiad	Х	х
Najas gracillima	Northern naiad		х
Nitella sp	Stoneworts	Х	
Nuphar variegata	Spatterdock	Х	х
Nymphaea tuberosa (odorata)	White water lily	Х	х
Polygonum amphibium	Water smartweed		х
Potamogeton amplifolius	Large-leaf pondweed	Х	х
Potamogeton berchtoldii (pusillus)	Small pondweed	Х	х
Potamogeton crispus	Curly-leaf pondweed		х
Potamogeton gramineus	Variable pondweed	Х	х
Potamogeton illinoensis	Illinois pondweed		х
Potamogeton natans	Floating-leaf pondweed	Х	х
Potamogeton praelongus	White-stem pondweed		х
Potamogeton richardsonii	Clasping-leaf pondweed	Х	х
Potamogeton robbinsii	Fern-leaf pondweed	х	х
Potamogeton zosteriformes	Flat-stem pondweed	х	х
Potentilla palustris	Marsh cinquefoil	х	х
Potomogeton pectinataus	Sago pondweed	х	х
Ranunculus longirostris	Stiff water crowfoot		х
Rorippa nasturtium-aquaticum	Water cress		х
Saggitaria cristata	Crested arrowhead		х
Sagittaria cuneata	Arum-leaved arrowhead	х	
Sagittaria graminea	Grass-leaved arrowhead		х

Table 1 continued.			
Genus\species	Common Name	1994	2007
Sagittaria spp	Arrowhead		Х
Schoenoplectus subterminalis	Water bulrush	Х	Х
Schoenoplectus validus	Softstem bulrush	Х	Х
Sparganium chlorocarpum	Short-stemed bur-reed	Х	
Sparganium emersum	Softstem bur-reed		Х
Sparganium Eurycarpum	Common bur-reed	Х	Х
Sparganium fluctans	Floating leaved bur-reed		Х
Spirodela polyrhiza	Great duckweed		Х
Typha latifolia	Broad-leaved cattail		Х
Utricularia intermedia	Flat-leaf bladderwort	x	Х
Utricularia minor	Small bladderwort		Х
Utricularia vulgaris	Common bladderwort	Х	Х
Vallisneria americana	Wild celery	Х	Х
Zizania palustris	Wild rice		Х
Zosterella dubia	Water star grass	Х	Х

**Table 2.** Statistics for the 1994 aquatic plant survey in St. Croix/Gordon Flowage.

			Relative	Average
Genus\species	Common Name	Frequency	Frequency	Density
Bidens beckii	Water marigold	17.9	5	2
Brasenia schreberi	Watersheild	12	3.3	2.3
Calla palustris	Wild calla	Not found at transects		
Carex camosa	Bristly sedge	0.6	0.2	1.5
Carex sp	Sedges	1.9	0.5	2.3
Ceratophyllum demersum	Coontail	38.9	10.8	2.6
Chara sp	muskgrass	0.6	0.2	1
Drepanocladus fluitans	water moss	4.5	1.2	2.3
Eleocharis palustris	Common spikerush	0.6	0.2	1.5
Elodea canadensis	Common waterweed	40.8	11.3	2.4
Iris versicolor	Northern blue flag	Not found at transects		
Lemna minor	Small duckweed	3.4	0.9	2.3
Lemna trisulca	Forked duckweed	10.7	3	1.9
Myriophyllum sibericum	Northern water milfoil	16.5	4.6	1.9
Najas flexilis	Slender naiad	7.7	2.1	2.6
Nitella sp	Stoneworts	1.9	0.5	1.1
No vegetation		3.2	0.9	2.5
Nuphar variegatum	Spatterdock	9.2	2.6	2.3
Nymphaea tuberosa				
(odorata)	White water lily	20.1	5.6	2.8
Potamogeton amplfolius	Large-leaf pondweed	22.6	6.3	1.7
Potamogeton berchtoldii	Consult or an above and	40.0	2.0	0
(pusillus)	Small pondweed	12.8	3.6	2
Potamogeton gramineus	Variable pondweed	0.9	0.2	4
Potamogeton natans	Floating-leaf pondweed	1.5	0.4	2.3
Potamogeton pectinatus	Sago pondweed	1.1	0.3	1.7
Potamogeton richardsonii	Clasping-leaf pondweed	11.8	3.3	1.5
Potamogeton robbinsii	Fern-leaf pondweed	61.3	17	3.3
Potamogeton zosteriformes	Flat stom pandwood	27.4	7.6	2.1
	Flat-stem pondweed		7.0	۷.۱
Potentella palustris	Marsh cinquefoil	Not found at transects		

Table 2 (cont.)				
Genus\species	Common Name	Frequency	Relative Frequency	Average Density
Sagittaria cuneata	Arum-leaved arrowhead	0.9	0.2	2
Sagittaria latifolia	Common arrowhead	0.2	0.1	1
Scirpus subterminales	Water bulrush	0.9	0.2	1.3
Scirpus validus	Softstem bulrush	0.4	0.1	2
Sparganium chlorocarpum	Short-stemed bur-reed	1.9	0.5	1.3
Sparganium eurycarpum	Common bur-reed	Not found at transects		
Utricularia intermedia	Flat-leaf bladderwort	0.4	0.1	2
Utricularia vulgaris	Common bladderwort	5.6	1.5	2.2
Vallisneria americana	Wild celery	19	5.3	2.1
Zosterella dubia	Water star grass	1.1	0.3	1

## Frequency of Occurrence

The frequency of occurrence (FO) value is a measure of the percent of the points sampled that had vegetation. For St Croix/Gordon Flowage the FO was 92.9%. The FO value is very high compared to many Northern Wisconsin flowages. This is likely due to the shallow water depths and good water clarity in this flowage.

The most common aquatic plant species found in the St. Croix/Gordon Flowage was fern-leaved pondweed (*Potomogeton robbinsii*). Fern-leaved pondweed occurred at 68% of the sites. The second most abundant aquatic plant species was Coontail (*Ceratophyllum demersum*) which occurred at approximately 60% of the sites. All species which occurred at more than 10% of the sites in the flowage are displayed in Figure 4.

Although northern water milfoil, NWM (*Myriophyllum sibiricum*) had the fifth highest frequency of occurrence it is one of the more noticeable species on the flowage. NWM can demonstrate growth patterns similar to its invasive counterpart Eurasian water milfoil (EWM), however it does not usually spread as rapidly as EWM. In the central portion of the impoundment there are aquatic plant beds which are comprised almost entirely of NWM. In these same locations NWM grows to the surface and may be considered a recreational nuisance (Figure 5).

**Figure 4.** Frequency of occurrence for aquatic plant species (found at >10% of the sites) in St. Croix/Gordon Flowage.

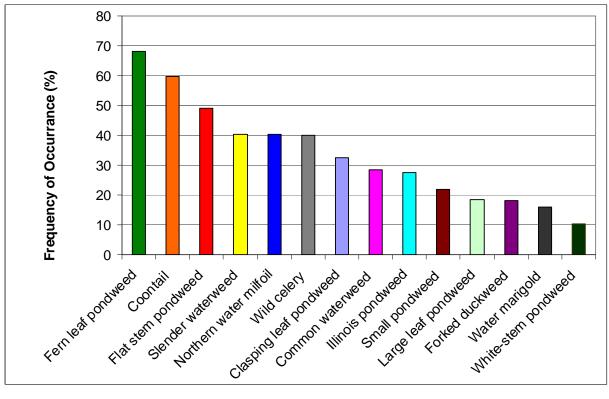
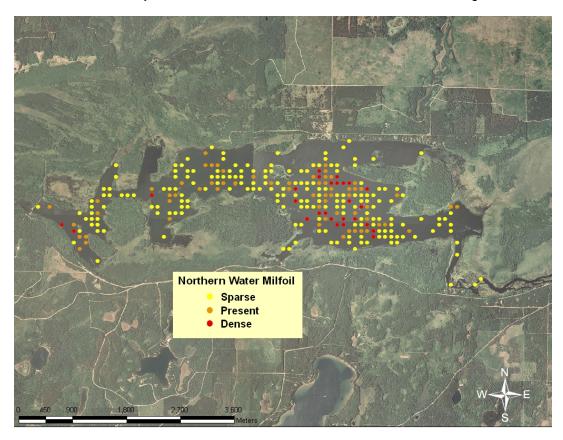


Figure 5. Location and density of northern water milfoil in the St. Croix/Gordon Flowage.



#### SIMPSON DIVERSITY INDEX

The Simpson Diversity Index (SDI) quantifies biodiversity based on a formula that uses the number of species surveyed and the number of individuals per site. The SDI uses a decimal scale; values closer to one represent higher amounts of biodiversity. The SDI of the flowage for the 2007 survey was 0.92. This is the same value found in the 1994 survey. The St. Croix/Gordon Flowage ranked number one out of nine northern Wisconsin flowages surveyed at that time (Table 3).

Table 3. Species diversity index of some northern Wisconsin reservoirs (Weber, 1999).

Reservoir	SDI
St. Croix	.92
Willow*	.90
Caldron Falls	.90
Spirit Reservoir*	.89
Minong	.87
Wissota	.82
Brule	.69
Rainbow*	.67
Gile*	.39
Big Eau Pleine*	.02
* reservoir is subject to fluctuating water levels	

## FLORISTIC QUALITY INDEX

The Floristic Quality Index (FQI) evaluates the closeness of a plant community to undisturbed conditions. Each plant is assigned a coefficient of conservatism (C value) that reflects its sensitivity to disturbance and these numbers are used to calculate the FQI. C values range from 0 to 10, the higher the number, the more intolerant of disturbance. A zero C value is assigned to exotic and most nonvascular species, and therefore these species are not included in the calculation. The FQI for the St. Croix/Gordon Flowage was 38.4; this is higher than the median FQI for statewide lakes and reservoirs and northern lakes and forest flowages (NLFF) (Table 4). The median FQI and median average c value for St. Croix/Gordon Flowage are above the statewide values for flowages.

**Table 4.** Median floristic quality indices for St. Croix/Gordon Flowage, statewide, and Northern Lakes Forest Flowages.

	Median species #	Median average C value	Median FQI
St. Croix/Gordon Flowage	41	6.1	38.4
Statewide	13	6.0	22.2
NLFF	23.5	6.2	28.3

Nichols, et al. 1998

In St. Croix/Gordon Flowage the c value ranged from 1 to 10 (Table 5). The only invasive species sampled was *Potomogeton crispus*, or curly-leaf pondweed, which has a c value of 0. Spiny hornwort, floating bur-reed, and small bladderwort all have c values of 10 (Table 5). Thirty percent of the species found in St. Croix/Gordon Flowage had a c value of 8 or greater indicating the good health of the aquatic plant community. The species with the highest frequency of occurrence was fern-leaf pondweed; it has a c value of 8. Figure 4 shows the highest c value at each sampling site. Many of the sites have a c value of 8 which in many cases is associated with the fern leaf pondweed. Fern-leaf pondweed is an indicator of a healthy aquatic ecosystem and is present in much of the St. Croix/Gordon Flowage.

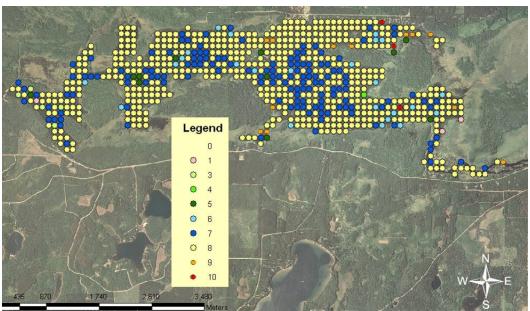
**Table 5.** Coefficient of Conservatism values for species present in the St. Croix/Gordon Flowage.

Scientific Name	Common Name	Coefficient of
		Conservatism (c)
Ceratophyllum echinatum*	Spiny hornwort	10
Sparganium fluctuans	Floating leaved bur-reed	10
Utricularia minor	Small bladderwort	10
Calla Palustris	Wild calla, water arum	9
Dulichium arundinaceum	Three-way sedge	9
Sagittaria graminea	Grass-leaved arrowhead	9
Schoenoplectus subterminalis	Water bulrush	9
Sparganium emersum	Softstem bur-reed	9
Utricularia intermedia	Flat-leaf bladderwort	9
Bidens Beckii	Water marigold	8
Potamogeton praelongus	White-stem pondweed	8
Potamogeton Robbinsii	Fern-leaf pondweed	8
Potentilla palustris	Marsh cinquefoil	8
Sagitaria cristata	Crested arrow-head	8
Sagittaria rigida	Stiff arrow-head	8
Sagittaria spp.	Arrow-head	8
Zizania palustris	Wild rice	8
Brasenia schreberi	Watersheild	7
Chara sp.	Muskgrass	7
Cicuta bulbifera	Bulbearing water hemlock	7
Elodea Nuttallii	Slender waterweed	7
Equisetum fluviatile	Water horsetail	7
Myriophyllum sibiricum	Northern water milfoil	7
Najas gracillima	Northern naiad	7
Potamogeton amplifolius	Large-leaf pondweed	7
Potamogeton gramineus	Variable pondweed	7
Potamogeton pusillus	Small pondweed	7
Ultricularia vulgaris	Common bladderwort	7
Eeleocharis palustris	Creeping Spikerush	6
Eleocharis palustris	Common spikerush	6

Scientific Name	Common Name	Coefficient of Conservatism
Lemna trisulca	Forked duckweed	6
Najas flexilis	Slender naiad	6
Nuphar variegata	Spatterdock	6
Nymphaea odorata	White water lily	6
Potamogeton illinoensis	Illinois pondweed	6
Potamogeton zosteriformis	Flat-stem pondweed	6
Ranunculus longirostris	Stiff water crowfoot	6
Vallisneria americana	Wild celery	6
Zosterella dubia	Water star grass	6
Asclepias incarnata	Swamp milkweed	5
Iris versicolor	Northern blue flag	5
Lemna turionifera	Turion duckweed	5
Potamogeton natans	Floating-leaf pondweed	5
Potamogeton richardsonii	Clasping-leaf pondweed	5
Sparganium Eurycarpum	Common bur-reed	5
Spirodela polyrhiza	Great duckweed	5
Schoenoplectus validus	Softstem Bulrush	4
Scirpus validus	Softstem bulrush	4
Ceratophyllum demersum	Coontail	3
Eleocharis acicularis	Needle spikerush	3
Elodea canadensis	Common waterweed	3
Potamogeton pectinatus	Sago pondweed	3
Typha latifolia	Broad-leaved cattail	1
Myosotis scorpioides	common forget-me-not	0
Potamogeton crispus	Curly-leaf pondweed	0
Rorippa nasturtium-aquaticum	Water cress	0

\*Species of special concern

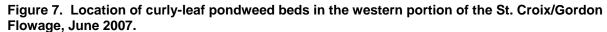
Figure 6. Maximum Coefficient of Conservatism value found at each sample site in the St. Croix/Gordon Flowage.

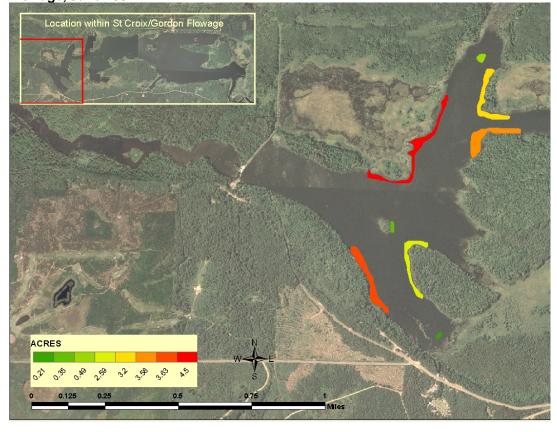


## **AQUATIC INVASIVE SPECIES**

Invasive species have yet to become a major problem in the flowage. EWM has been identified and preliminary steps to control it were taken by the lake association in fall 2007. In June of 2007 a survey was conducted to locate and identify beds of Curly-leaf pondweed. The survey was conducted in June due to the unique life cycle of the plant. Curly-leaf pondweed dies off in late June, releasing phosphorus from their plant tissue into the water. The timing of this can be problematic by fueling filamentous and other algae growth for the balance of the summer. The CLP turions, or winter buds, establish themselves in a suitable substrate shortly after die back. When conditions are right the plant will begin growing later in the summer and into the fall. It resumes growth shortly after ice out; this unique life cycle gives it a head start and a competitive advantage over other aquatic plants. New growth of CLP was sampled during the July/August survey near some of these locations.

The survey found numerous beds which were all located in the western end of the flowage (Figure 7). Beds ranged from 0.2 to 4.5 acres, totaling 18.5 acres. Phosphorus release to the water from these stands during die off depends upon the density. Estimates range from 0.05 kg (low density) to 0.58 kg (dense). At a minimum these stands should be monitored and action to control additional spread should be considered.





## CONCLUSIONS

St. Croix/Gordon Flowage has a large and highly diverse aquatic plant community. The management of the flowage does not involve severe water level fluctuations which allows for more stable conditions for aquatic plants and in some cases may increase the possibility for the presence of rare species that may be less tolerant of disturbance.

Aquatic plant growth is abundant in the flowage due to the shallow depth of water and rich sediments delivered from the St Croix River watershed. Several areas in the flowage have an abundance of northern milfoil (*Myriophyllum sibiricum*), which may be perceived as a recreational nuisance. If this abundant growth restricts adjacent property owners from accessing the open water in the flowage, management designed to provide access to the open water should be considered.

In June, curly-leaf pondweed (*Potamogeton crispus*) comprises more than 18 acres of the western part of the flowage. This plant can become invasive and problematic by releasing nutrients into the warmer June water resulting in nuisance algae blooms throughout the summer. CLP should be monitored annually in June, and if the beds continue to expand management should be considered. CLP is also abundant in the St Croix River upstream of the flowage; with this constant source of new turions it is unlikely CLP will ever be eliminated from the flowage.

Boats and trailers that have visited other lakes can be a primary vector for the transport of aquatic invasive species therefore continued activities at the boat landing by volunteers through the Clean Boats/Clean Waters program is essential. Although the lack of intensive high speed recreational boating helps to preserve the integrity of this water body by reducing the introduction and mobilization of aquatic invasive species, the flowage is situated downstream from both natural and man made lakes. This increases the chances for aquatic invasive species to enter the flowage with its inflowing water. Surveillance for infestation of aquatic invasive species should be conducted routinely throughout the flowage by either trained citizen volunteers or paid personnel.

Aquatic plants play a critical role in the aquatic ecosystem by providing quality habitat and food for fish, invertebrates, birds, and mammals. The plants tie up nutrients which may otherwise be available to algae. Any management activities should be planned to minimize disturbance of the native species and maintain the balance between aquatic plants and algae. In addition, care should be taken to minimize the amount of denuded lake bed as these open spaces provide ideal conditions for aquatic invasive species to become established.

Sediment and nutrients accelerate algae and aquatic plant growth in the flowage. Sediments and nutrients occur naturally in the watershed but can be increased by disturbing near shore land and/or applying agricultural/lawn/garden fertilizer. Protection of the near shore regions in the St. Croix/Gordon Flowage and throughout the watershed will help to reduce the amount of sediment and phosphorus delivered to the flowage. A minimum distance of 35 feet from the water's edge onto shore should have a vegetative buffer in place to provide sufficient filtering of runoff. Healthy vegetated shoreland buffers are comprised of grasses/forbs, shrubs, and trees.

## **APPENDIX**

A-1. Location and density of small bladderwort in the St. Croix/Gordon Flowage.



Floating leaved arrowhead

Sparse

A-2. Location and density of floating leaved arrowhead in the St. Croix/Gordon Flowage.

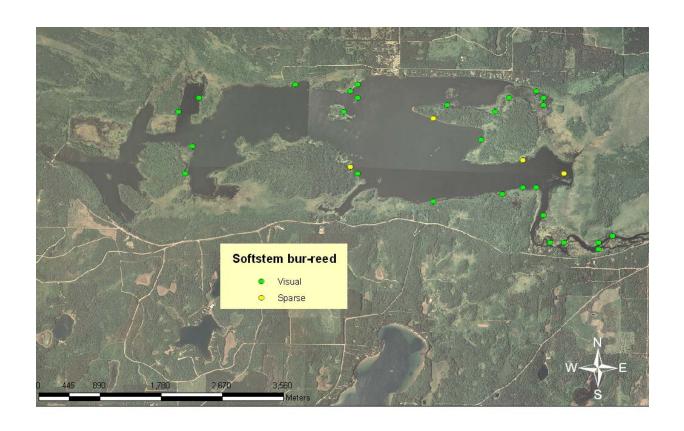
A-3. Location and density of spiny hornwort in the St. Croix/Gordon Flowage.

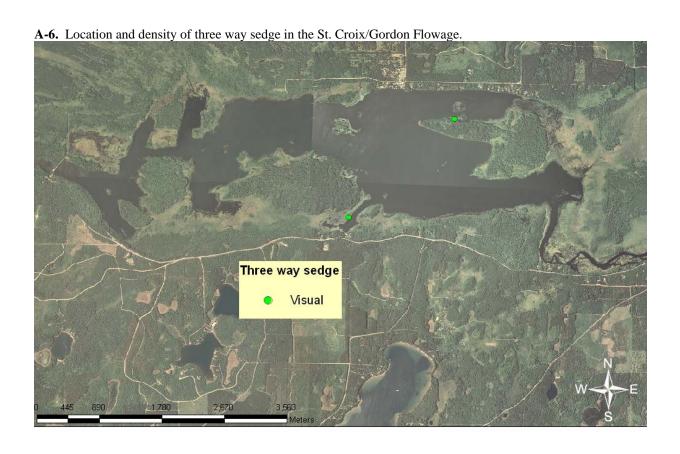


A-4. Location and density of grass-leaved arrowhead in the St. Croix/Gordon Flowage.



**A-5.** Location and density of softstem bur-reed in the St. Croix/Gordon Flowage.





**A-7.** Location and density of wild calla in the St. Croix/Gordon Flowage.



A-8. Location and density of flat-leaf bladderwort in the St. Croix/Gordon Flowage.

