WISCONSIN CONSERVATION DEPARTMENT

DUNDEE

411114

Mk

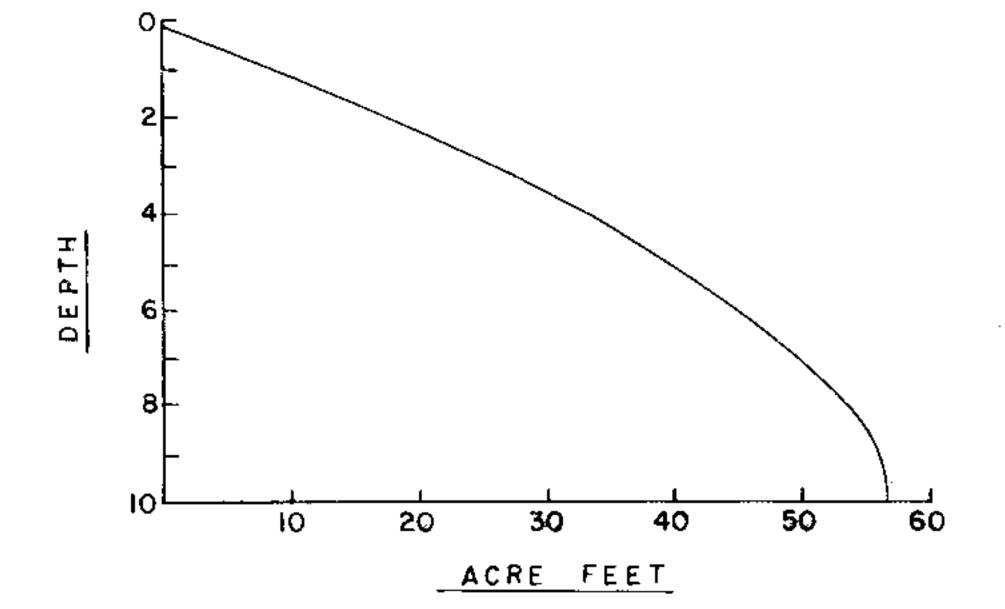
W

20

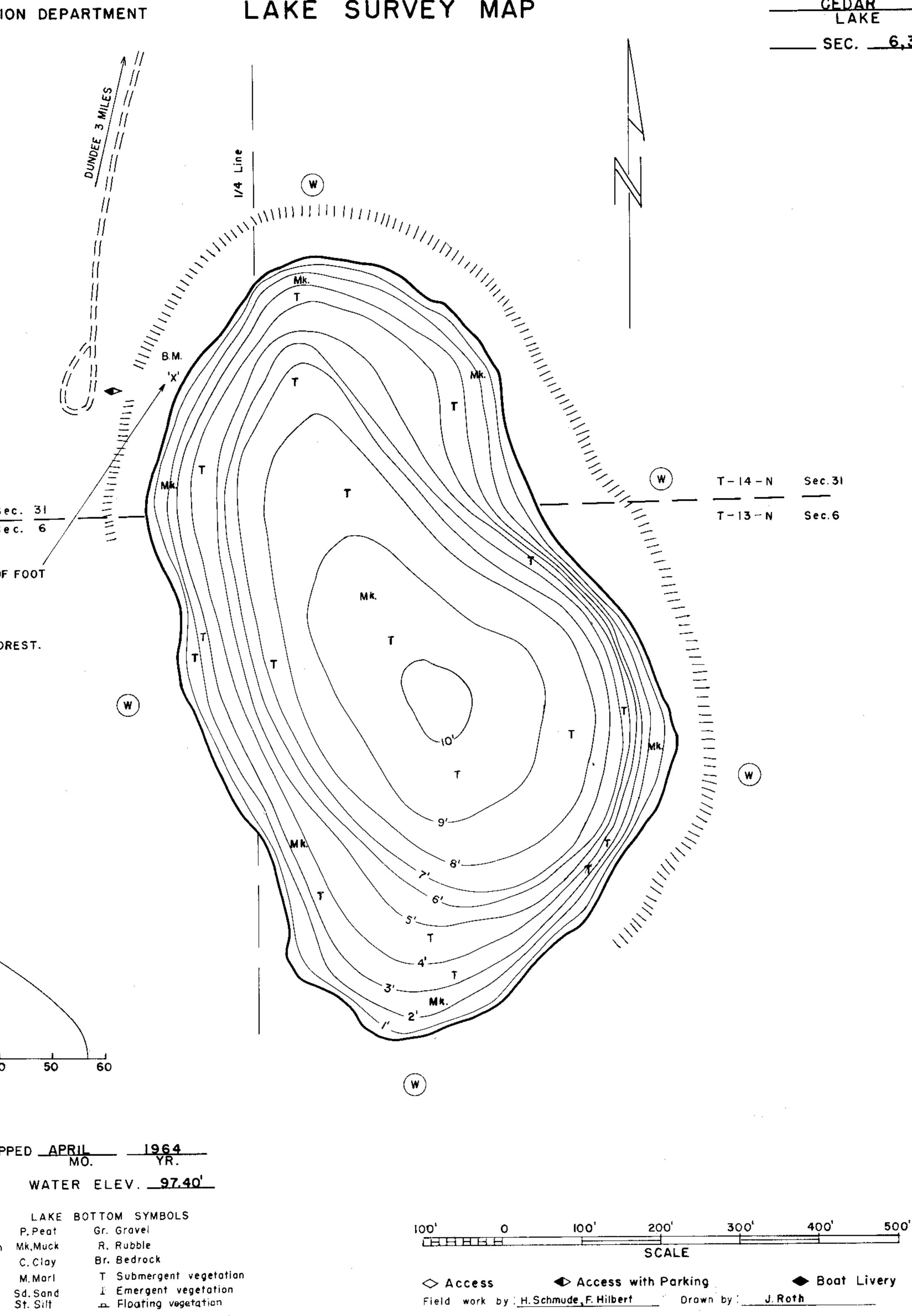
Sec. 31

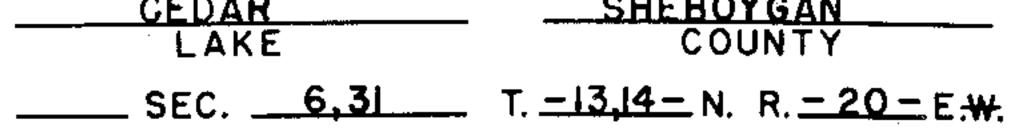
Sec. 6

B.M. 'X' TOP OF ORANGE IRON PIPE NORTH OF FOOT TRAIL ON N.W. SIDE OF LAKE. ASSUMED ELEVATION 100.00 WATER ELEVATION 97.40 ENTIRE LAKE IN KETTLE MORAINE STATE FOREST.



MAPPED <u>APRIL</u> MO. <u>1964</u> YR. EQUIPMENT SONAR TOPOGRAPHIC SYMBOLS WATER ELEV. <u>97.40</u> 🖲 Brush illilli Steep slope W Partially wooded ____ Indefinite shoreline Marsh LAKE BOTTOM SYMBOLS Wooded Gr. Gravel P. Peat C Cleared o—⊢ Spring R, Rubble Mk,Muck P Pastured Br. Bedrock C. Clay 主 Permanent inlet A griculturai T Submergent vegetation M, Marl 🚔 Permonent outlet B.M. Bench Mork 1° Emergent vegetation Sd. Sand St. Silt ∖_t Dam ∎ Dweiling © Resort - Floating vegetation





T – I 4 – N	Sec. 31
T-13-N	Sec. 6

	n t	u.	
	Abundant	Common	Rore
Muskie			
N. Pike			
Wolleye			
L.M. Boss			Ĺ.
S.M.Boss			
Ponfish			X
Trout	[L
	[

AREA	9.72	ACRES
UNDER	3FT	20%
OVER	20 FT	%
VOLUME.	<u>56.95</u>	ACRE_FT.
		P. P. M.
		MILES
		EET

Source: Wisconsin Department of Natural Resources 608-266-2621 Cedar Lake – Sheboygan County, Wisconsin DNR Lake Map Date – Apr 1964 - Historical Lake Map - Not for Navigation A Public Document - Please Identify the Source when using it.