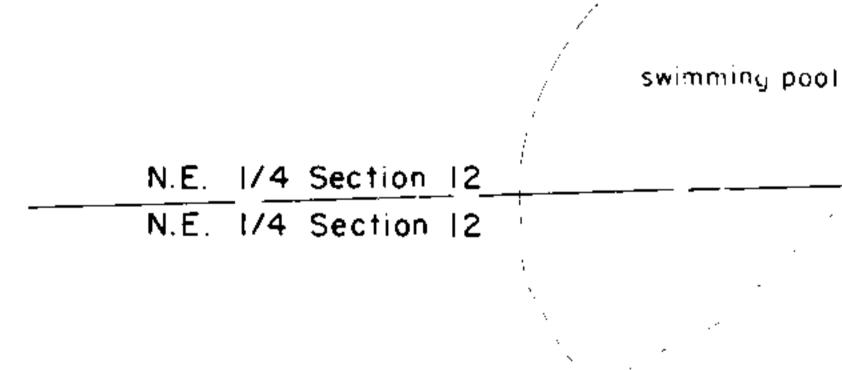
N

STATE OF WISCONSIN DEPARTMENT OF NATURAL RESOURCES

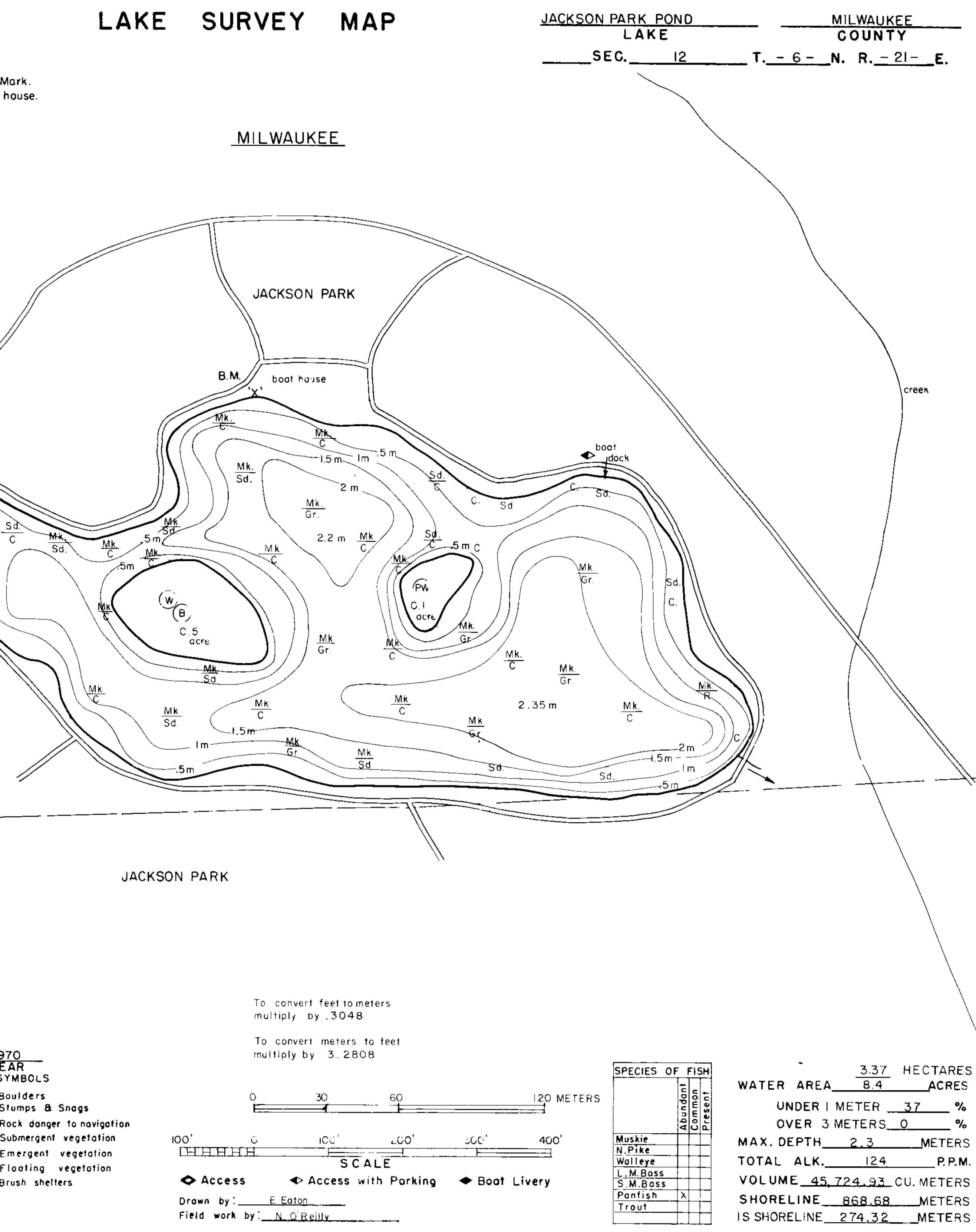
Department of Natural Resources Bench Mark. Western-most concrete structure by boat house. Assumed Elevation 100.00 Water Elevation 98.08¹ (4/30/70)



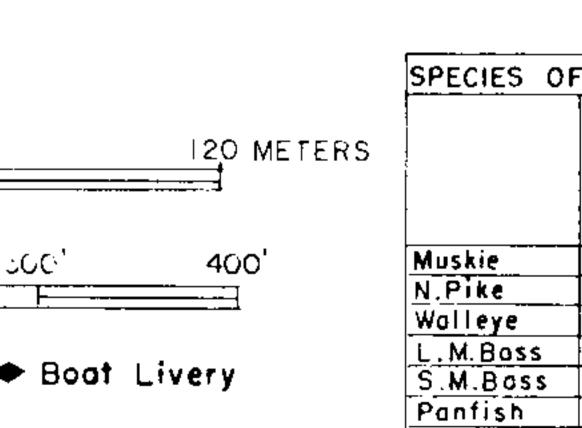
woter tower .

.

EQUIPMENT S	ECCHI DISK	MAPPED			1970
TOPOGRAPHIC	SYMBOLS		MONT LAKE	BOTTOM	YEAI SYM
- (B) Brush - (PW) Partially woode - (W) Wooded	illili Steep slope Indefinite st سَمَعَةُ Marsh	norelîne Mk.	Peat Muck Clay	B •°• :+:	Boul Stur Roci
© Cleared (P) Pastured	Spring		Marl Sand	T	Subi Em e
🍝 Agricultural	Permanent	inlet St.	Silt	л Т	Flo
B.M. Bench Mark Dwelling Resort Comp	Permanent 1 Dom D.N.R. State owne	R,	Gravel Rubble Bedrock	₩	8ru\$



	Drown by: <u> </u>				
h shelters	Access	Access w	ith P <mark>orking</mark>		
ating vegetation	SCALE				
rgent vegetation	<u>HHHHH</u>				
danger to navigation nergent vegetation	ت 'ooi	ICO'	200'		
nps & Snags	Ĕ	i			
ders	0	30	60		
ROLS		······································	-		
	To convert meters to feet multiply by 3.2808				
		tiply by .3048	erers		



•	
	<u>3.37</u> H
WATER ARE	A <u> </u>
UNDER	I METER
OVER	3 METERS <u>0</u>
MAX. DEPTH	2.3
TOTAL ALK.	124
VOLUME 49	5 <u>,724.93</u> CU
SHORELINE	868,68
IS SHORELINE	

Source: Wisconsin Department of Natural Resources 608-266-2621 Jackson Park Pond – Milwaukee County, Wisconsin DNR Lake Map Date – Apr 1970 - Historical Lake Map - Not for Navigation A Public Document - Please Identify the Source when using it.