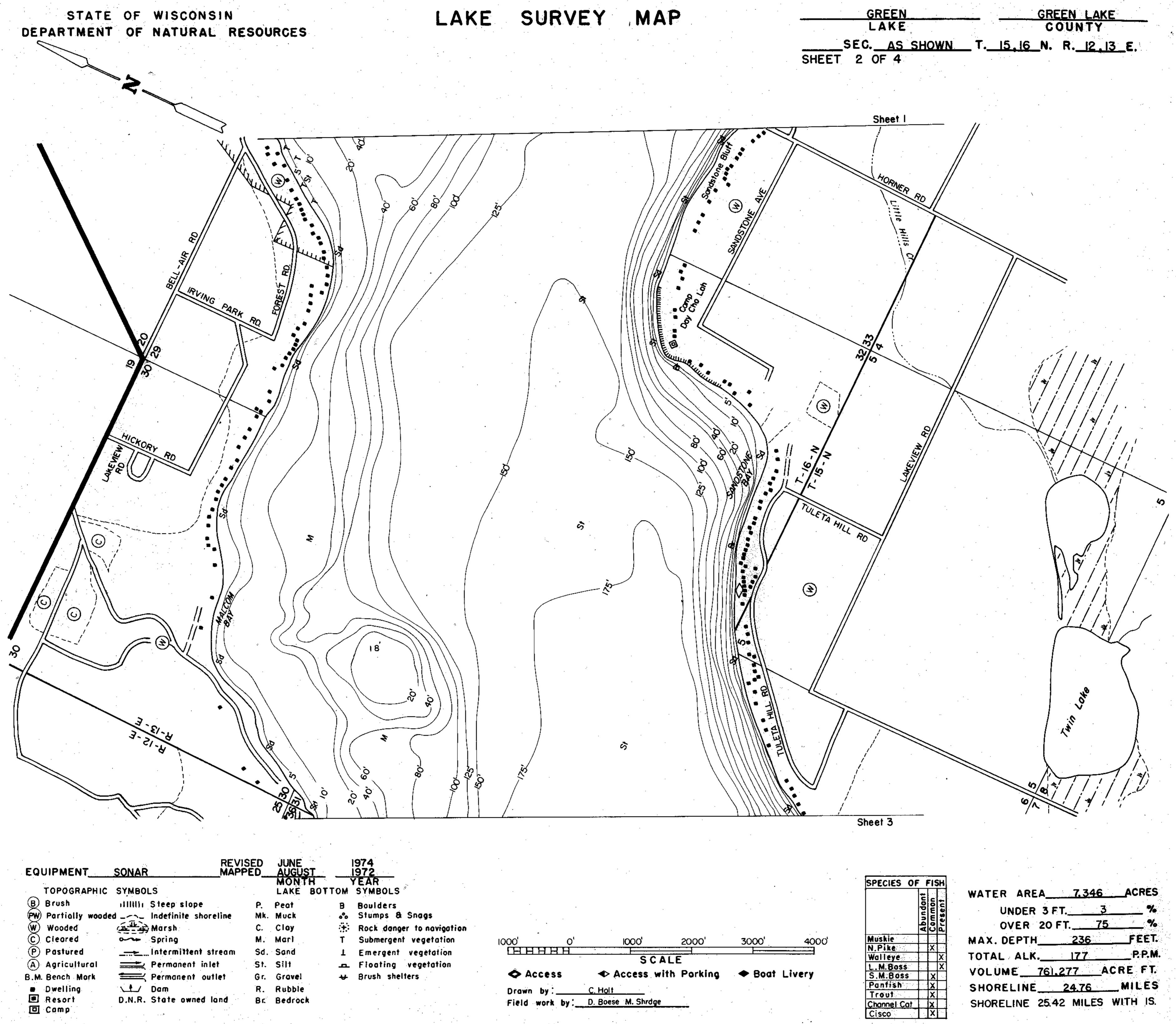
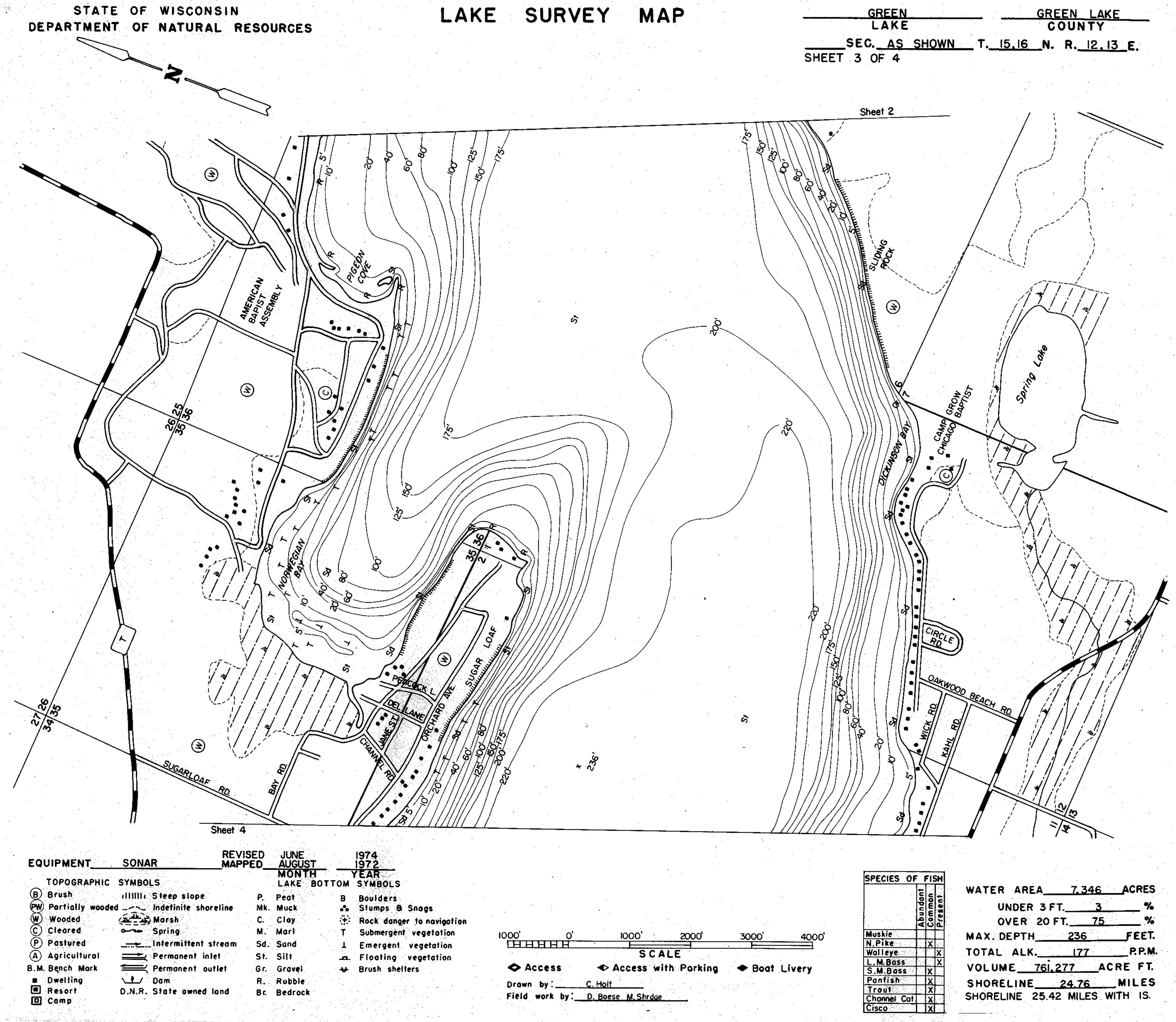


SPECIES OF	-	FIS	SH
	Abundant	Common	Present
Muskie			
N.Pike		X	
Walleye			X
L.M.Boss			X
S.M.Bass		X	·
Pantish		X	·
Trout		X	
Channel Cat		X	
Cisco		X	·

WATER AREA_	7, 346
UNDER 3	FT
OVER 20) FT7
MAX. DEPTH	<u>236</u>
TOTAL ALK.	177
VOLUME 76	1.277
SHORELINE	
SHORELINE 25	

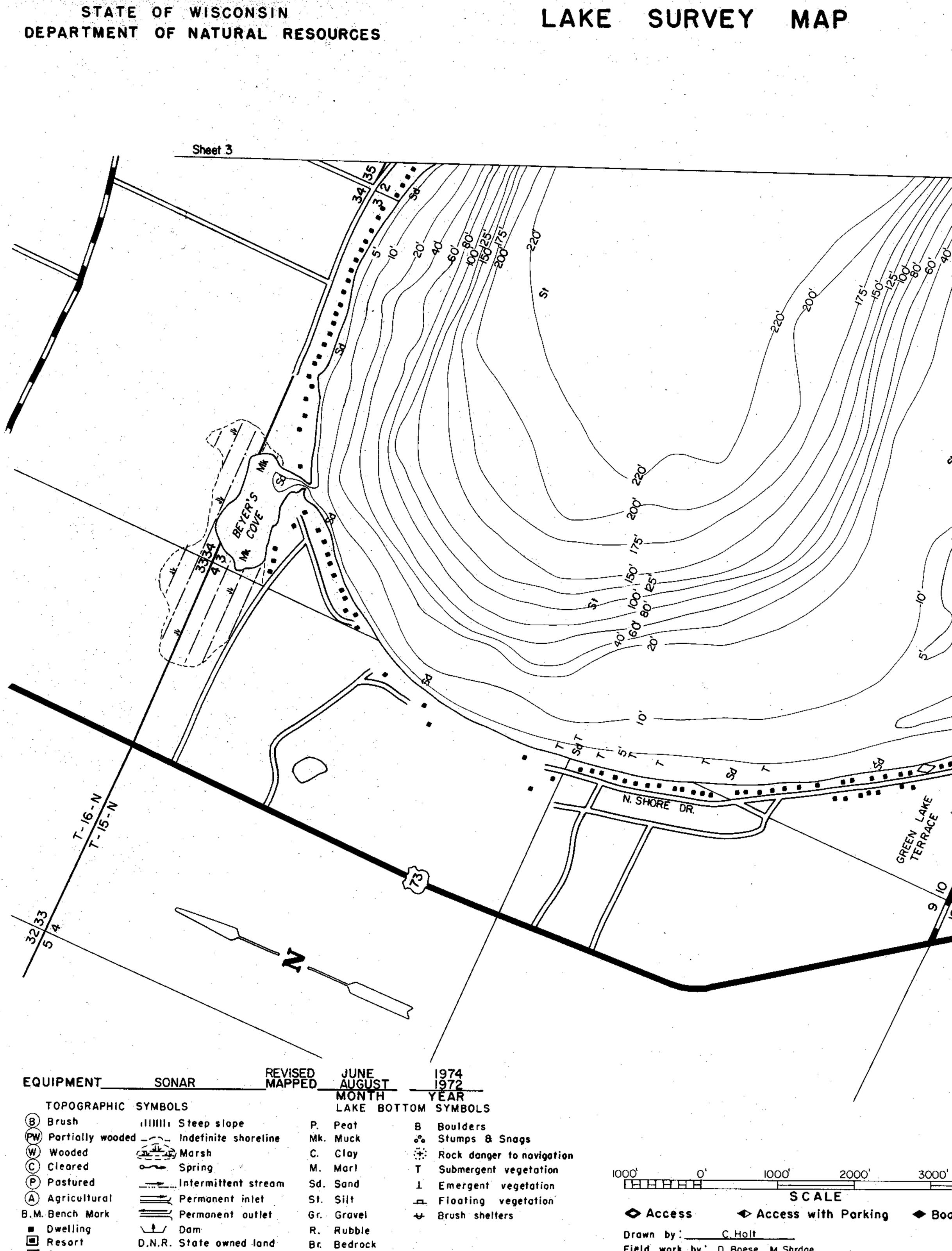


Drawn	_ DY			
Field	work	by :). Boese	M. Sh



SPECIES OF FISH			
	Abundont	Common	Present
Muskie			
N.Pike		X	
Walleye		., .,	X
L.M.Boss	1		X
S.M.Bass		X	· · ·
Ponfish	• .	X	
Trout	 	X	
Channel Cat	·	X	
Cisco		X	•

WATER AR	ÉA	7.34	6
UNDE	R 3FT.	· - ·	3
OVER	20 F1		75
MAX. DEPT	H	236	
TOTAL AL	к	177	
VOLUME_	761.2	77	ACI
SHORELIN	E2	4.76	
SHORELINE			
	·		



Field	work by	D. Boese	M. Shrdge

GREEN GREEN LAKE LAKE COUNTY SEC. AS SHOWN T. 15.16 N. R. 12.13 E. SHEET 4 OF 4 ACK8 18 -11/4 ŝ 2/2 Ø, Ja 9,00 8,00 S 83 S ŝ 6 ÷ Q /છ SPECIES OF FISH WATER AREA 7.346 ndant mon UNDER 3 FT._ OVER 20 FT. 75 Muskie N.Pike MAX. DEPTH 236 3000' 4000' TOTAL ALK. 177 Walleye L.M.Boss S.M.Boss VOLUME 761,277 ACRE FT. Boat Livery Panfish SHORELINE 24.76 MILES Trout SHORELINE 25.42 MILES WITH IS. Channel Cat X

Cisco



Source: Wisconsin Department of Natural Resources 608-266-2621 Green Lake (Big Green Lake) – Green Lake County, Wisconsin DNR Lake Map Date – Jun 1974 - Historical Lake Map - Not for Navigation A Public Document - Please Identify the Source when using it.