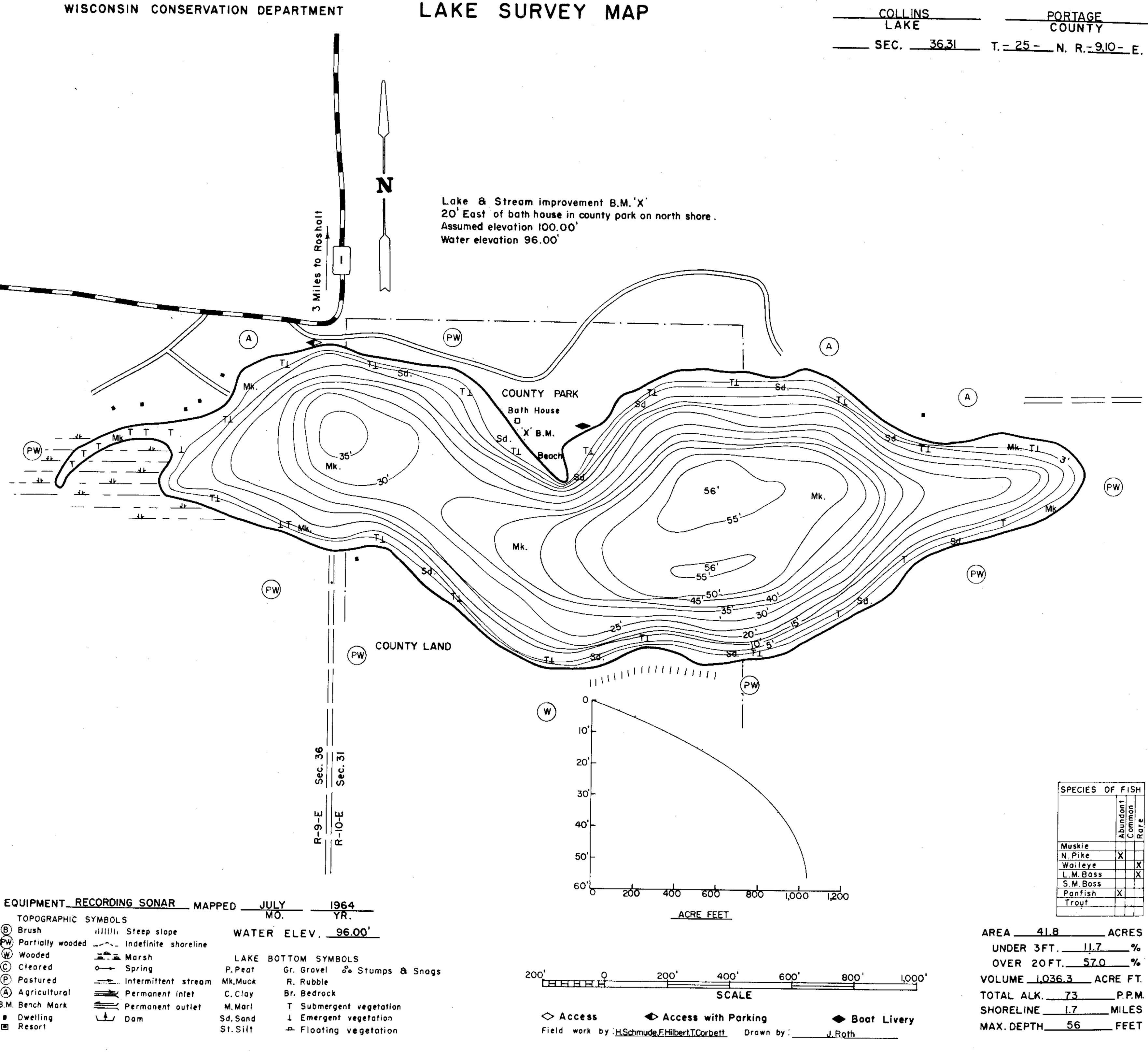
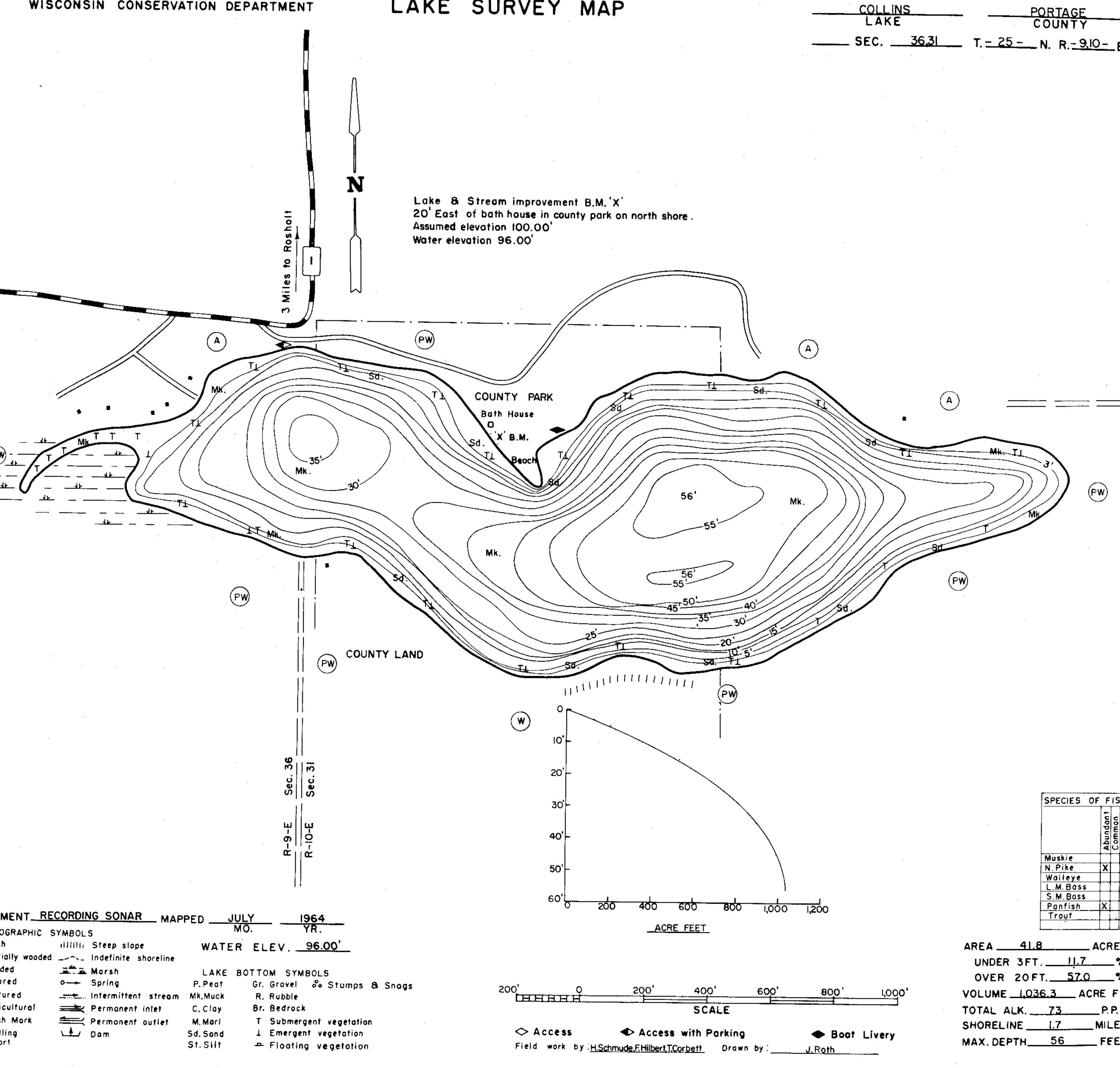
WISCONSIN CONSERVATION DEPARTMENT






R-9-E	R-10-E

ε	UIPMENT RE	CORDIN	NG SONAR MAP	PEDJ	ULY	
	TOPOGRAPHIC S				MO.	YR.
ً₿	Brush	#####G	Steep slope	WATE	R EL	.EV. <u>96.0</u>
-₩	Partially wooded	^~L	Indefinite shoreline			
_₩	Wooded		Marsh	LAKE	вотто	M SYMBOLS
©	Cleared	0	Spring	P. Peat		Gravel 🖧
P	Pastured		Intermittent stream	Mk,Muck	R.	Rubble
٨	Agriculturet		Permanent intet	C. Clay	Br.	Bedrock
8.M.	Bench Mark		Permonent outlet	M, Marl	т	Submergent
•	Dwetling		Dom	Sd. Sand	Ŧ	Emergent ve
	Resort			St. Silt	횬	Floating ve

•



Source: Wisconsin Department of Natural Resources 608-266-2621 Collins Lake – Portage County, Wisconsin DNR Lake Map Date – Jul 1964 - Historical Lake Map - Not for Navigation A Public Document - Please Identify the Source when using it.