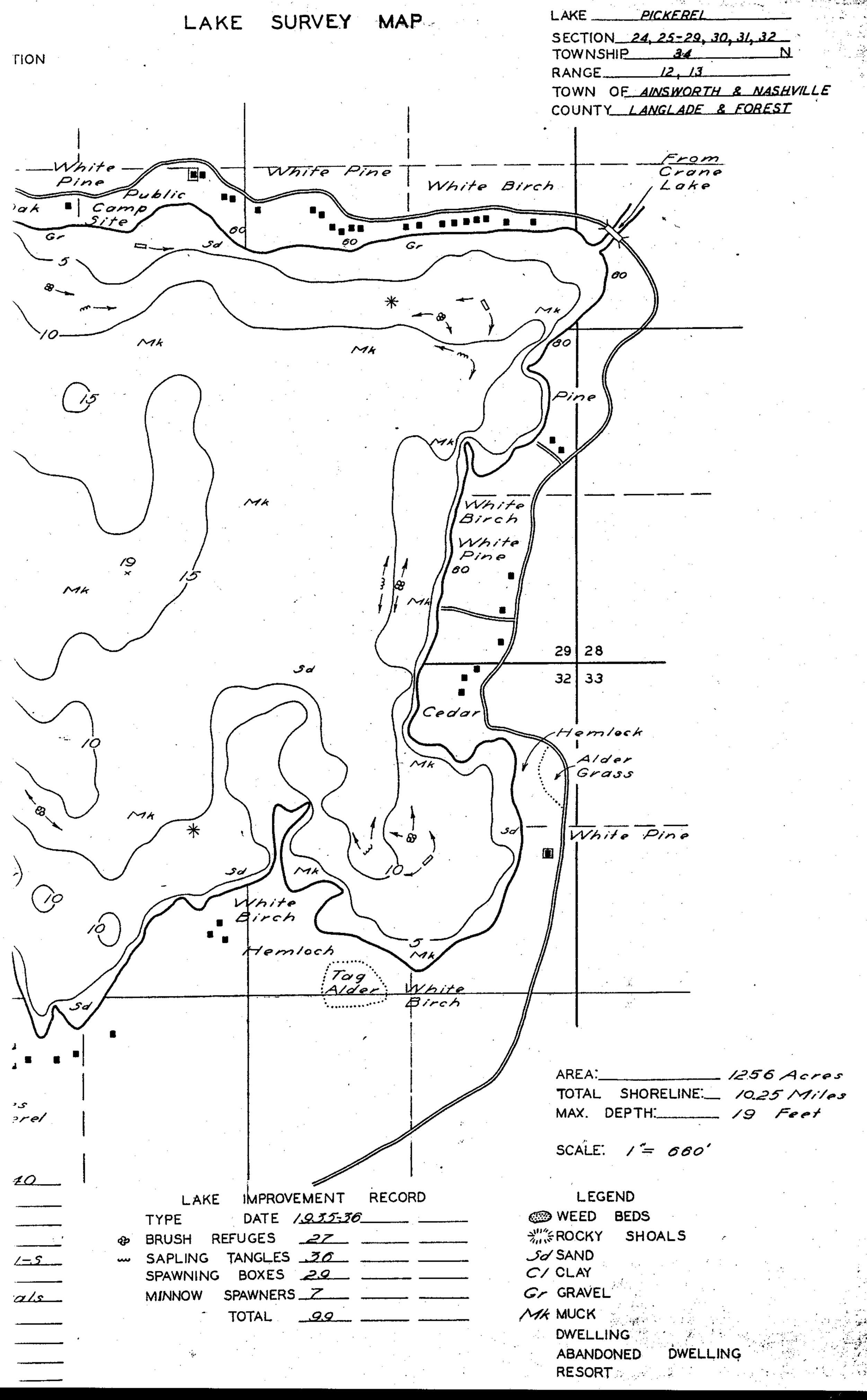
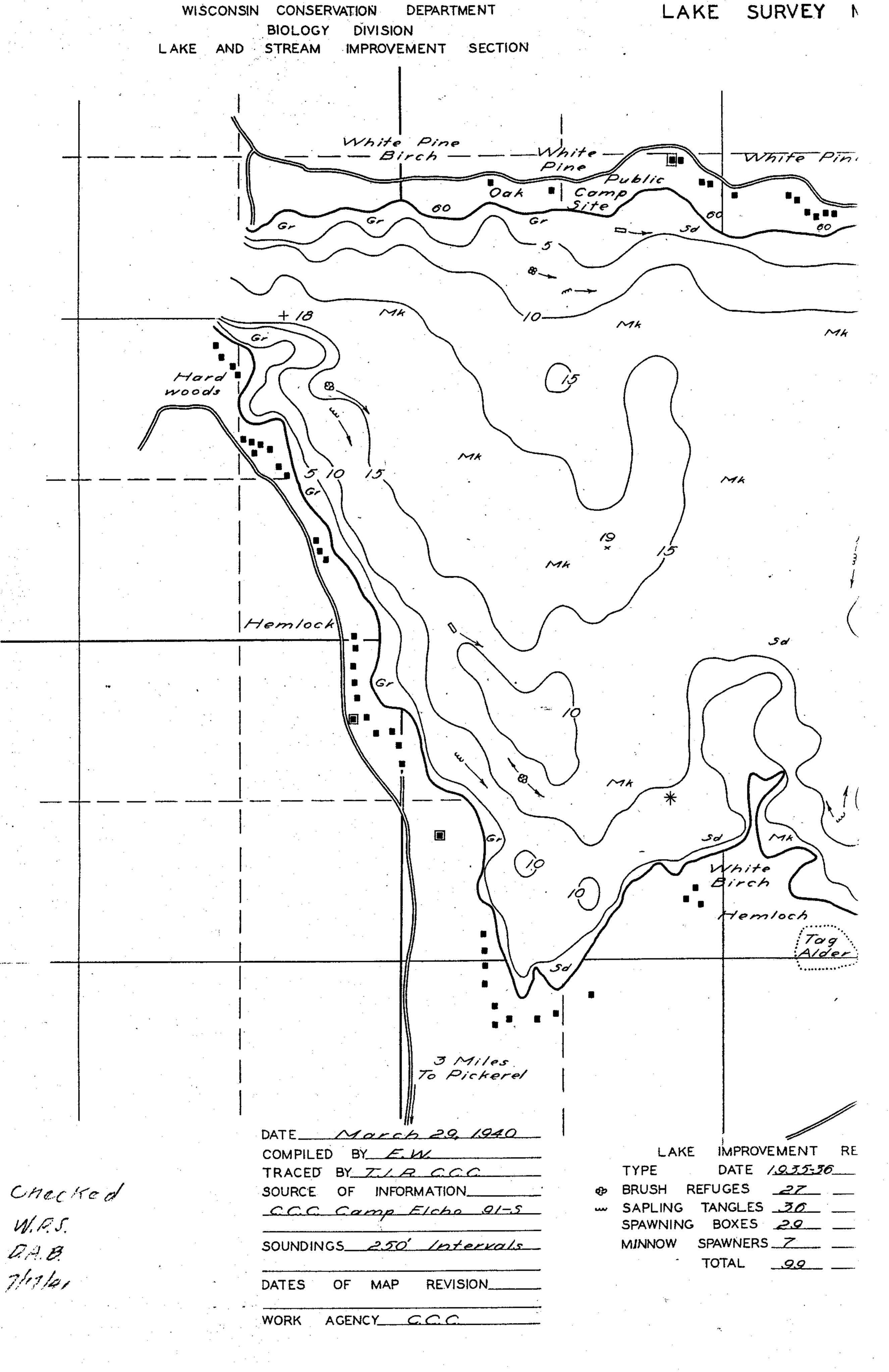
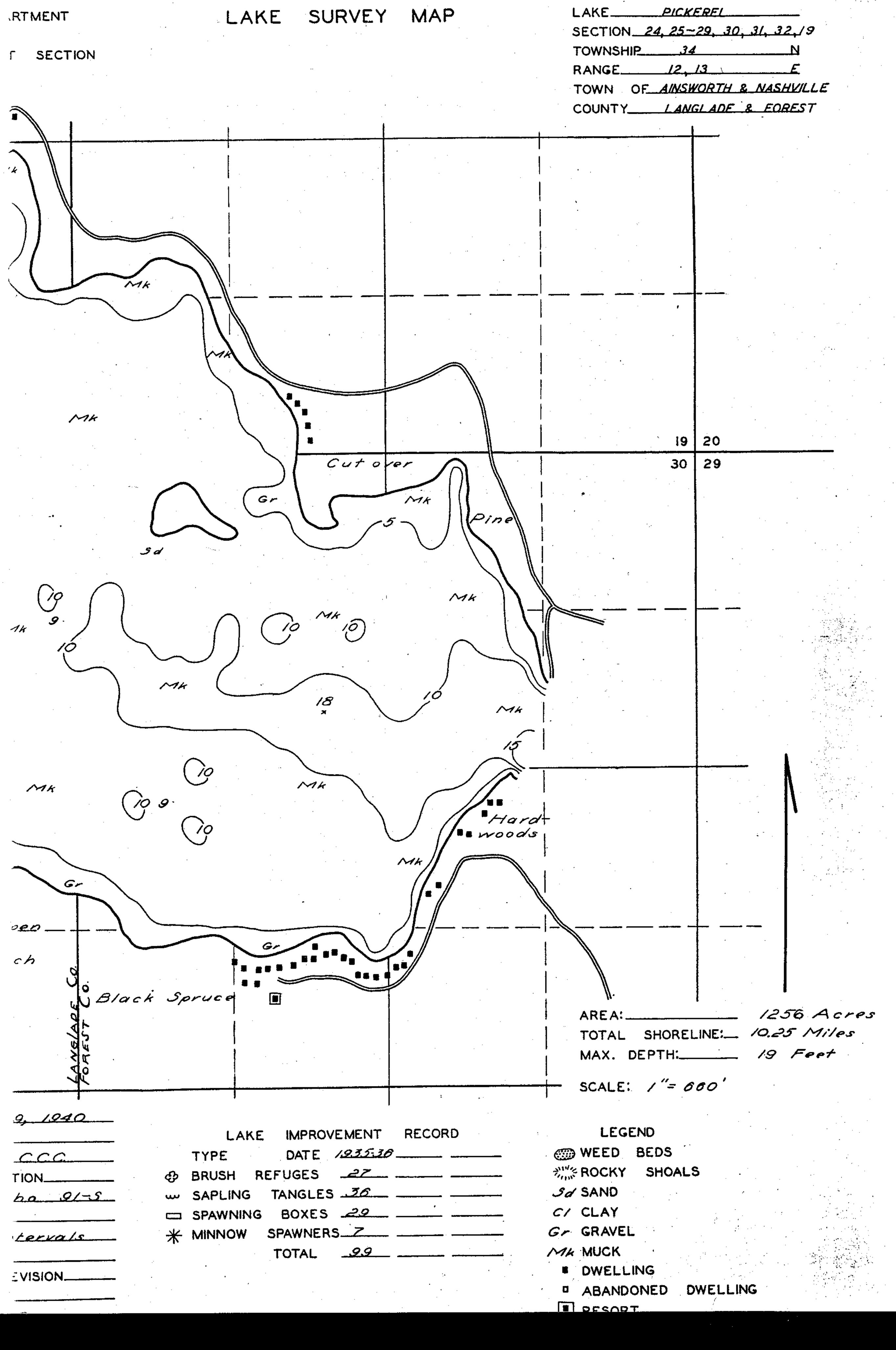


LAKE___ PICKEREL WISCONSIN CONSERVATION DEPARTMENT LAKE SURVEY MAP SECTION 24, 25~29, 30, 31, 32,19 BIOLOGY DIVISION TOWNSHIP_ LAKE AND STREAM IMPROVEMENT SECTION 12, 13 RANGE_ TOWN OF AINSWORTH & NASHVILLE COUNTY LANGLADE & FOREST Tag Alder Cedar MK Rolling Stone MK Pickerel Creek 19 | 20 24 Outlet 30 | 29 Cut over 25 Gr Alder MK White Birch MK MK MK MK Hard · woods Willow Tag Alde Alder White Pine Aspen. White Birch Black Spruce ____ 1256 Acres TOTAL SHORELINE:_ 10.25 Miles MAX. DEPTH:_____ 19 Feet SCALE: /"= 660' DATE March 29, 1940 LEGEND LAKE IMPROVEMENT RECORD COMPILED BY E.W. WEED BEDS Checked TRACED BY TJ. R. C.C.C. TYPE DATE 1935-36 ROCKY SHOALS SOURCE OF INFORMATION_____ BRUSH REFUGES 27 C.C.C. Camp Elcho 91-5 w SAPLING TANGLES 36 Sd SAND □ SPAWNING BOXES 29 C/ CLAY * MINNOW SPAWNERS_Z______ SOUNDINGS 250 Intervals Gr GRAVEL MK MUCK TOTAL _99____ DWELLING DATES OF MAP REVISION_ - ABANDONED DWELLING ■ RESORT WORK AGENCY C.C.C.







LAKE SURVEY BIOLOGY DIVISION AND STREAM IMPROVEMENT LAKE SECTION Tag Alder Cedar MA MK Rolling Stone Pickerel Creek 24 Cut over 25 5 d Alder White Birch MK 174 18 × 15 MK MK 70 g. Willow Tag Alder Swamp White Pine Aspen White Birch Black Spruce March 29, 1940 LAKE **IMPROVEMENT** RI BY_EW COMPILED DATE 193536 Checked TRACED BY ZZ & CCC TYPE REFUGES BRUSH SOURCE OF INFORMATION_ W.P.S. TANGLES _36 w SAPLING CCC Camp Elcho 91-5 DA.B. BOXES 22 ☐ SPAWNING SOUNDINGS 250 / Intervals * MINNOW SPAWNERS_Z_____ TOTAL _22____ DATES REVISION_ MAP OF WORK AGENCY CCC

WISCONSIN

CONSERVATION DEPARTMENT

Source: Wisconsin Department of Natural Resources 608-266-2621 Pickerel Lake – Forest and Langlade Counties, Wisconsin DNR Lake Map Date – Mar 1940 - Historical Lake Map - Not for Navigation A Public Document - Please Identify the Source when using it.