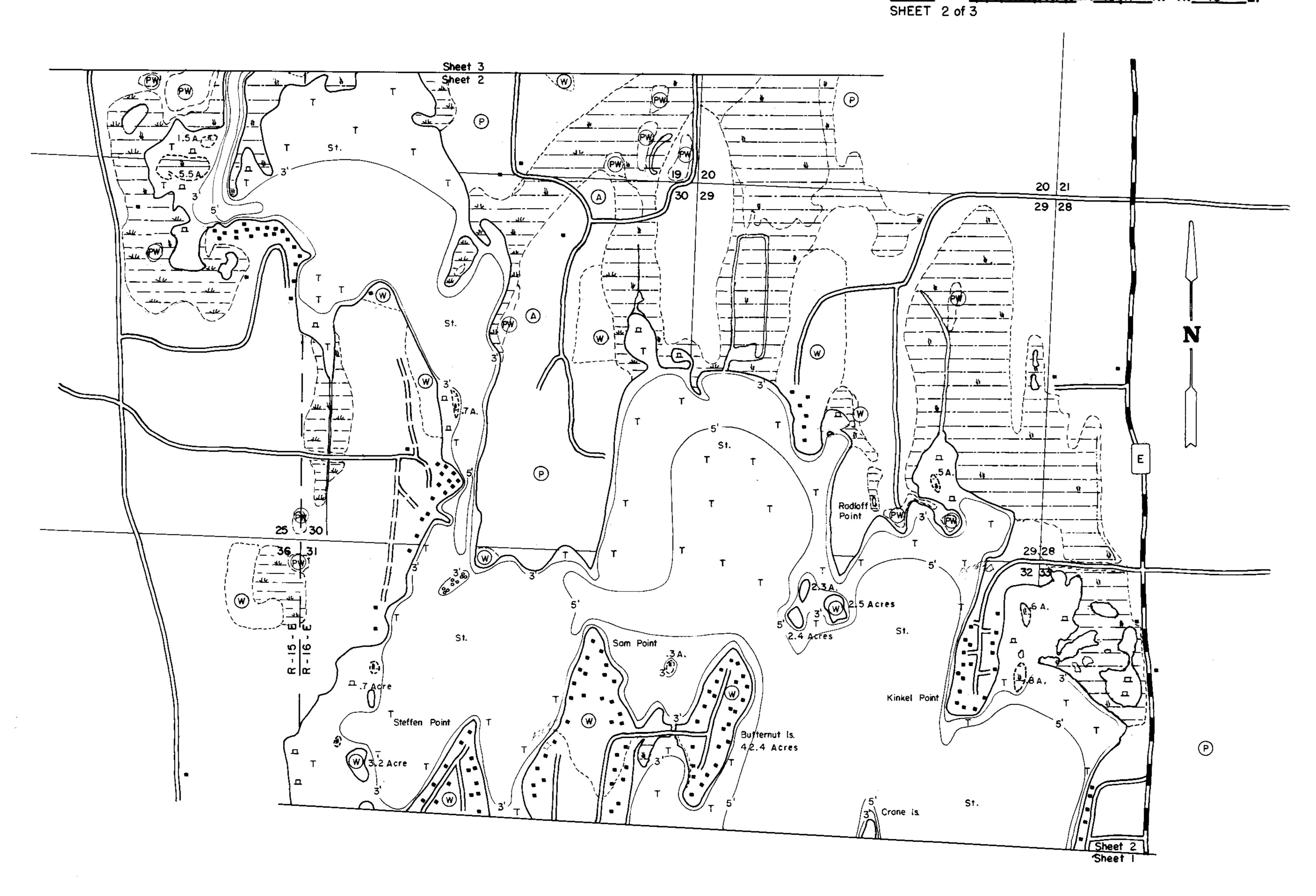
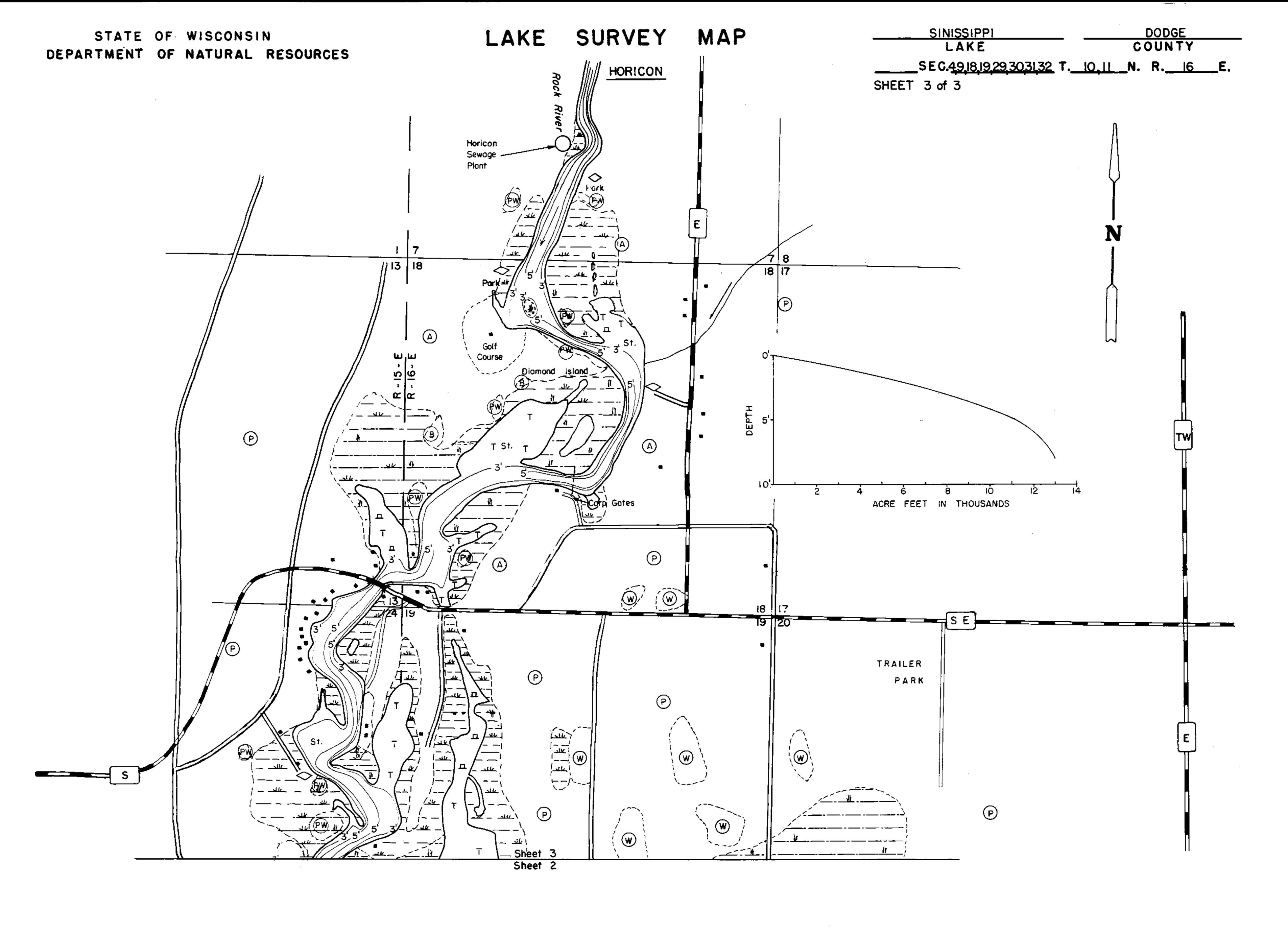
STATE OF WISCONSIN LAKE SURVEY MAP SINISSIPPI DODGE DEPARTMENT OF NATURAL RESOURCES LAKE COUNTY SEC.4.9.18.19.29.30.31.32T. 10.11 N. R. 16 E. SHEET 1 of 3 Sheet 2 Crone Is. 3.Acres T-11-N T-10-N Stone Is. 3.2 Acres \$t. B.M.'X' 457-C Bronze tablet, Railroad Commission of Wisconsin, set in top of upstream end of right 18 17 concrete flume wall of flume gate section Assumed elevation IQ1.08 HUSTISFORD Water level 98.78' Taken 7/6/71 MAPPED JULY MONTH EQUIPMENT RANGE POLE SPECIES OF FISH TOPOGRAPHIC SYMBOLS LAKE BOTTOM SYMBOLS WATER AREA 2854.8 ACRES B Brush illilli Steep slope P. Peat B Boulders (PW) Partially wooded \_\_\_\_ Indefinite shoreline UNDER 3 FT. 20 % Mk. Muck - Stumps & Snags (agailtair) Marsh W Wooded C. Clay Rock danger to navigation OVER 20 FT.\_\_\_\_ 0\_\_\_ % C Cleored Spring M. Marl Muskie N.Pike T Submergent vegetation 10000' 0' 1000 MAX. DEPTH\_ 2000' \_FEET. (P) Pastured \_\_\_\_Intermittent stream Sd. Sand 1 Emergent vegetation Walleye L.M.Bass S.M.Bass TOTAL ALK. 232 SCALE A Agriculturat Permonent inlet St. Silt - Floating vegetation VOLUME\_\_\_\_\_\_\_\_\_ACRE FT. Access with Parking Boat Livery Access B.M. Bench Mark Permanent outlet Gr. Gravei → Brush shelters Bullhead Dwelling **∟L** Dam R. Rubble SHORELINE 41.95 MILES Drawn by: C. Holt Trout Carp Resort D.N.R. State owned land Br. Bedrock Field work by: T. Smith D. Genaler T. Janusch WITHOUT ISL 35.53 MILES □ Cemp

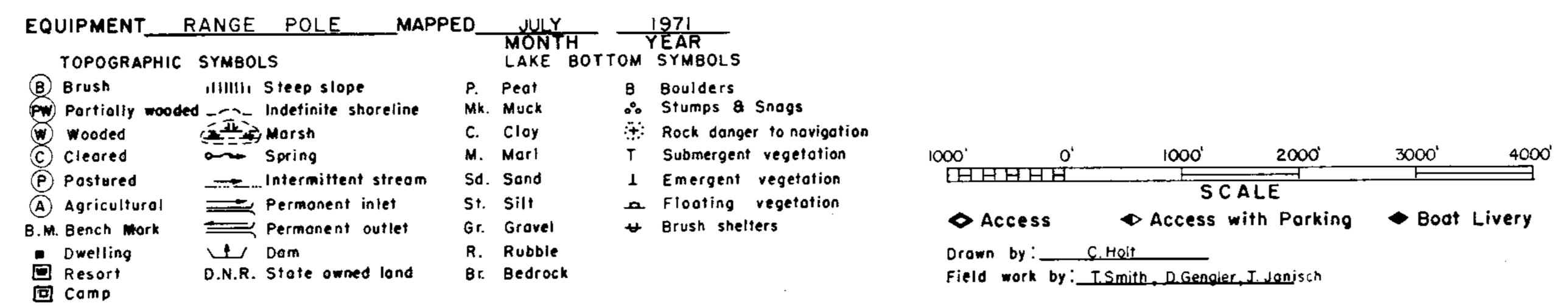


		PED_	յնԸ՝			<u>971</u>						
			MON'			EAR SYMBOLS						
		P.	Peat	į	В	Boulders						
re	reline	Mk.	. Muck	•	<b></b>	Stumps & Snags						
		C.	Clay		<b>+</b> :	Rock danger to navigation						
		M.	Mari	•	T	Submergent vegetation	1000'	0,	1000'	2000'	3000'	4000'
str	stream	Sd.	Sand		1	Emergent vegetation	HHH	HH			— <u> </u>	
le	let	St.	Silt	_	Δ.	Floating vegetation			SC	ALE		
utl	utlet	Gr.	Gravel	4	<del>↓</del>	Brush shelters	Acce	<b>S S</b>	◆ Access w	rith Parking	◆ Boat	Livery
		R.	Rubble	•			Drawn by	. с н	lait			
la	land	Br	Bedroc	:k			•			<u>T. Jan</u> isch		
la	land	Br	Bedroc	:k				-	•	Drawn by: <u>C.Holt</u> Field work by: <u>T.Smith , D.Gengler</u>	Field work by: T. Smith , D. Gengler, T. Janisch	

SPECIES OF	7	FIS	Н	
	Abundant	Common	Present	
Muskie				
N.Pike			X	
Wolleye				
L.M.Boss S.M.Boss				
Bullhead	X			
Trout				
Carp	X			

WATER ARE	Α	2854.8	A(	CRES
UNDER	3 FT	2	0.	%
OVER	20 FT.		0	_ %
MAX. DEPTH		8		EET.
TOTAL ALK.	·	232	ا	P. P. M.
VOLUME	13,002	<u>.8</u> /	ACRE	FT.
SHORELINE	4	1.95	MI	LES
WITHOUT IS	SL. <u>3</u>	<u>5.53</u>	MII	LES





SPECIES OF	F_!	-15	H
	Abundant	Common	Present
Muskie			
N.Pike			X
Walleye			
L.M.Bass			
L.M.Bass S.M.Bass			
Builhead	X		
Trout			Ĺ. "
Carp	X		

_ACRES	4.8	285	AREA	WATER
%	20.	FT	IDER 3	UI
%	0	) FT	/ER 20	0\
FEET.		.8	EPTH_	MAX. D
P. P. M.	2	23	ALK	TOTAL
RE FT.	AC	002.8	Ei3,	VOLUM
MILES	5	41.9	LINE	SHORE
MILES	53	<u>35</u> .	JT ISL	WITHOU

Source: Wisconsin Department of Natural Resources 608-266-2621 Sinissippi Lake - Dodge County, Wisconsin DNR Lake Map Date – Jul 1971 - Historical Lake Map - Not for Navigation A Public Document - Please Identify the Source when using it.