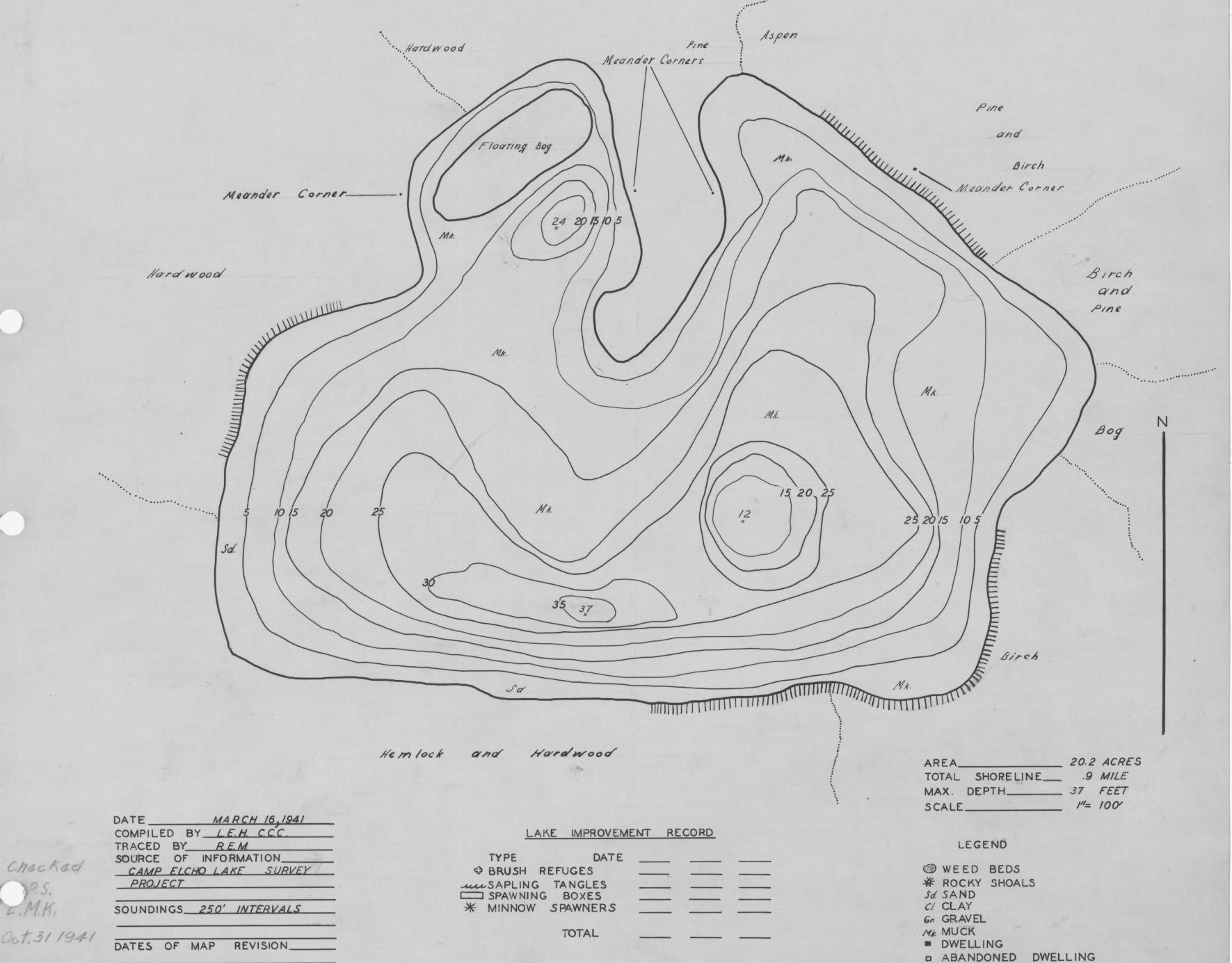
LAKE SURVEY MAP

WISCONSIN CONSERVATION DEPARTMENT BIOLOGY DIVISION LAKE AND STREAM IMPROVEMENT SECTION



	DATE MARCH 16, 1941	
	COMPILED BY L.E.H. C.C.C.	LAKE IMPROVEMENT RECORD
	TRACED BY <u>R.E.M.</u>	
- 1	SOURCE OF INFORMATION	TYPE DATE
201	CAMP ELCHO LAKE SURVEY	STATUSH REFUGES
	PROJECT	uuSAPLING TANGLES
		SPAWNING BOXES
	SOUNDINGS 250' INTERVALS	* MINNOW SPAWNERS
1941		TOTAL
~	DATES OF MAP REVISION	
	WORK AGENCY C.C.C.	

Oct.

GAME	
26-23	
33	N
11	<u> </u>
UPHAM	
LANGLADE	
	26— 23 33 11 UPHAM

RESORT

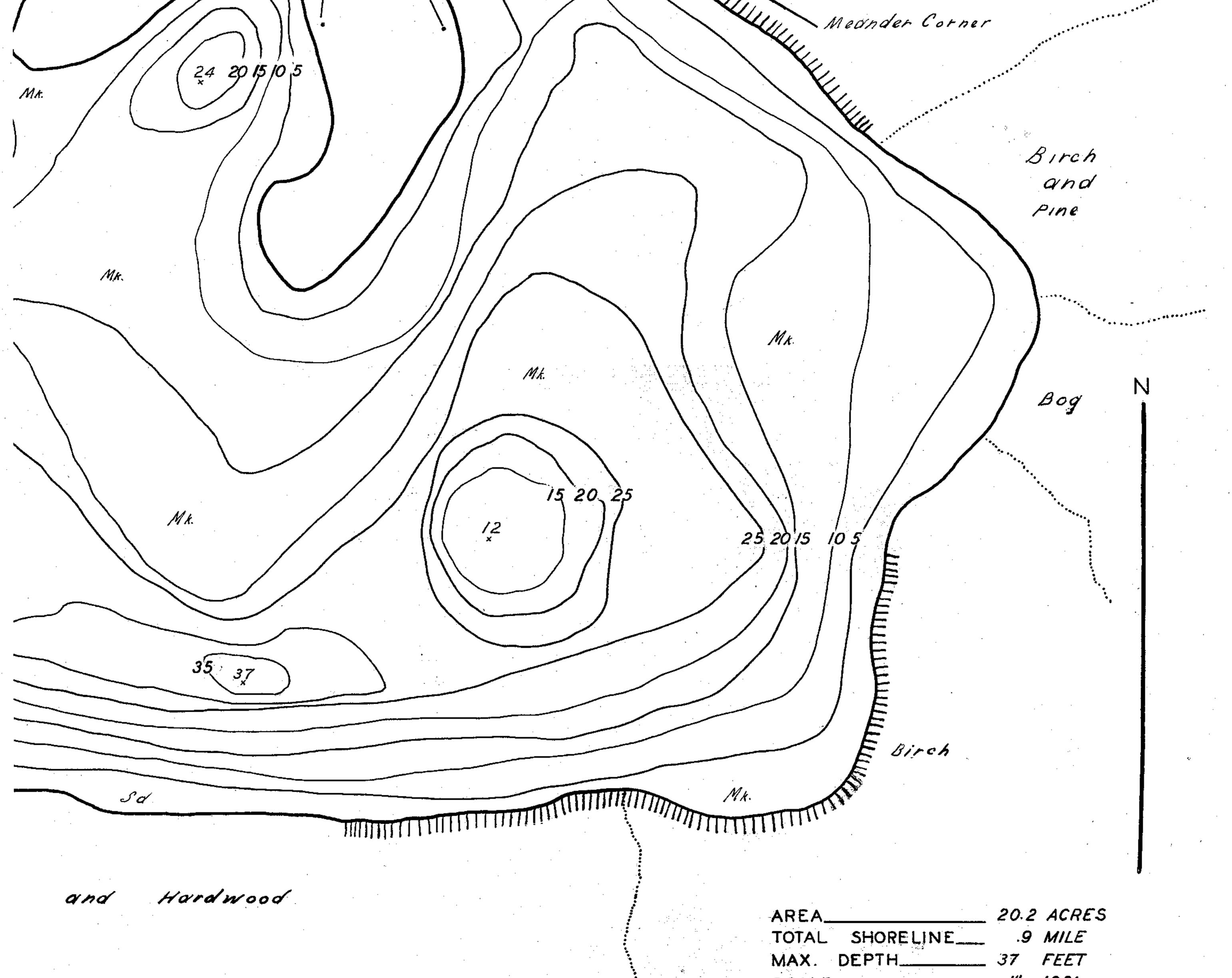
LAKE SURVEY MAP Aspen Pine wood Meander Corners Floating Bog Mk.

LAKE	GAME		
SECTION	26-23		
TOWNSHIP	33	<u>N_</u>	
RANGE		E	
		- 	
COUNTY	LANGLADE	<u>,</u>	

Pine

and

Birch



## LAKE IMPROVEMENT RECORD

TYPE	DATE	·		<u></u>
S BRUSH R	EFUGES	· · · · · · · · · · · · · · · · · · ·		
<b>u</b> SAPLING	TANGLES	· · · · · · · · · · · · · · · · · · ·		<u>.</u>
			· · · · · · · · · · · · · · · · · · ·	
* MINNOW	SPAWNERS		<u>.                                    </u>	

•

TOTAL

•

SCALE\_\_\_\_\_\_ /"= 100" LEGEND WEED BEDS ROCKY SHOALS Sd SAND C/ CLAY GF GRAVEL MUCK DWELLIN ABANDONED DWELLING RESORT WISCONSIN CONSERVATION DEPARTMENT

BIOLOGY DIVISION

LAKE AND STREAM IMPROVEMENT SECTION

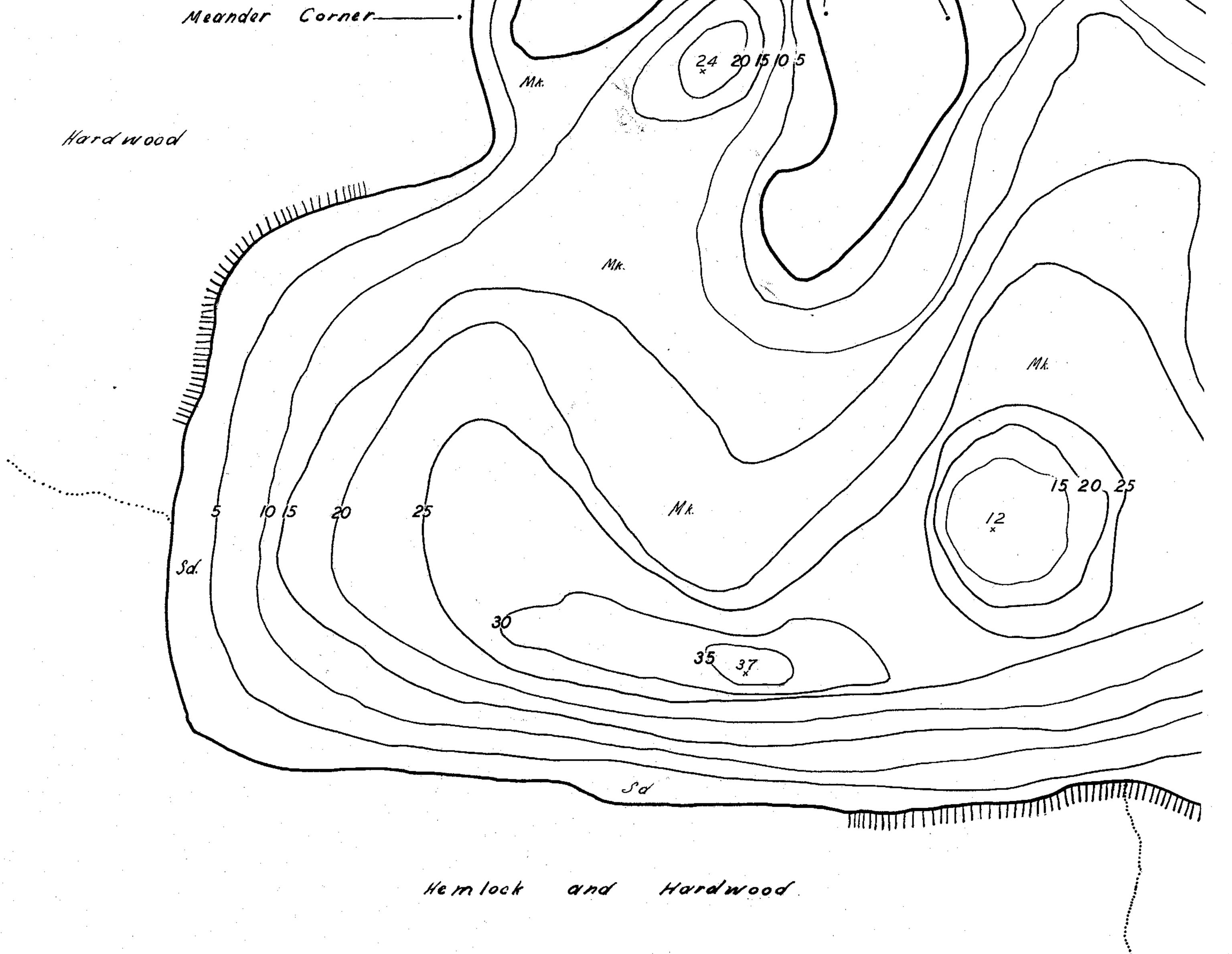
LAKE SURVEY MAP

Meander Corners

Pine

Aspen

Mk.



Floating Bog

Hardwood

RECORD

DATE <u>MARCH 16,1941</u> COMPILED BY <u>LE.H. C.C.</u> TRACED BY <u>REM</u> SOURCE OF INFORMATION <u>CAMP FLCHO LAKE SURVEY</u> <u>PROJECT</u> SOUNDINGS <u>250' INTERVALS</u> DATES OF MAP REVISION WORK AGENCY <u>CC.C.</u>

## TYPE DATE \_\_\_\_\_ ♥ BRUSH REFUGES \_\_\_\_\_ SAPLING TANGLES \_\_\_\_\_ SPAWNING BOXES \_\_\_\_\_

\* MINNOW SPAWNERS

TOTAL

LAKE IMPROVEMENT

Source: Wisconsin Department of Natural Resources 608-266-2621 Game Lake- Langlade County, Wisconsin DNR Lake Map Date Mar 1941 - Historical Lake Map - Not for Navigation A Public Document - Please Identify the Source when using it.