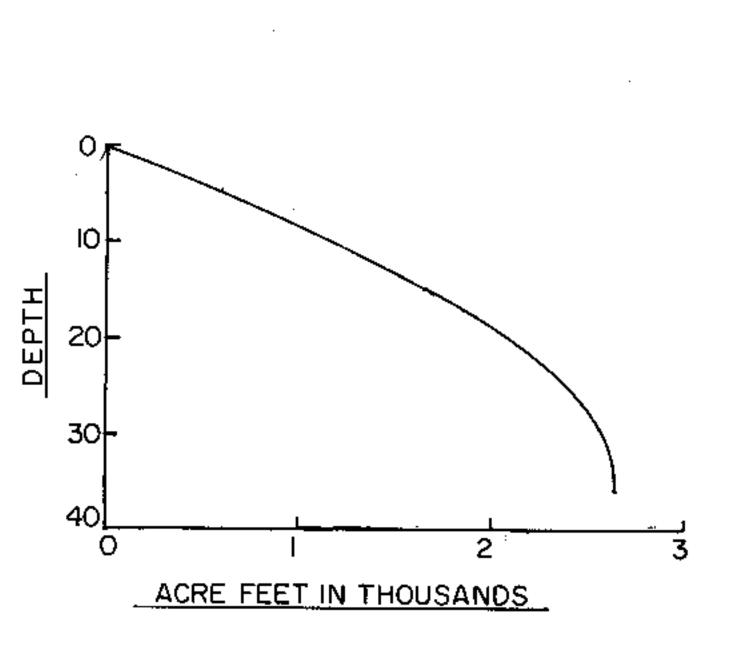
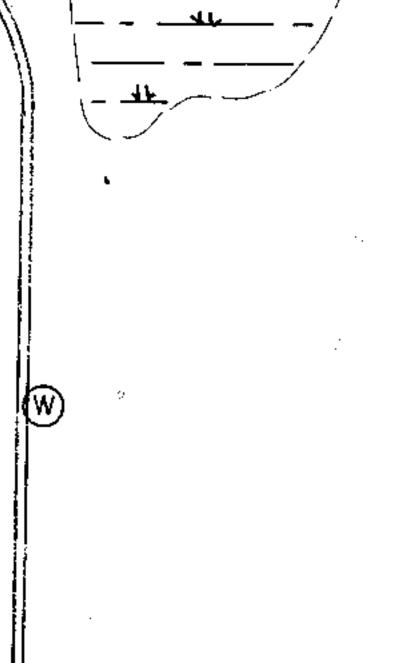


D.N.R. B.M. 'X' 1748-A Is a railroad spike in a Red Pine 25' frome center of access road, 119' from shore & 48' S.of 1748-B on south end of lake

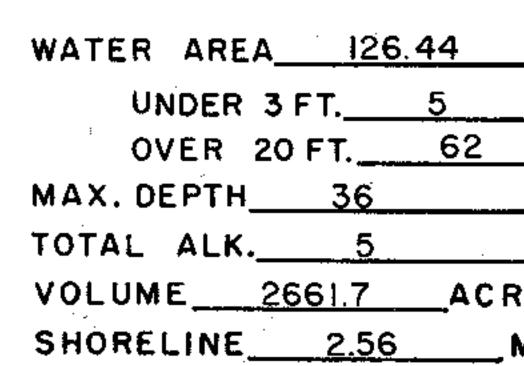
Assumed Elev. 100.00' Water Elev 89.56 taken 8/3/70





Muskie N.Pike Walleye L.M.Bass S.M.Bass X Panfish Trout

SPECIES OF FISH



Boat Livery



Source: Wisconsin Department of Natural Resources 608-266-2621 Hodstradt Lake – Oneida County, Wisconsin DNR Lake Map Date – Jun 1968 - Historical Lake Map - Not for Navigation A Public Document - Please Identify the Source when using it.