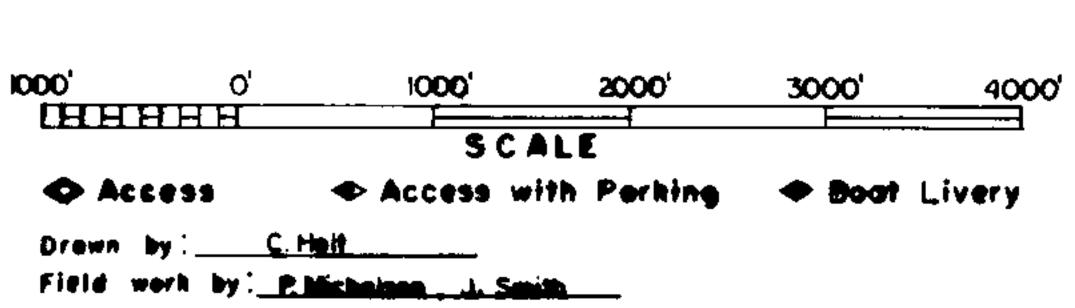
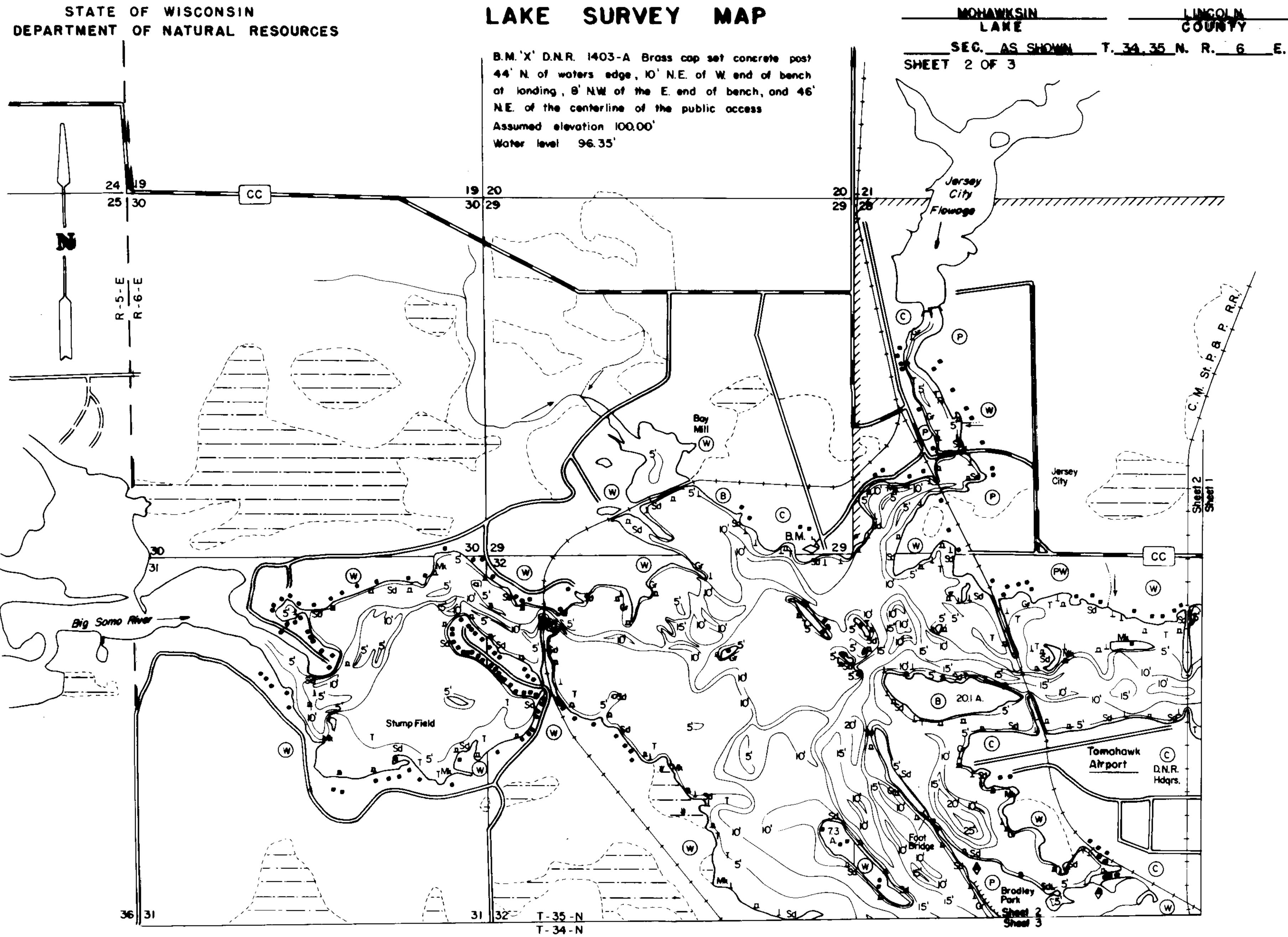


EQUIPMENT R	CORDING SONAR MAPP	PED	JAN Y		
TOPOGRAPHIC	SYMBOLS		LAKE E	T TOTTOM	Y E AI S Y M
🛞 Brush	illHl1i Steep slope	Ρ.	Peat	B	Boul
(PW) Partially woode	d Indefinite shoreline	Mk.	Muck	•••	Stun
💓 Wooded	Morsh	C.	Clay	÷.	Rock
C Cleared	Spring	Μ.	Mart	T	Subr
Postured	Intermittent_stream	Sð.	Sand	T	Eme
A Agriculturol	💳 🖌 Permanent inlet	St.	Silt	<b>–</b>	Floo
B.M. Bench Mork	🗮 Permanent outlet	Gr.	Gravel		Brus
Dwelling	∖_t/ Dom	R.	Rubble		
Resort	D.N.R. State owned land	Br	Bedrock		



SPECIES OF	F	FIS	H
	Abundant	Common	Present
Ruchit			X
N. Pine		X	
Wolleye	$\Box$		X
L. N. Boss			X
S.M.Boss	L		
Panfish		X	
Trout			

WATER	AREA	1909.0	6
UN	IDER 3 F	т	20
ov	ER 20	FT(	72
MAX. DE	EPTH	25	
TOTAL	ALK.	32	
VOLUM	E6_54	40	ACR
	INE_3		—
	NE 35.1		



EQUIPMENT REC	CORDING SONAR MAPI	PED_	JUL Y		1969
TOPOGRAPHIC	SYMBOLS		MONT LAKE	H Bottom	Y E AI S Y M
$\times$ ·	d Indefinite shoreline		Peat Muck	B •••	Boul Stur
(W) Wooded C Cleared P Pastured	کم الک کم Marsh محمد Spring Intermittent stream	Μ.	Clay Mari Saod	T	Roci Subi
A Agricultural B.M. Bench Mark	Permanent outlet		Sand Silt Gravel	۱ م به	Erne Floe Brus
<ul> <li>Dwelling</li> <li>Resort</li> <li>Comp</li> </ul>	L/ Dam D.N.R. State owned land	R. Br	Rubble Bedrock	_	



MBOLS ulders umps & Snags ick danger to navigation ibmergent vegetation nergent vegetation oating vegetation ush shelters


1000 <sup>0</sup> 0'	1000	2000'	30
нннн	SCALE		
Access	Access w	ith Parking	•
Drawn by:	C. Holt		
Field work by [	P. Michelson, J.Smi	<u>th</u>	



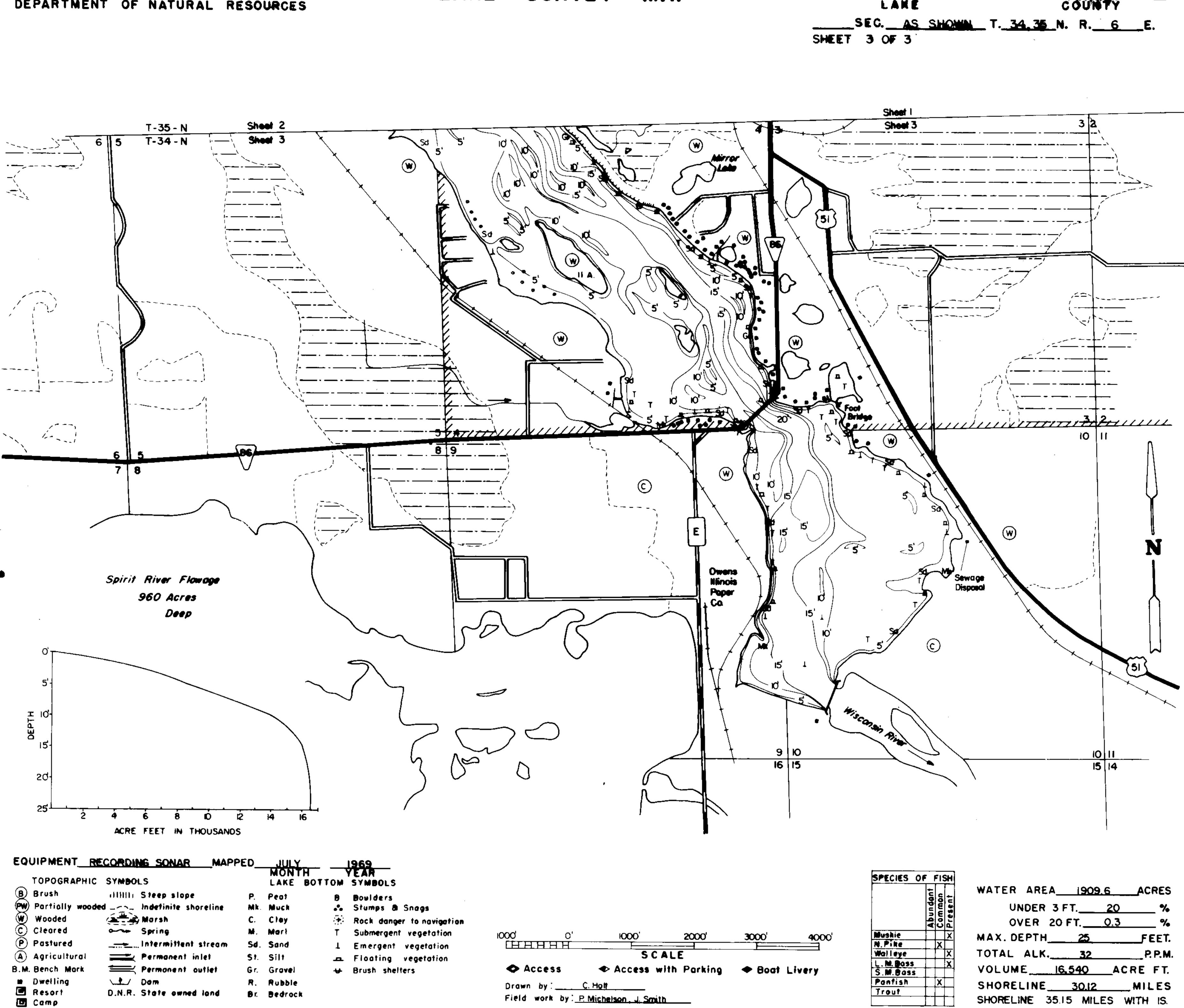
Boat Livery

SPECIES OI	F_I	F15	H
	Abundant	Common	Present
Muskie			X
N.Pike		×	
Walleye			X
L. M. Bass	Ι		X
S.M.Bass	ŀ		
Panfish	Γ	X	
Trout	Ι		


WATER	ARF	Δ	19096	5
UI	NDER	- <b>3 FT.</b> ,	2	<u>.</u>
0	VER	20 FT	. <u> </u>	).3
MAX. D	ЕРТН	I	25	
TOTAL				
VOLUM	ε	16.540	)	ACF
SHORE	LINE	3	0.12	
SHOREL	INE	35.15	MILES	5 W



STATE OF WISCONSIN DEPARTMENT OF NATURAL RESOURCES



LAKE SURVEY MAP



WATER AREA	1909.6
UNDER 3	FT20
OVER 20	) FT. <u>0.3</u>
MAX. DEPTH	25
TOTAL ALK	
VOLUME	<u>6.540 AC</u>
SHORELINE	30.12
SHORELINE 35	15 MILES W

Source: Wisconsin Department of Natural Resources 608-266-2621 Mohawksin Lake - Lincoln County, Wisconsin DNR Lake Map Date – Jul 1969 - Historical Lake Map - Not for Navigation A Public Document - Please Identify the Source when using it.