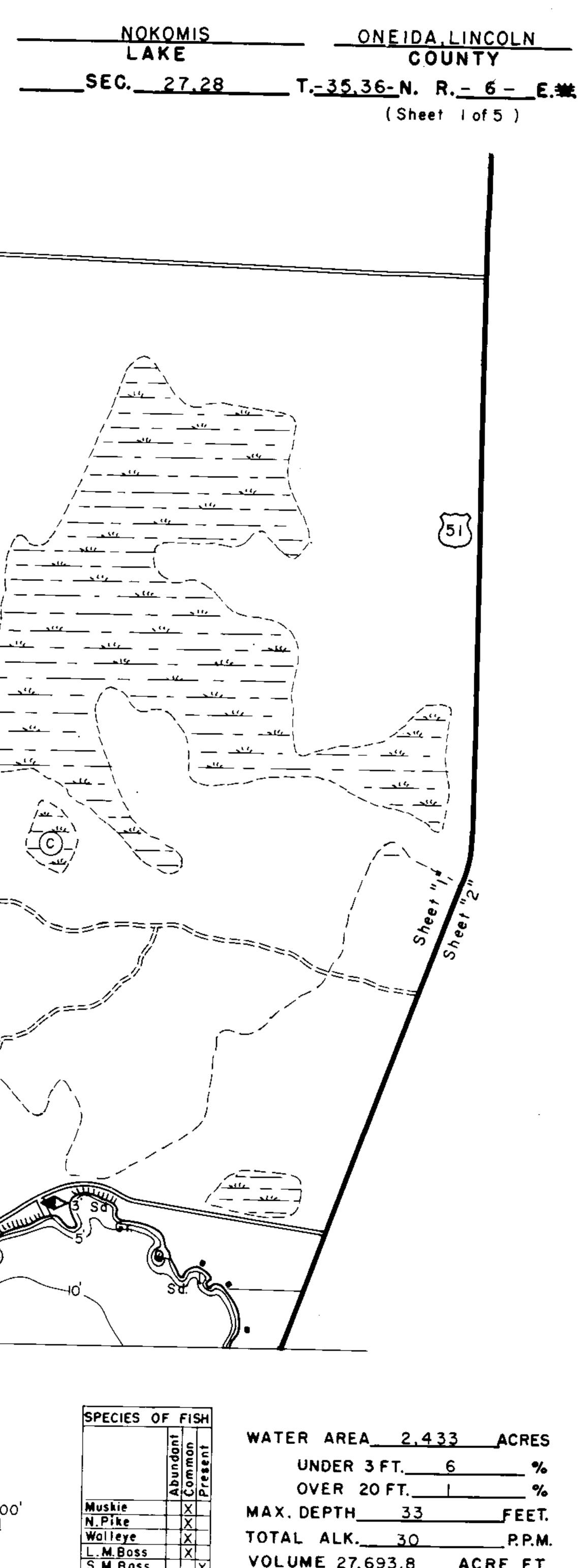
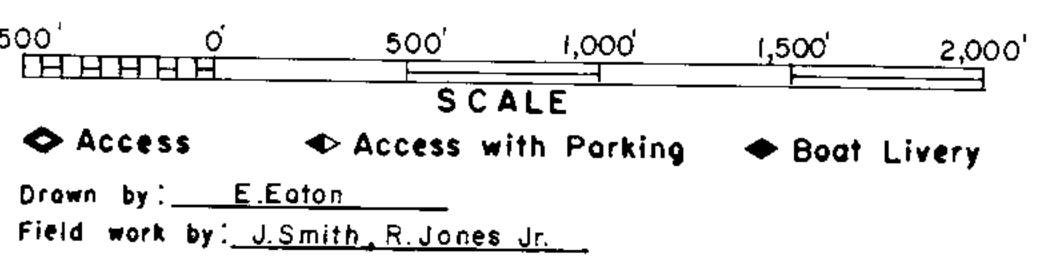


Dwelling 🔳 Resort 🖸 Comp

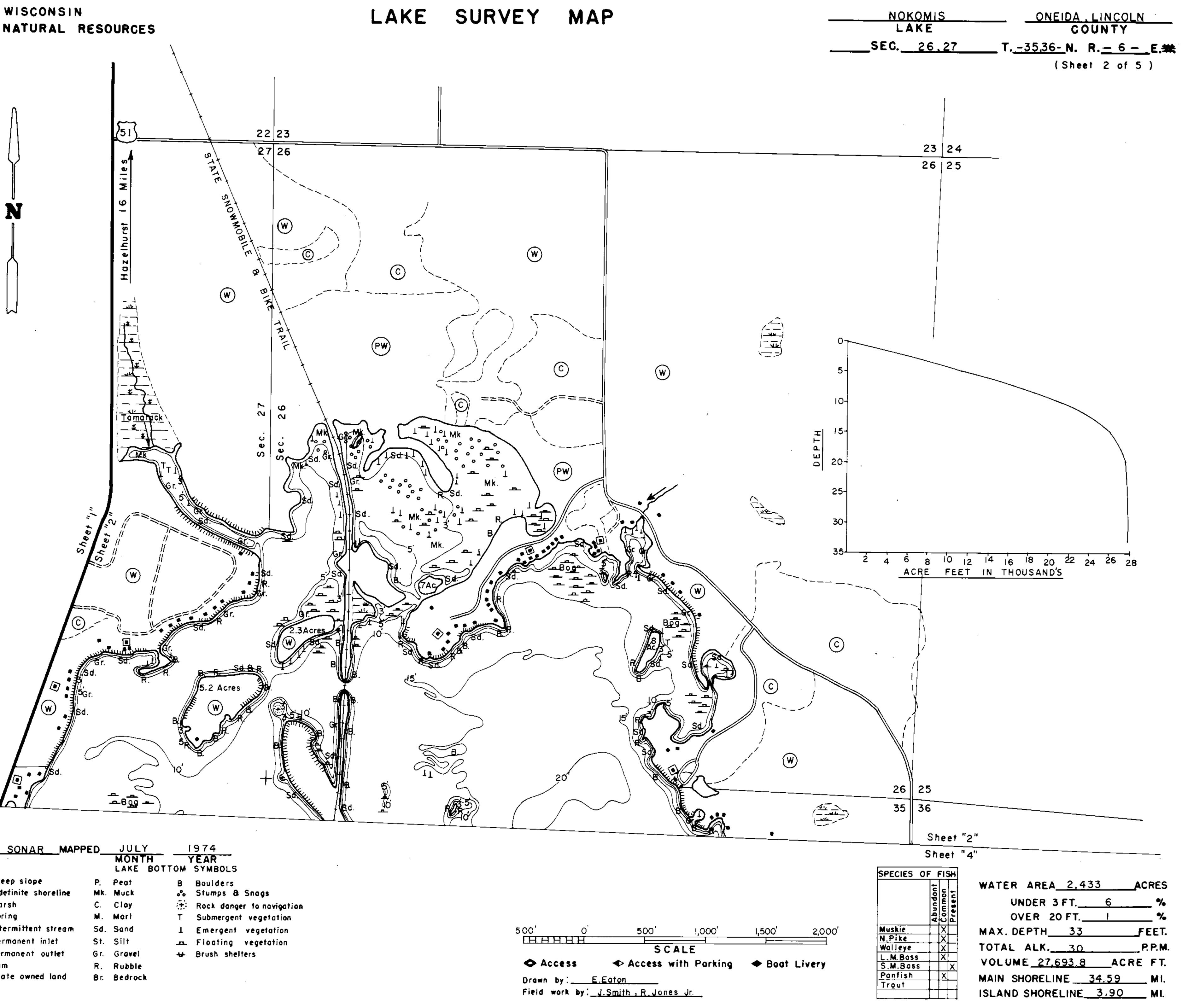
D.N.R. State owned land

Br. Bedrock

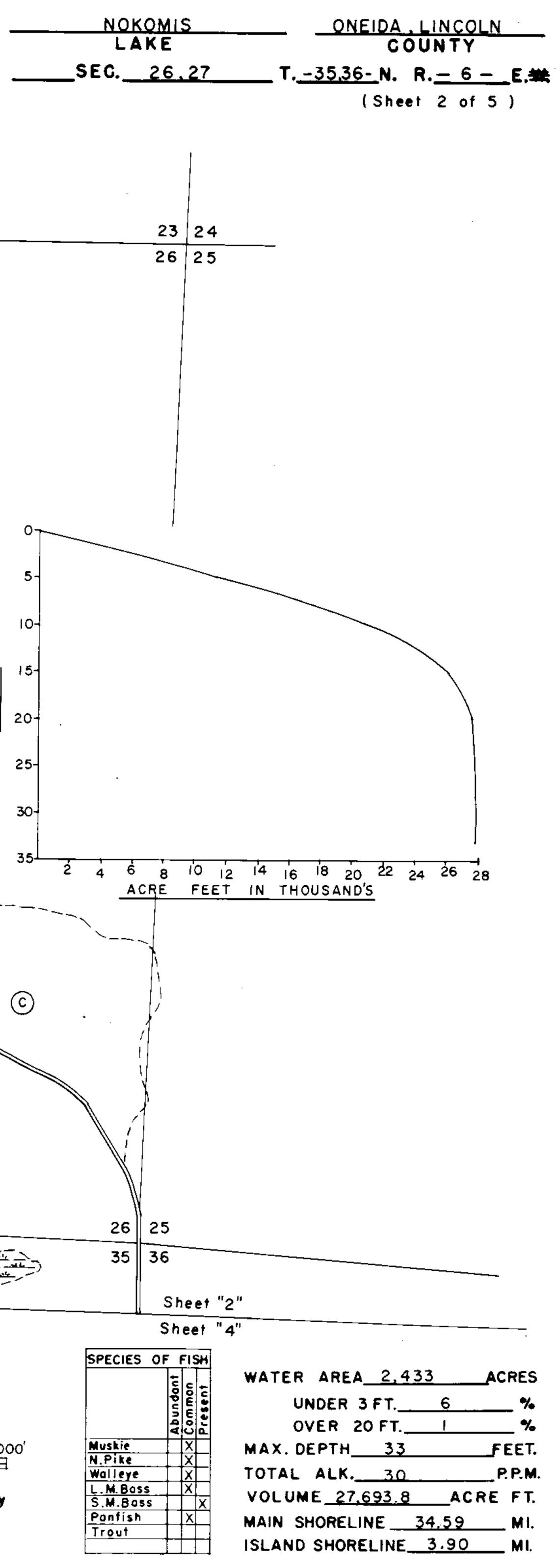








EQUIPMENT REC	CORDI	NG SONAR		D_	JULY	
TOPOGRAPHIC	SYMBO	LS			MONT LAKE	BOTTOM
B Brush	i1000a	Steep slope		P.	Peat	в
(PW) Partially woode	_		relîne	Mk.	Muck	•°•
💓 Wooded	( <b>*</b> **	Marsh		С.	Clay	Œ
C Cleared	0- <b>7</b> +	Spring		Μ.	Mart	Т
Postured		Intermittent s	tream	\$ <b>d</b> .	Sand	T
Agricultural	<b></b>	Permanent in	let	St.	Silt	л
B.M. Bench Mork	<b></b>	Permanent ou	tlet	Gr.	Gravel	<b>₩</b>
Dwelling	<u>↓</u>	Dam		R.	Rubble	
Resort Camp	D.N.R.	State owned	land	<b>8</b> r.	Bedroci	τ

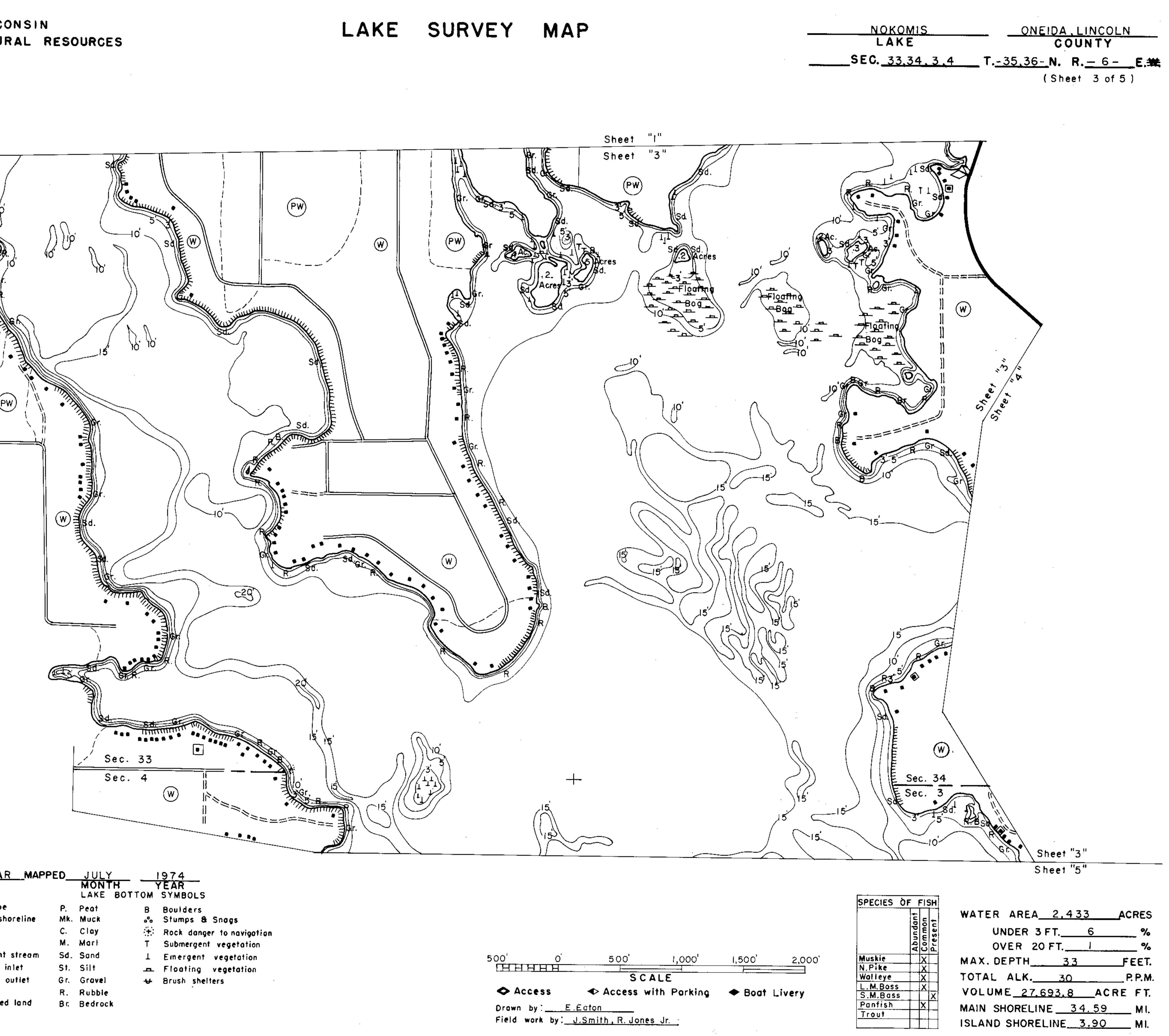


STATE OF WISCONSIN DEPARTMENT OF NATURAL RESOURCES

(PW).

Ν

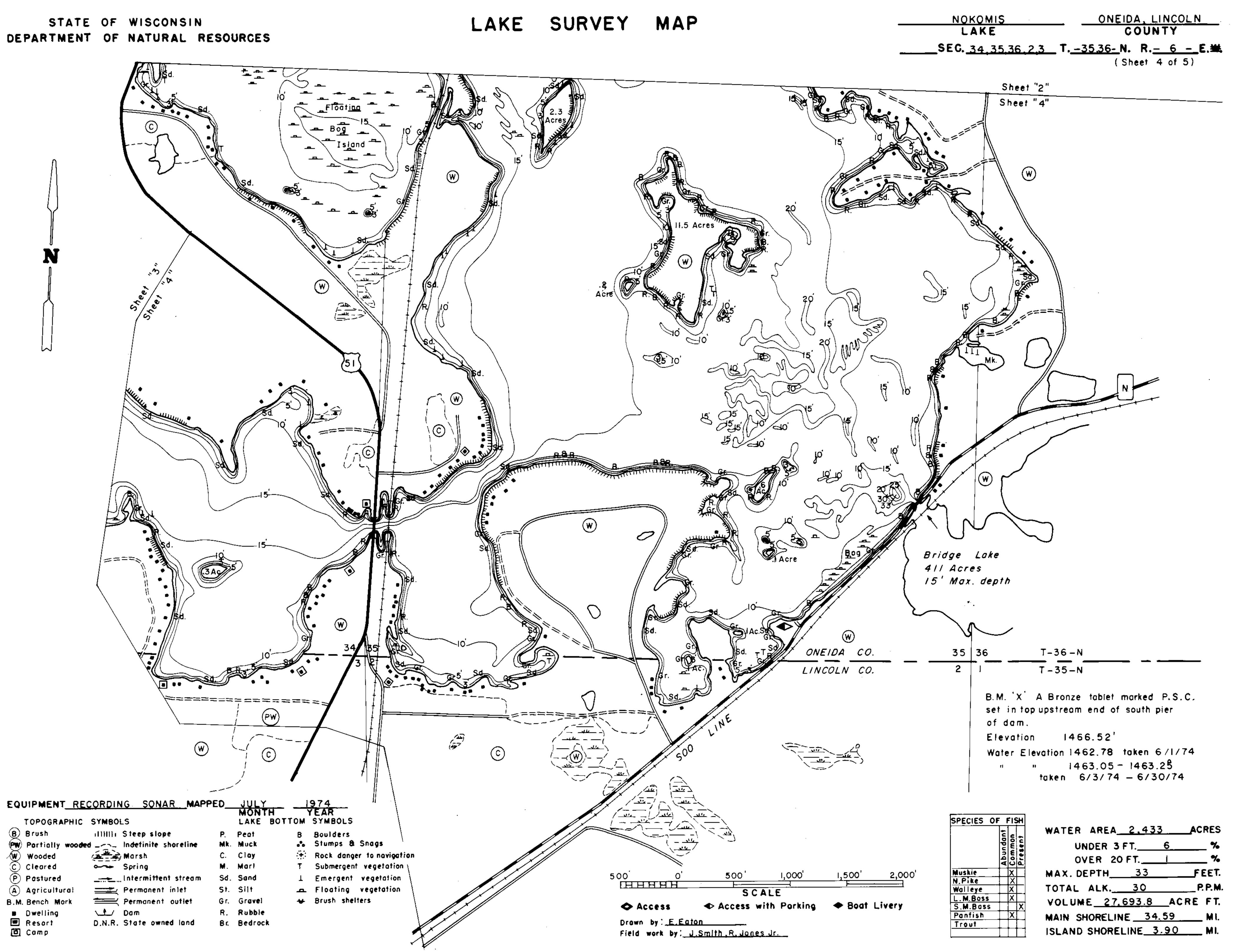
 $\sim$ 



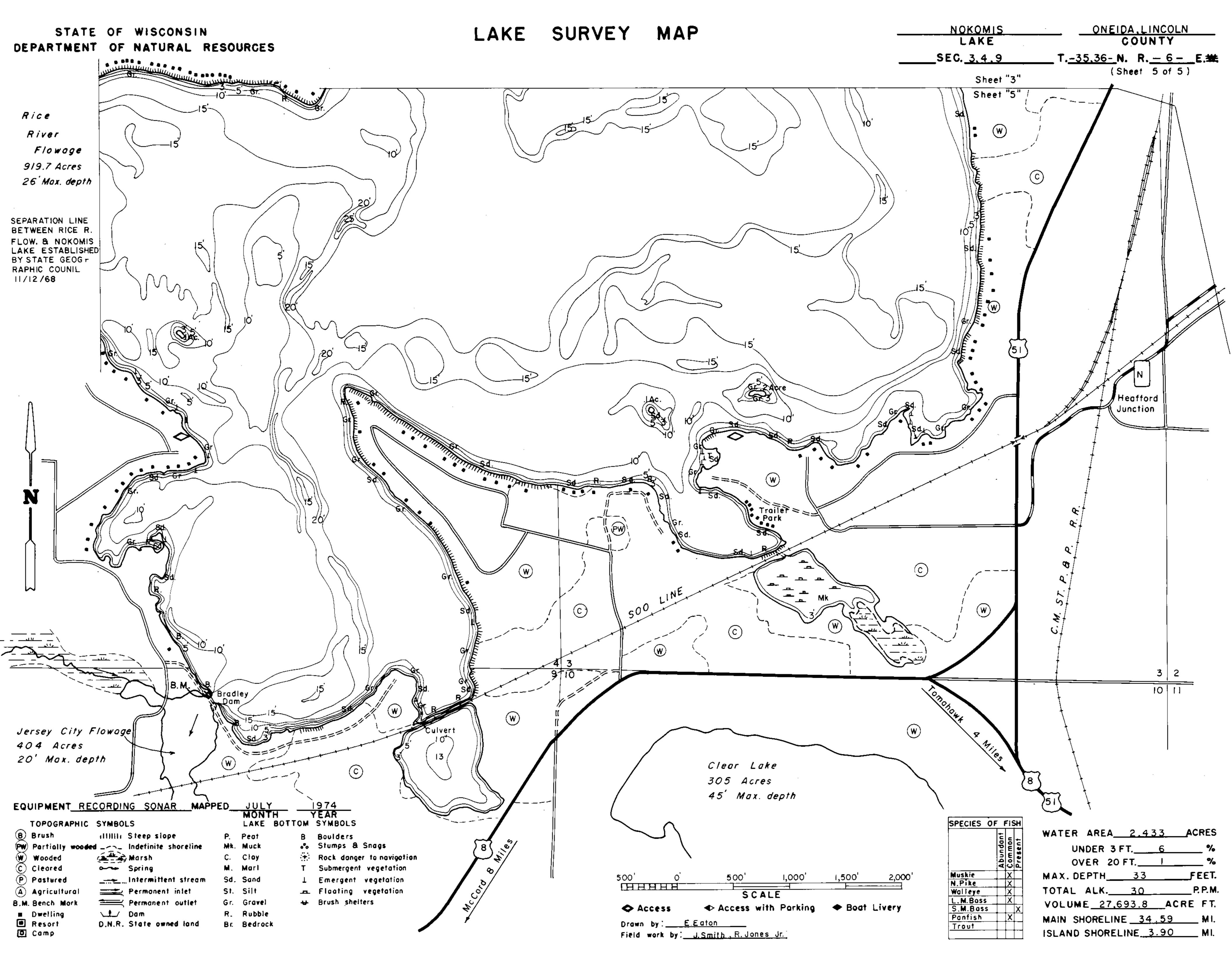
EQUIPMENT REC	<u>CORDING SONAR MA</u>	PPED_	JULY		1974
TOPOGRAPHIC	SYMBOLS		MONTH LAKE BOT		YEAR Symbols
(B) Brush	ililli Steep slope	Ρ.	Peat	B	Boulders
- <del>X</del>	d Indefinite shoreline	Mk.	Muck	ۍ.	Stumps 8a
💓 Wooded	<del>الله عليه</del> ) Marsh	С.	Clay	+	Rock dange
C Cleared	Spring	М.	Mart	т	Submergent
P Pastured	Intermittent_stream	Sd.	Sand	1	Emergent
A Agriculturat		St.	Silt	д	Floating
B.M. Bench Mork	Permanent outlet	Gr.	Gravel	₩	Brush shei
Dwelling	∖/ Dam	R.	Rubble		
Resort Comp	D.N.R. State owned land	Br.	Bedrock		

500'     1,000'     1,500'     2,000'     Muskie     X     MAX       SCALE     SCALE     Walleye     X     TOT       ◆ Access with Parking     ◆ Boat Livery     S.M.Bass     X     VOL       Image: None State     Yot     None State     Yot						r rian <sub>t</sub>	
SCALE SCALE Access with Parking  Boat Livery ton Hubble Deleters N.Pike X Walleye X TOT L.M.Boss X S.M.Bass X Panfish X MAll						L L S	WAT
SCALE SCALE Access with Parking  Boat Livery ton M.Pike X Walleye X L.M.Boss X VOL Panfish X MAll	500'	1,000'	1,500'	2,000			MAX
◆ Access with Parking ◆ Boat Livery       L.M.Boss     X     VOL       ton     Panfish     X     MAII					N.Pike		
◆ Access with Parking ◆ Boat Livery       L.M.Boss     X     VOL       S.M.Bass     X     VOL       ton     Panfish     X     MAII	S C .	ALE			Walleye	X	TOT
Access with Parking - Boat Livery S.M.Bass X VOL ton					L.M.Boss	X	VO
Trout Trout	Access with Parking					VUL	
Irout	ton				Panfish		MATE
mith, R. Jones Jr. ISLA					Trout		TATIWATE
	<u>mith, R. Jone</u>	s Jr.					ISLA

STATE OF WISCONSIN DEPARTMENT OF NATURAL RESOURCES







Source: Wisconsin Department of Natural Resources 608-266-2621 Nokomis Lake – Lincoln - Oneida Counties, Wisconsin DNR Lake Map Date – Jul 1974 - Historical Lake Map - Not for Navigation A Public Document - Please Identify the Source when using it.