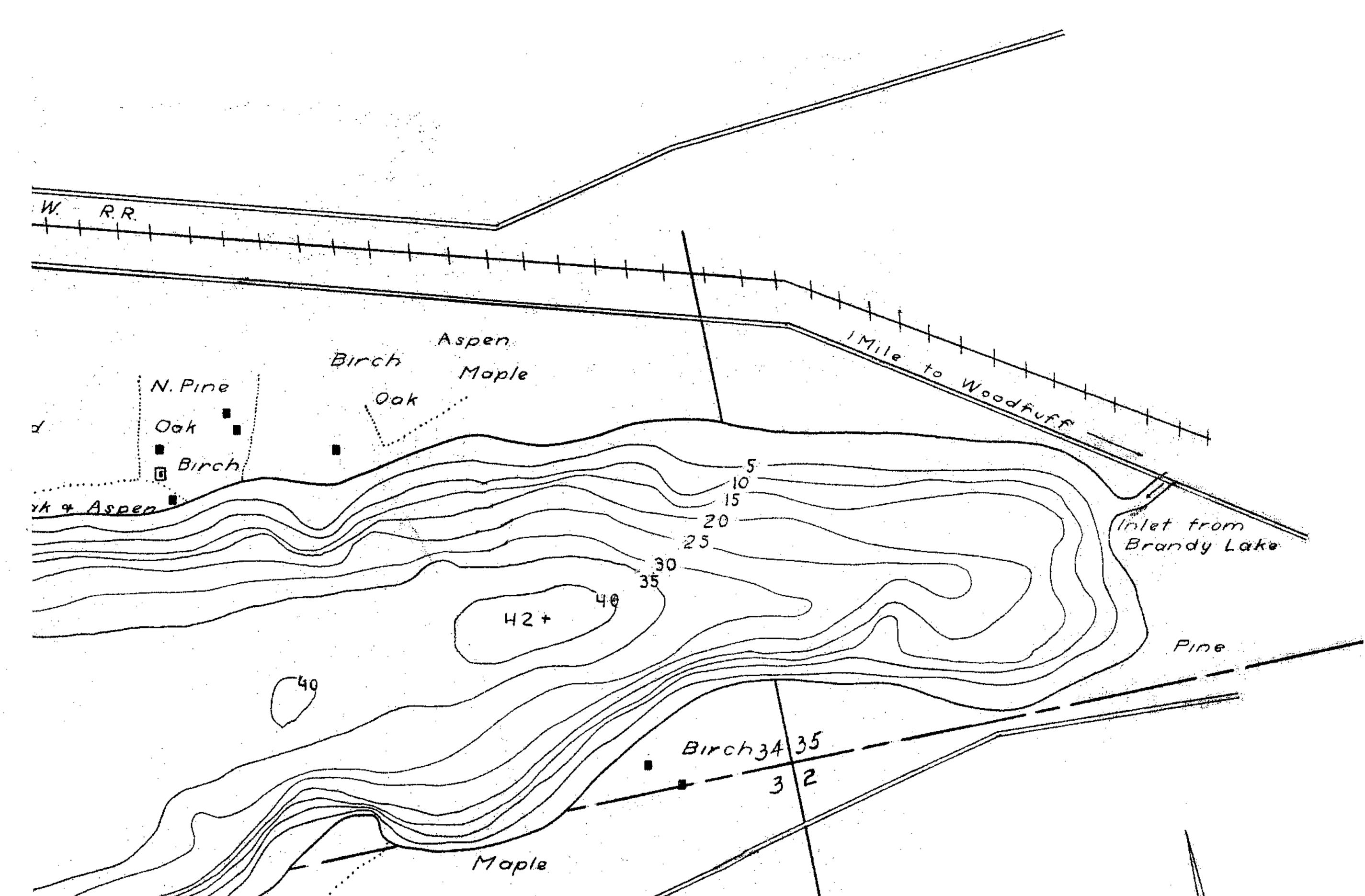
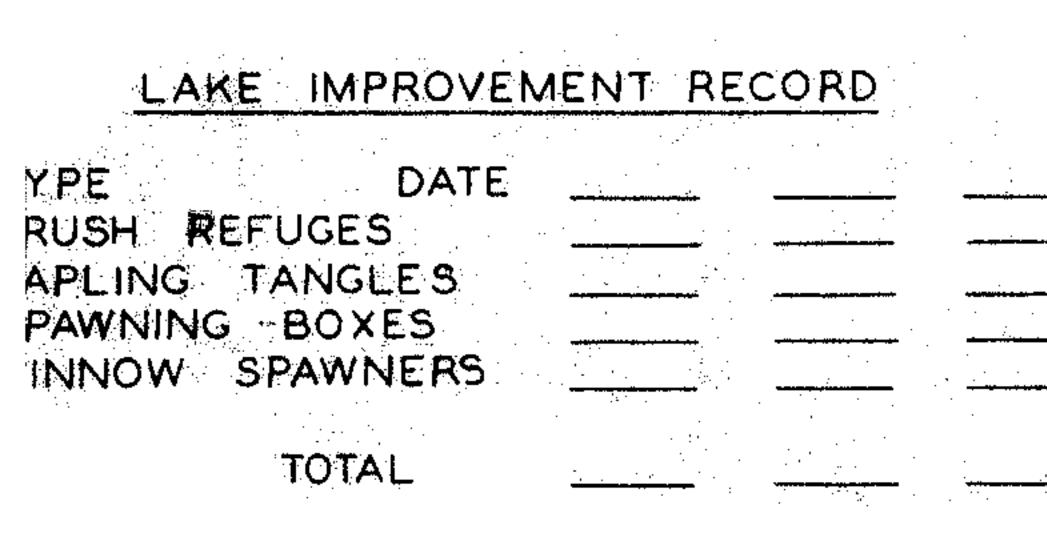
LAKE SURVEY MAP

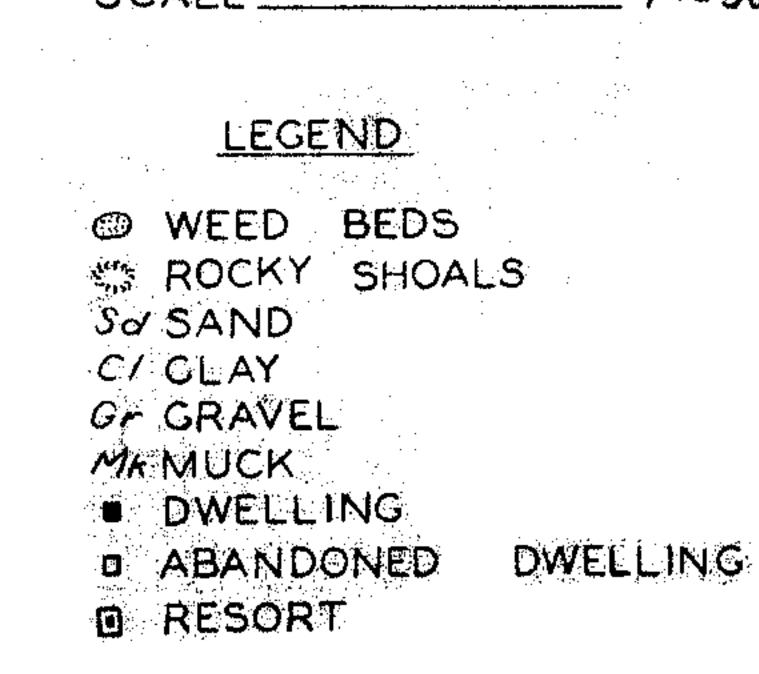
TION

LAKE <u>JOHNSON</u> SECTION <u>3, 34, 35</u> TOWNSHIP <u>39 & 40</u> N RANGE <u>6</u> E TOWN OF <u>WOODPUFF & ARBOR VITAE</u> COUNTY <u>VILAS & ONEIDA</u>

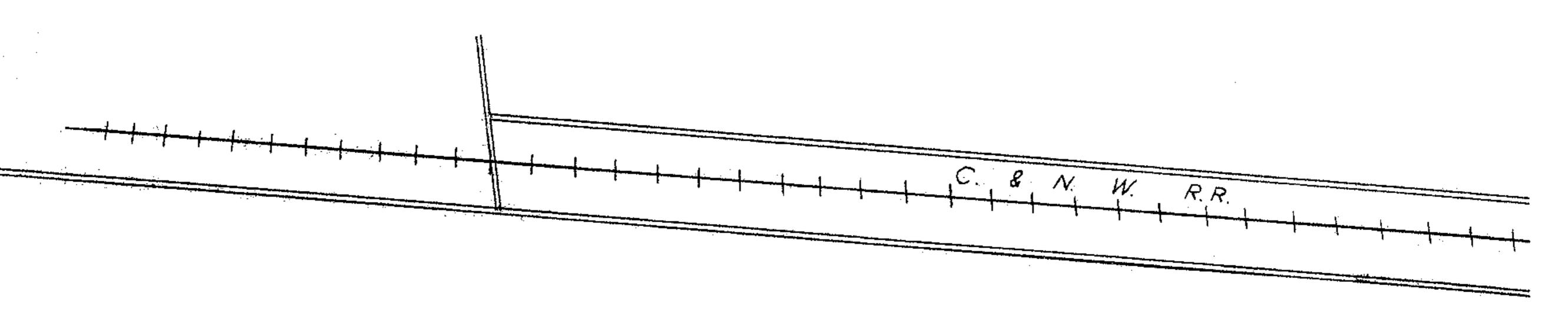


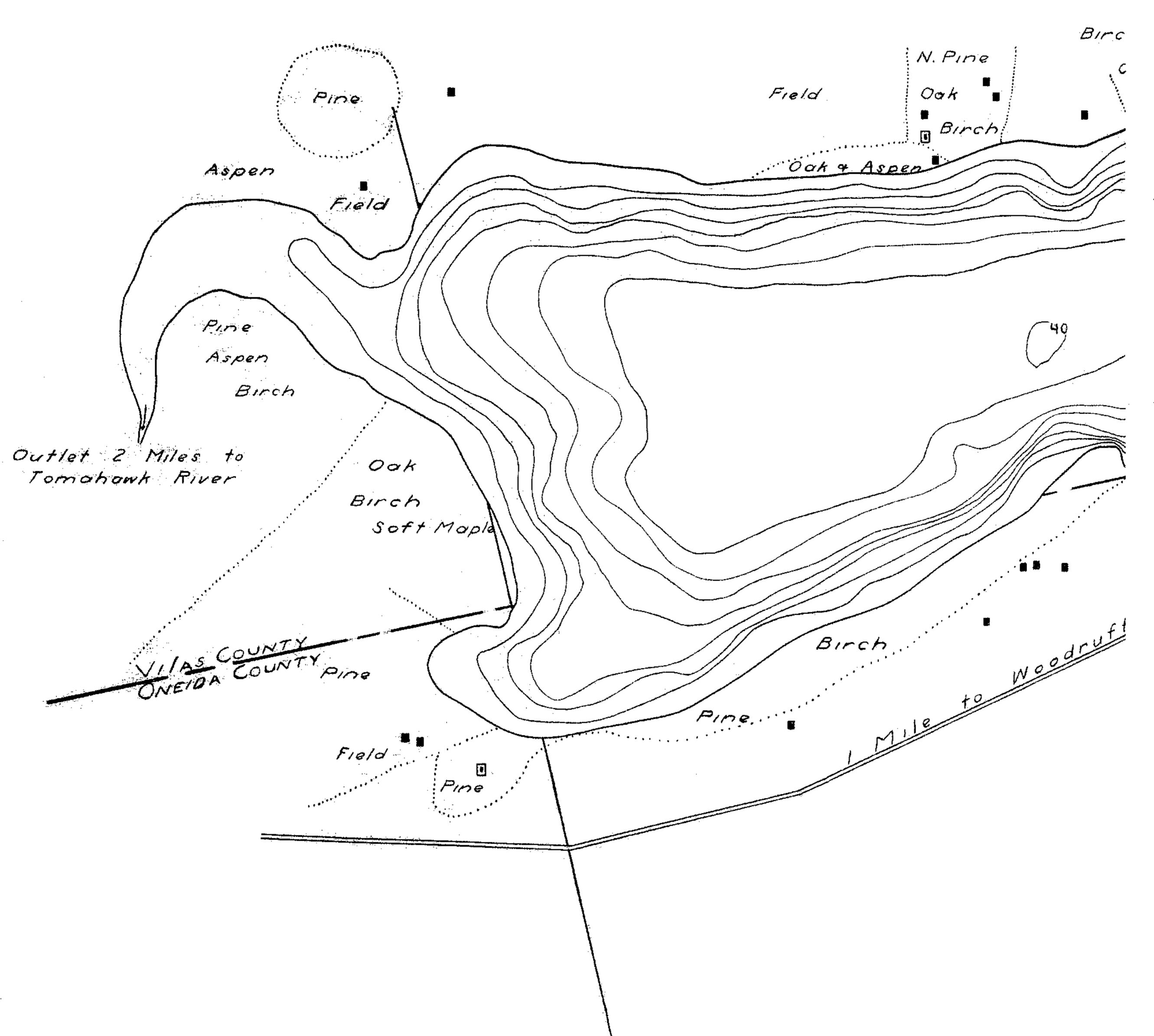
Birch Pine Aspen Birc 89.6 ACRES AREA SHORELINE 2.3 MILES TOTAL DEPTH___ 42 FEET MAX. 1' = 300" SCALE





WISCONSIN CONSERVATION DEPARTMENT LAKE SURVE BIOLOGY DIVISION LAKE AND STREAM IMPROVEMENT SECTION





COMPIL	LED BY		0. S.B.	· · · · · · · · · · · · · · · · · · ·	-
TRACE	D BY	EHI	И	<u> </u>	
SOURC	E OF	INFO	RMATIO	N	
W.P.A.	NATURA	4	SCIENCE	RESEA	RCH
PROJE	CT.	Ĵ,	4N. 19.41	· · · · · · · · · · · · · · · · · · ·	
				·····	
SOUND				······	
	INGS TINTEF	PVAL.	\$		
<u>100 F</u>				0N	

.

TOTAL

Source: Wisconsin Department of Natural Resources 608-266-2621 Johnson Lake – Oneida County, Wisconsin - DNR Lake Map Date – Mar 1941 - Historical Lake Map - Not for Navigation A Public Document - Please Identify the Source when using it.