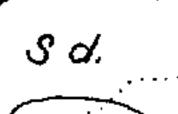


WISCONSIN CONSERVATION DEPARTMENT BIOLOGY DIVISION LAKE AND STREAM IMPROVEMENT SECTION

From Third Lake Creek

Pine



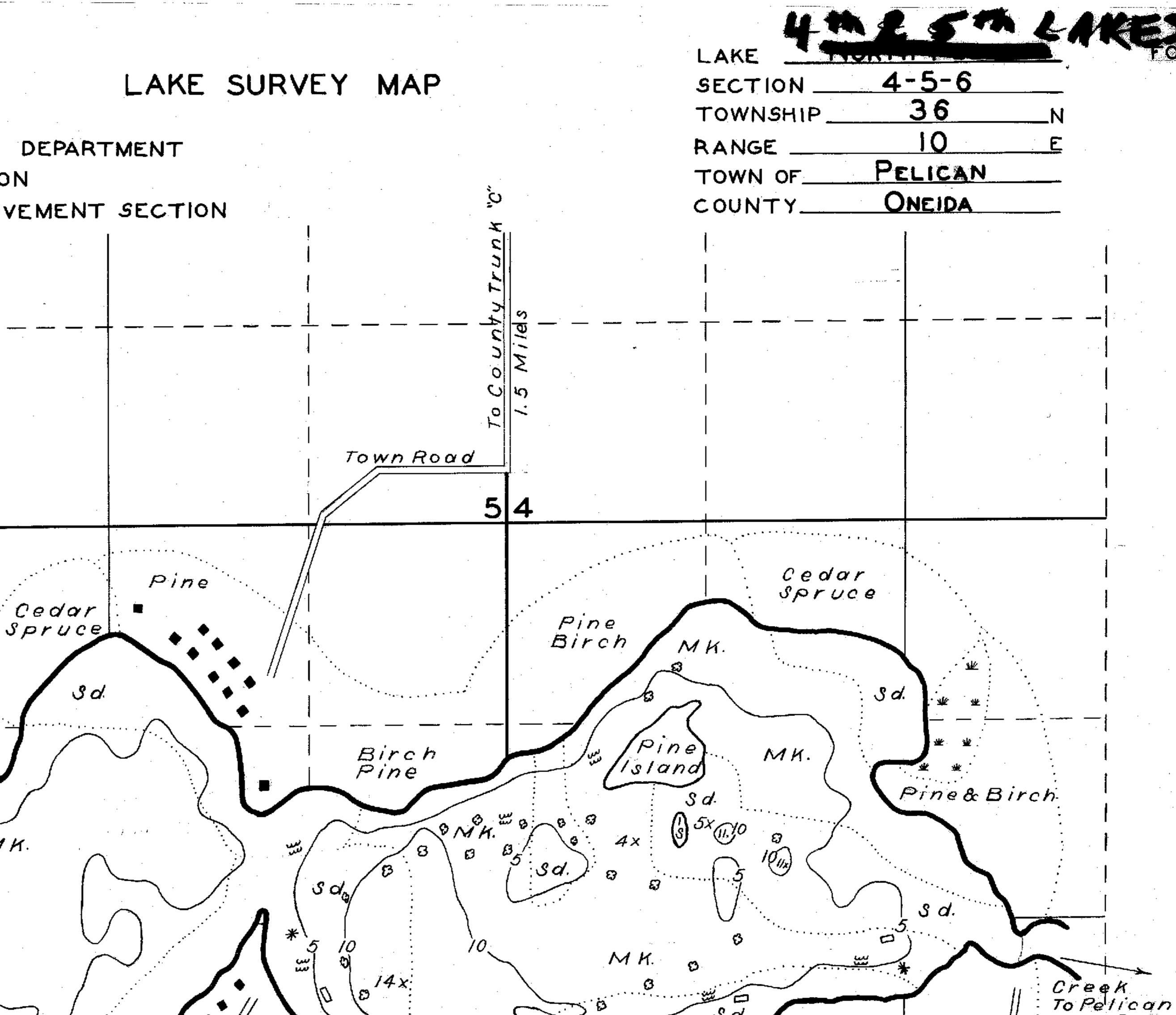
MK.

Pine

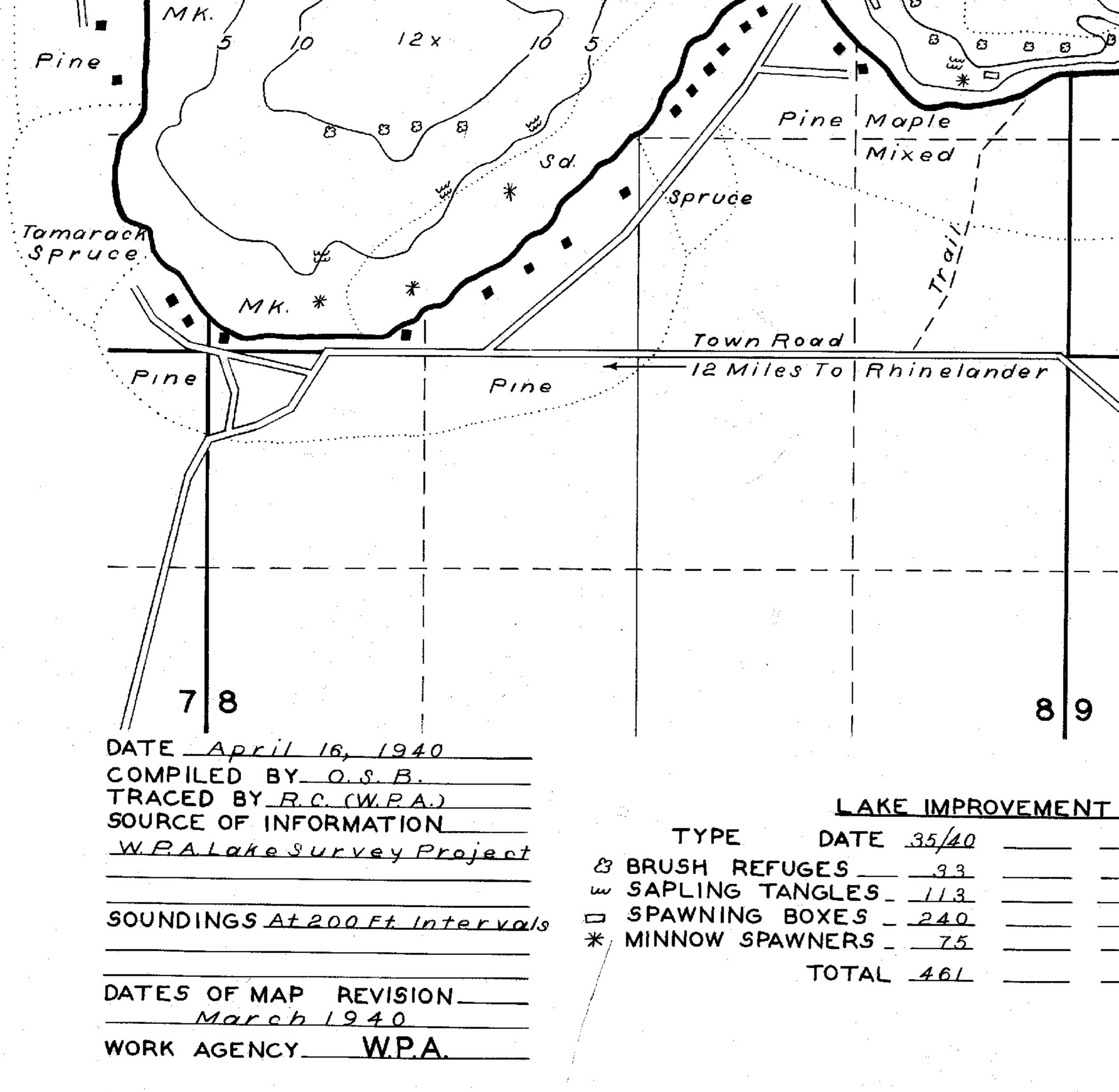
.

Birch

6 5







	LAK	LAKE IMPROVEMENT		
	TYPE DATE	35/40	· · · · · · · · · · · · · · · · · · ·	
යු	BRUSH REFUGES			
w	SAPLING TANGLES_			
	SPAWNING BOXES _	240	·	
	MINNOW SPAWNERS_		~~	
	TOTAL	461		

Mixed Pine & Birch

Sd.


AREA _____ 505 ACRES SHORELINE_ 5.2 Miles MAX. DEPTH_ 14 FT.

SCALE / inch Equal 800 Ft.

RECORD

LEGEND

WEED BEDS ROCKY SHOALS Sasand C/CLAY GrGRAVEL MKMUCK DWELLING - ABANDONED DWELLING RESORT



Source: Wisconsin Department of Natural Resources 608-266-2621 Fourth Lake (4th Lake) – Oneida County, Wisconsin - DNR Lake Map Date – Apr 1940 - Historical Lake Map - Not for Navigation A Public Document - Please Identify the Source when using it.