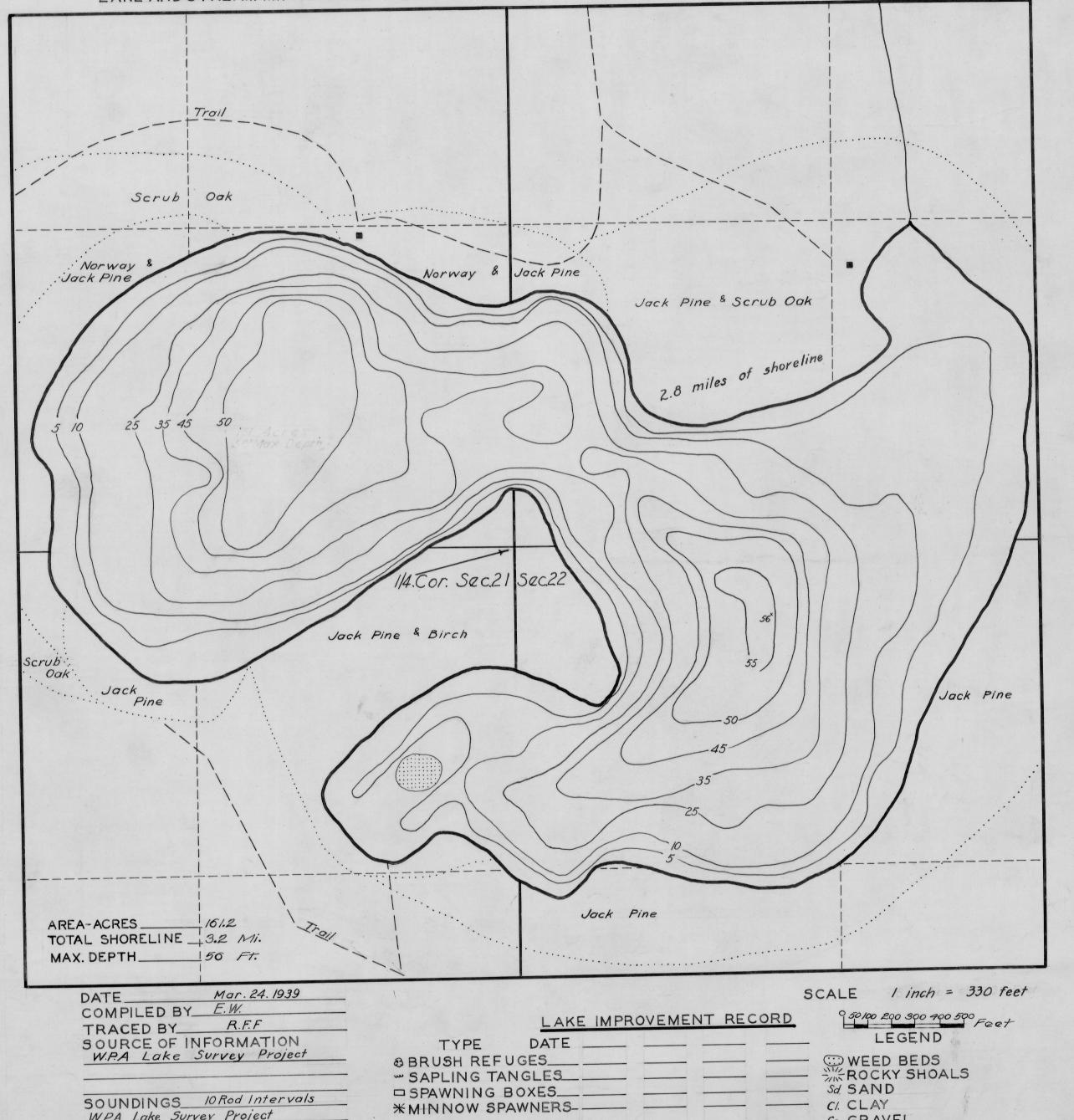
LEADER LAKE_ 21-22 SECTION_ 43 TOWNSHIP 12 RANGE. WASCOTT TOWN OF_ DOUGLAS COUNTY

WISCONSIN CONSERVATION DEPARTMENT BIOLOGY DIVISION LAKE AND STREAM IMPROVEMENT SECTION



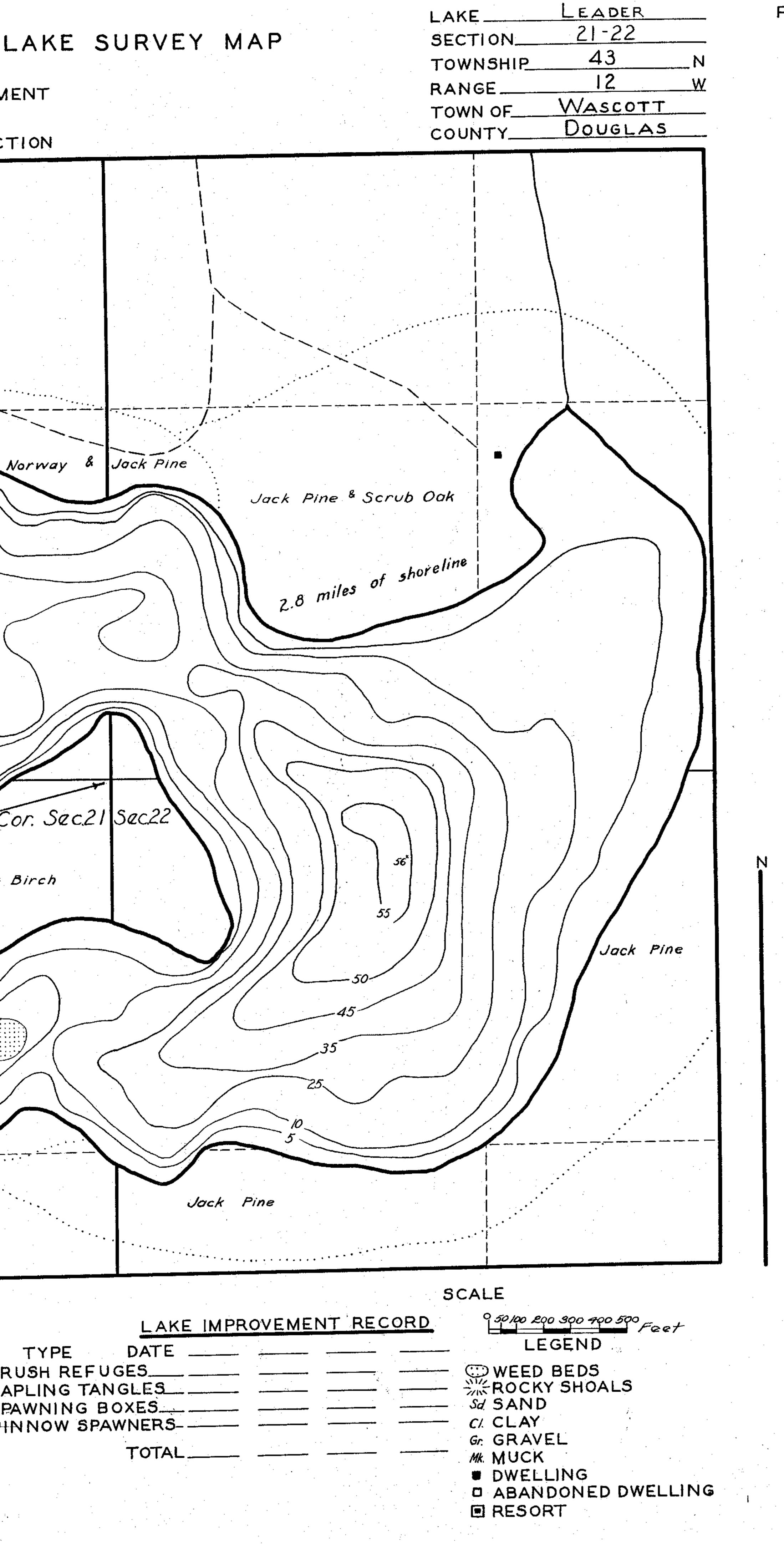
W.P.A. Lake Survey Project DATES OF MAP REVISION WORK AGENCY W.P.A.

TOTAL.

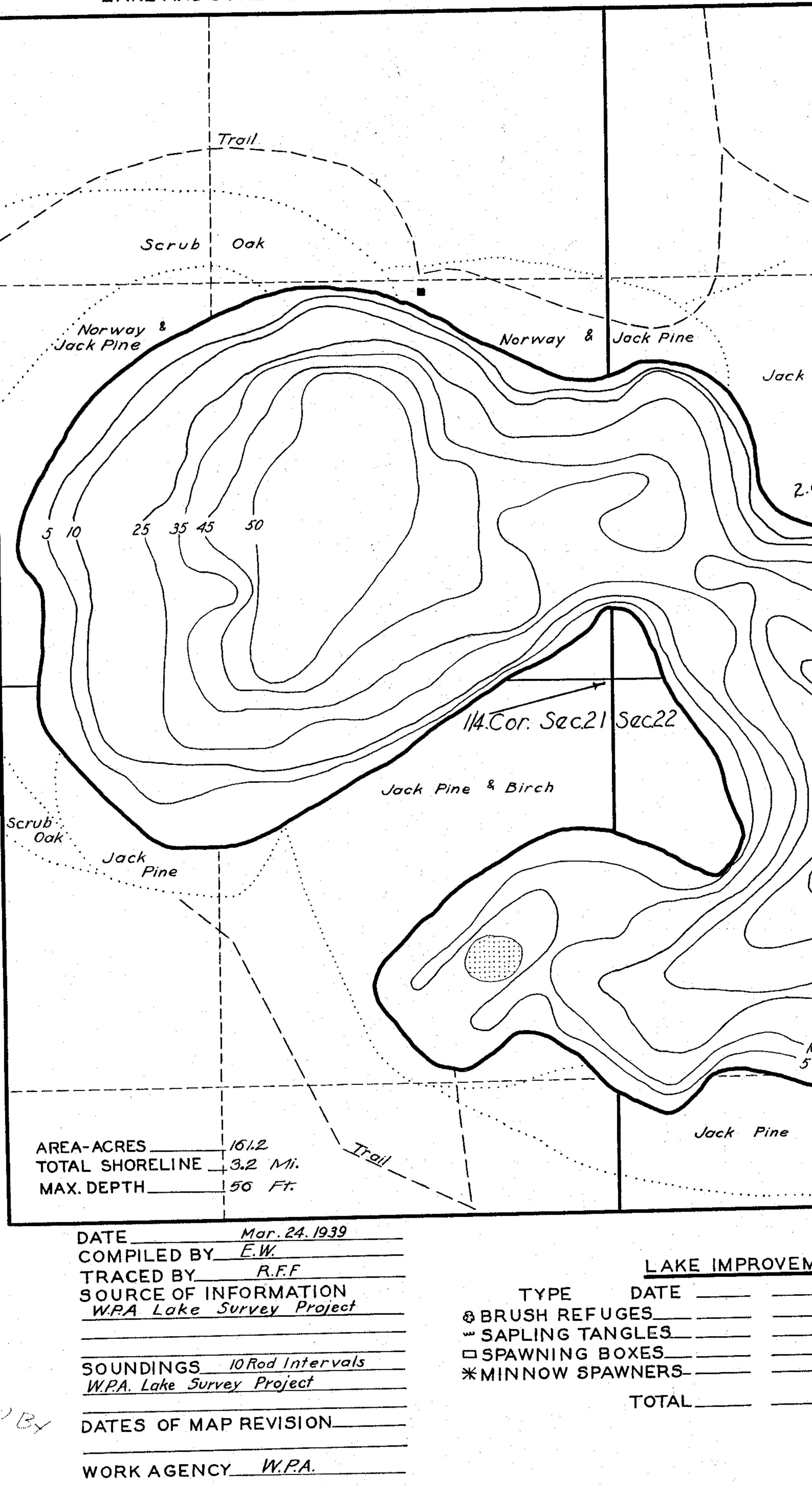
Gr. GRAVEL Mk. MUCK

• DWELLING - ABANDONED DWELLING

■ RESORT



WISCONSIN CONSERVATION DEPARTMENT BIOLOGY DIVISION LAKE AND STREAM IMPROVEMENT SECTION



Source: Wisconsin Department of Natural Resources 608-266-2621 Leader Lake – Douglas County, Wisconsin DNR Lake Map Date – Mar 1939 - Historical Lake Map - Not for Navigation A Public Document - Please Identify the Source when using it.