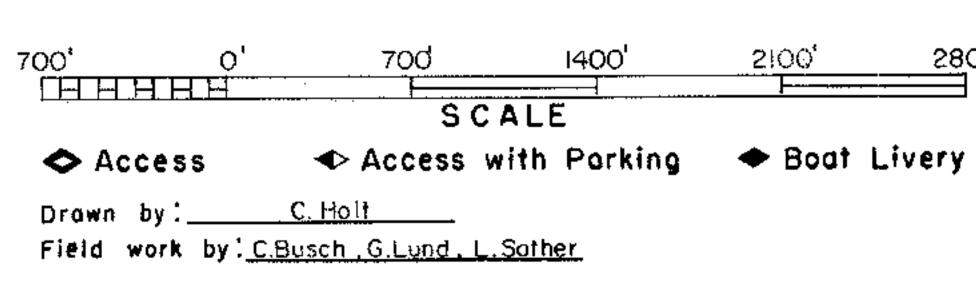
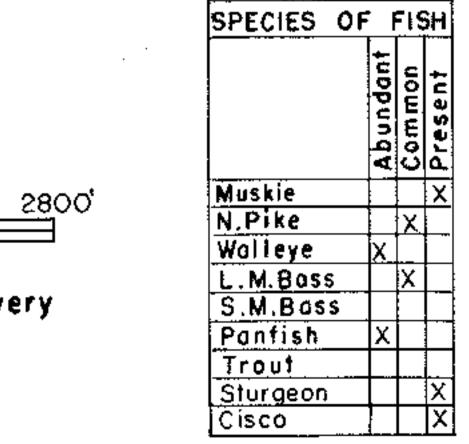


EQUIPMENT RE	CORDING SONAR MAPP	'ED	JUNE MONTH		1972 (EAR
TOPOGRAPHIC	SYMBOLS			TTOM	SYMBOLS
B Brush PW Partially wooded	1111111 Steep slope d Indefinite shoreline	P. Mk.	Peat Muck	B °°	Boulders Stumps
👿 Wooded	Morsh (تيويغ الكيمية)	C.	Clay	+	Rock dan
C Cleared	Spring	м.	Mart	Ť	Submerge
P Postured	Intermittent_stream	Sd.	Sand	1	Emergen
A gricultural		St.	Silt	 _	Floating
B.M. Bench Mark	🚟 Permanent outlet	Gr.	Gravel	₩	Brush sh
Dwelling	∖_t/ Dam	R.	Rubble		
Resort Comp	D.N.R. State owned land	84	Bedrock		

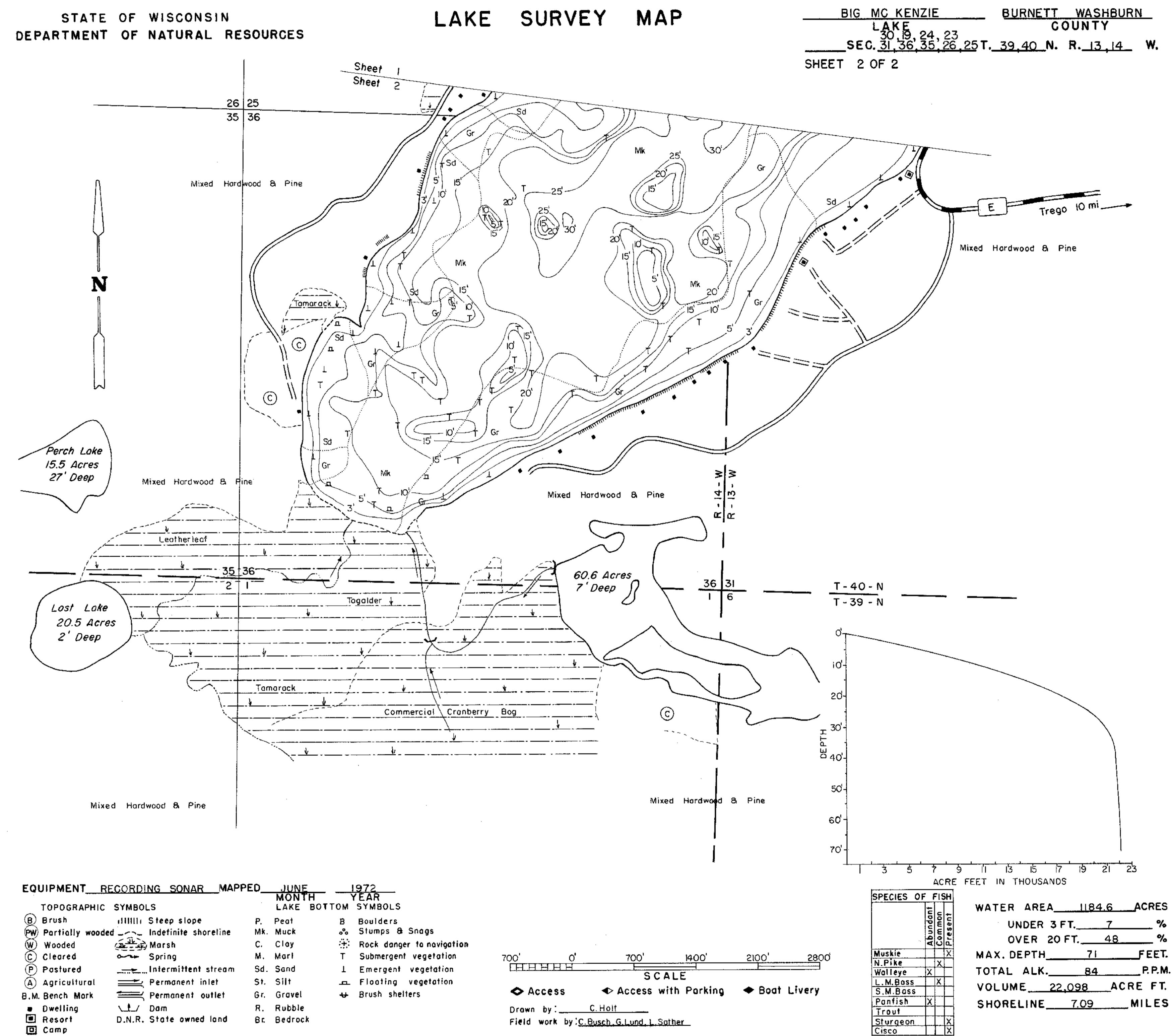
LS rs & Snags anger to novigation gent vegetation ent vegetation ng vegetation shelters





WATER ARE	A <u> </u>	.6	ACRES
UNDER	3 FT	7	%
OVER	20 FT	48	%
MAX. DEPTH	71		FEET.
TOTAL ALK	. 84		_P.P.M.
VOLUME	22,098	_ACR	EFT.
SHORELINE	700	N	ALL ES
SHUNLLING	<u> </u>		

STATE OF WISCONSIN



EQUIPMENT R	ECORDING SONAR MAPP	'ED_	JUNE	<u> </u>	972
TOPOGRAPHIC	SYMBOLS		MONTH LAKE E	BOTTOM	YEAR Symbols
Brush (PW) Partially woode	utititi Steep slope d Indefinite shoreline	Р. Mk.	Peat Muck	B °°	Boulders Stumps (
Wooded	(a) Marsh	C.	Clay	.+.	Rock dan
C Cleared	Spring	Μ.	Mari	Т	Submerge
Postured	Intermittent stream	Sd.	Sand	Ŧ	Emergen
(Ā) Agricultural		St.	Silt	ட	Floating
B.M. Bench Mork	Permanent outlet	Gr.	Gr ave l	4+	Brush sh
Dwelling	∖_t_/ Dam	R.	Rubble		
Resort	D.N.R. State owned land	8 r.	Bedrock		

700' 0'	700'	1400'	2100'	-
	SCA	ALE	• · · · · · · · · · · · · · · · ·	
🗢 Access	Access w	ith Parking	🗢 Boat L	ł
Drown by:				
Field work by	C. Busch, G.Lund, L. Sc	<u>ither</u>		

Source: Wisconsin Department of Natural Resources 608-266-2621 Big McKenzie Lake – Burnett County, Wisconsin DNR Lake Map Date – Jun 1971 - Historical Lake Map - Not for Navigation A Public Document - Please Identify the Source when using it.