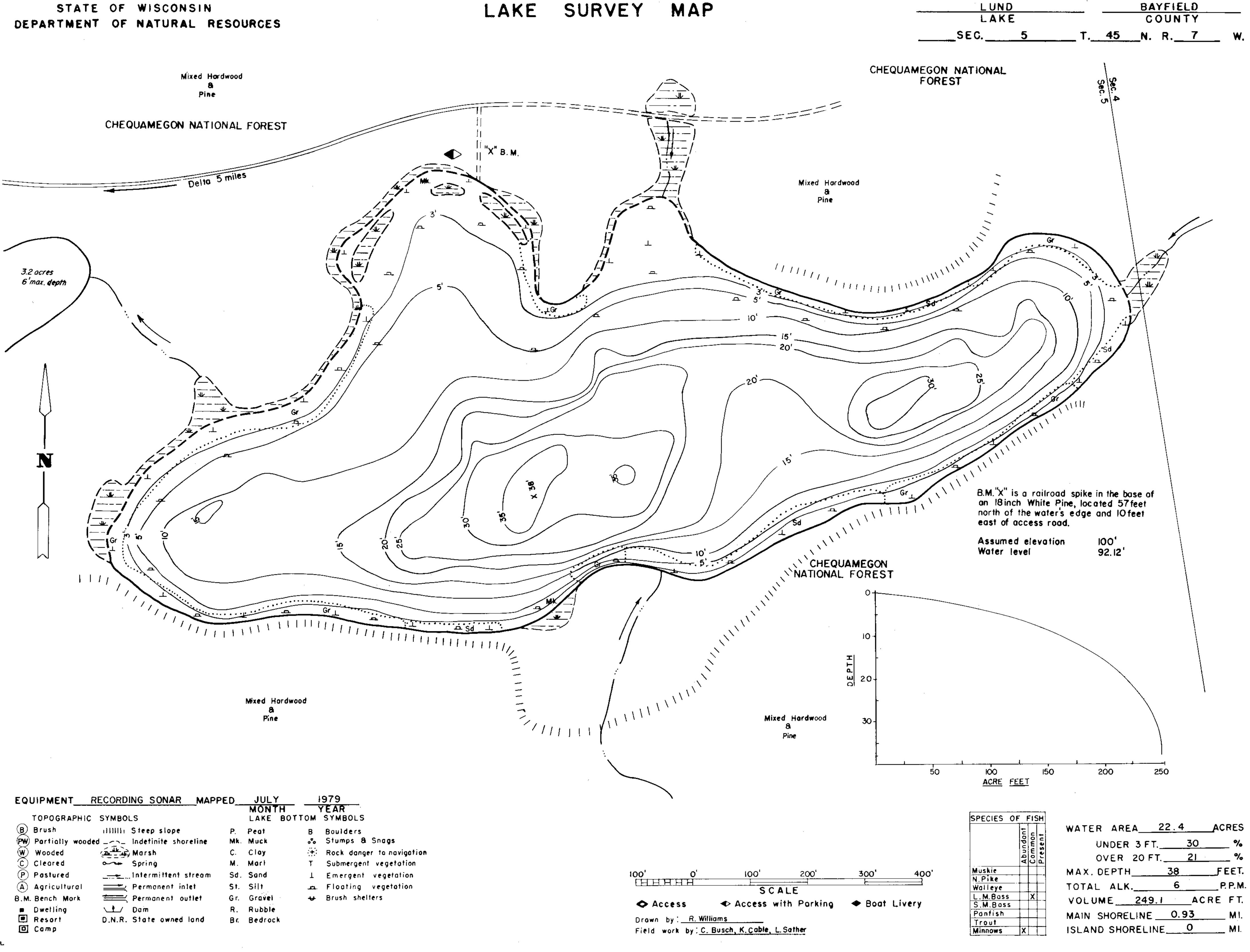
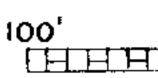
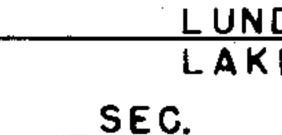
STATE OF WISCONSIN



EQUIPMENT	RECORDING SONAR MAPP	MAPPED		ł	197	
TOPOGRAPHI	C SYMBOLS		LAKE I	воттом	YE Si	
🛞 Brush	allilla Steep slope	Ρ.	Peat	В	Bo	
- (PW) Partially woo	ded Indefinite shoreline	Mk.	Muck	ిం	St	
👿 Wooded	Marsh (تيد الله الله الله الله الله الله الله الل	Ç.	Clay	÷:	Re	
C Cleared	Spring	Μ.	Mart	Ţ	S	
Postured	Intermittent_stream	\$₫.	Sand	T	E	
(Ā) Agricultural		St.	Silt	A	F	
8.M. Bench Mork	Permanent outlet	Gr.	Gravel	++	В	
Dwetling	∖_t/ Dam	R.	Rubble			
🗰 Resort	D.N.R. State owned land	B¢	Bedrock			







Source: Wisconsin Department of Natural Resources 608-266-2621 Lund Lake – Bayfield County, Wisconsin DNR Lake Map Date – Jul 1979 - Historical Lake Map - Not for Navigation A Public Document - Please Identify the Source when using it.