# Presque Isle Wilderness Waters Program Aquatic Plant Management Plan – Oxbow Lake

#### Prepared for:

Presque Isle Town Lakes Committee Contact: Otto Novak P.O. Box 37 Presque Isle, Wisconsin 54557

### Prepared by:

White Water Associates, Inc. Dean Premo, Ph.D. 429 River Lane, P.O. Box 27 Amasa, Michigan 49903



Date: December 2015



# Presque Isle Wilderness Waters Program Aquatic Plant Management Plan – Oxbow Lake

This plan is a product of WDNR Lake Planning Grant (LPL-1509-13) awarded to:

Presque Isle Town Lakes Committee P.O. Box 37 Presque Isle, Wisconsin 54557 Contact: Otto Novak

Phone: (715) 686-2628; E-mail: wefish2@hughes.net

#### Submitted to:

Wisconsin Department of Natural Resources
Attention: Kevin Gauthier, Sr., Water Resource Management Specialist
8770 Hwy J
Woodruff, WI 54568

Phone: (715) 365-5211 ext. 214; Email: Kevin.GauthierSr@wisconsin.gov

#### Prepared by:

White Water Associates, Inc.
Dean Premo, Ph.D., Angie Stine, B.S., Caitlin Clarke, B.S., and Kent Premo, M.S.
429 River Lane, P.O. Box 27
Amasa, Michigan 49903

Phone: (906) 822-7889; E-mail: dean.premo@white-water-associates.com

Cite as: Premo, Dean, Angie Stine, Caitlin Clarke and Kent Premo. 2015. Presque Isle Wilderness Waters Program: Oxbow Lake Aquatic Plant Management Plan. White Water Associates, Inc.





## **TABLE OF CONTENTS**

Chapter 1.	Introduction	1		
Chapter 2.	Study Area	4		
Chapter 3.	Purpose and Goal Statements	8		
Chapter 4.	Information and Analysis	9		
	Part 1. Watershed	9		
	Part 2. Aquatic Plant Management History	13		
	Part 3. Aquatic Plant Community Description	13		
	Part 4. Fish Community	18		
	Part 5. Water Quality and Trophic Status	18		
	Part 6. Water Use	18		
	Part 7. Riparian Area	18		
	Part 8. Wildlife	19		
	Part 9. Stakeholders	19		
Chapter 5.	Recommendations, Actions, and Objectives	20		
Chapter 6. Contingency Plan for AIS				
Appendix A	A – Literature Cited			
Appendix E	B – Tables and Figures			
Appendix C	C – Review of Lake Water Quality			



### CHAPTER 1

### Introduction

The *Presque Isle Wilderness Waters Program* results from the efforts of the Presque Isle Town Lakes Committee, an organization that has been active since 2005. The Lakes Committee views stewardship of lakes as an ongoing endeavor that is integrated, coordinated, and administered by the Lakes Committee. This broader perspective accommodates the appropriate range of geographic scales from which to approach lake stewardship: a discrete "lake specific" focus that goes hand-in-hand with waterscape-wide awareness.

This aquatic plant management plan addresses Oxbow Lake. Despite this specificity, it maintains the waterscape perspective crucial to effective lake stewardship. This is especially important when it comes to preventing introduction and establishment of aquatic invasive species (AIS). The closely related *Wilderness Waters Adaptive Management Plan* (Premo et al., 2015) provides additional overarching waterscape level examination that allows greater opportunity and efficiency in water resource management and education.

A systematic survey of aquatic plants using the Wisconsin Department of Natural Resources (WDNR) "point-intercept" method was an important underpinning of this aquatic plant management plan. An analysis of the plant data along with water quality and other lake information allowed the preparation of the plan.

Aquatic plants rarely get the respect they merit, although this is slowly changing. We still call an aquatic plant bed a "weed bed." Many aquatic plants have "weed" in their names (e.g., duckweed, pondweed, or musky weed). Likely this term was borrowed from "seaweed" and not intended as derogatory, but in today's use, "weed" connotes an unwanted, aggressively growing plant. Such is not the case for the vast majority of aquatic plants. In fact, aquatic plants are a vital part of a lake ecosystem, recycling nutrients, providing vertical and horizontal structure, and creating habitat for animal life. Invertebrates, including crustaceans and insects, live on or within this "aquatic forest." Fish find food and shelter within aquatic plant beds. Waterfowl eat parts of plants directly as well as feed on invertebrates associated with the plants. Muskrats eat aquatic plants and particularly love cattails and bulrushes. Otter and mink hunt invertebrates and small vertebrates within the shelter of submergent and emergent beds. In shallow water, great blue herons find fishes among the plants.

In lakes that receive an excess of nutrients (particularly from fertilizers or leaking septic tanks), plant growth can become too lush or dominated by only a few species. As these abundant plants die, their decomposition can depress dissolved oxygen levels and diminish suitability for fish. Algae can respond rapidly to nutrient influxes and create nuisance conditions. These phenomena can cause humans to view all aquatic plants in a negative light.

On another negative front, non-native plant species, transported on boats and trailers or dumped from home aquariums, private ponds and water gardens may come to dominate a water body to the exclusion of a healthy diversity of native species. Eurasian water-milfoil (*Myriophyllum spicatum*) is one of the better known examples of these so-called aquatic invasive plant species.

For most lakes, native aquatic plants are an overwhelmingly positive attribute, greatly enhancing the aesthetics of the lake and providing good opportunities for fishing, boating, swimming, snorkeling, sight-seeing, and hunting.

When it comes to aquatic plant management, it is useful to heed the mantra of the medical profession: "First, do no harm." It is both a social and scientific convention that aquatic plant management is more effective and beneficial when a lake is considered as an entire and integrated ecosystem. Anyone involved in aquatic plant management should be aware that a permit may be required to remove, add, or control aquatic plants. In addition, anyone using Wisconsin's lakes must comply with the "Boat Launch Law" that addresses transport of aquatic plants on boat trailers and other equipment. A good review of the laws, permits, and regulations that affect management and behavior surrounding aquatic plants can be found in the WDNR guidelines called *Aquatic Plant Management in Wisconsin*.<sup>1</sup>

In preparing this plan, we followed guidelines in *Aquatic Plant Management in Wisconsin*. The resulting plan is an adaptive plan (Walters, 1986). Simply put, it will be modified as new information becomes available. The WDNR Guidance document outlines three objectives that may influence preparation of an aquatic plant management plan. Currently, the motivation for this plan lies in the first two objectives:

- *Protection* preventing the introduction of nuisance or invasive species into waters where these plants are not currently present;
- *Maintenance* continuing the patterns of recreational use that have developed historically on and around a lake; and

.

<sup>1</sup> http://www4.uwsp.edu/cnr/uwexlakes/ecology/APM/APMguideFull2010.pdf

• **Rehabilitation** - controlling an imbalance in the aquatic plant community leading to the dominance of a few plant species, frequently associated with the introduction of invasive non-native species.

During projects with the WDNR Planning Grant Program and through past efforts, Town Lakes Committee has followed the first five steps in the seven-step plan outlined in the Guidance Document for developing an aquatic plant management plan:

- 1. Goal setting Getting the effort organized, identifying problems to be addressed, and agreeing on the goals;
- 2. Inventory Collecting baseline information to define the past and existing conditions;
- 3. Analysis Synthesizing the information, quantifying and comparing the current conditions to desired conditions, researching opportunities and constraints, and setting directions to achieving the goals;
- 4. Alternatives Listing possible management alternatives and evaluating their strengths, weaknesses and general feasibility;
- 5. Recommendations Prioritizing and selecting preferred management options, setting objectives, drafting the plan;
- 6. Implementation Formally adopting the plan, lining up funding, and scheduling activities for taking action to achieve the goals;
- 7. Monitor & Modify Developing a mechanism for tracking activities and adjusting the plan as it evolves.

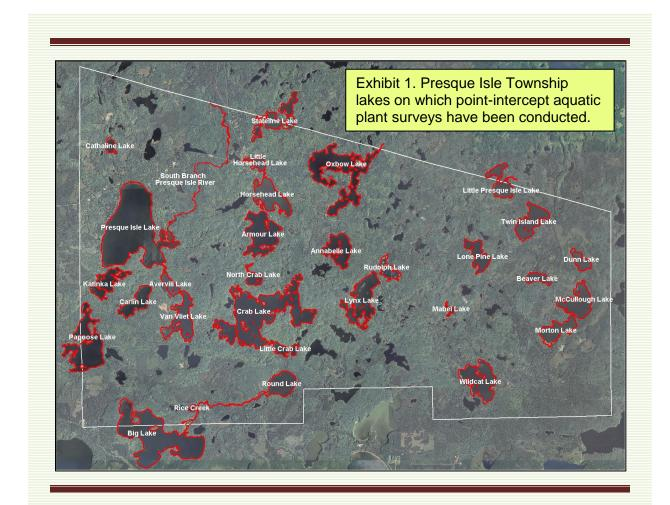
Besides this introductory chapter, this plan is organized in six Chapters. The study area is described in Chapter 2. Chapter 3 states the purpose and goals for the plan. Chapter 4 presents an inventory and analysis of information that pertain to the plan including the results of the aquatic plant survey. Chapter 5 provides recommendations that support the overall goals and establish the stewardship component of plan. Finally, Chapter 6 presents actions and objectives for implementing the plan. Three appendices complete this document. Appendix A contains literature cited, Appendix B contains tables and figures for the aquatic plant survey, and Appendix C contains a *Review of Oxbow Lake Water Quality*.



## **CHAPTER 2**

# **Study Area**

Presque Isle Township is one of the northern-most townships in Vilas County, Wisconsin. Presque Isle Township's northern border is shared with the State of Michigan. In fact some of the Presque Isle Township lakes lie on the state border. The location of the subject of this APM Plan (Oxbow Lake) is shown in Exhibit 1 along with other lakes in Presque Isle Township that have had point-intercept aquatic plant surveys conducted. Exhibit 2 is an aerial view of Oxbow Lake.



"Almost an island" is the literal translation of the French phrase "Presque Isle." Early French missionaries, perhaps disoriented by the preponderance of water in this north central Wisconsin landscape applied the name, "Presque Isle" to describe an area where the water seemed to dominate the land. The French visitors and Native Americans certainly recognized this landscape as special. Modern ecologists and recreationist share this view. The region that includes the Township of Presque Isle, Wisconsin is an ecological landscape marvelously rich in surface waters. Aerial photography reveals a concentration of lakes and streams that is unique in North America. Presque Isle Township has eighty-four lakes. The Presque Isle area could as easily be termed a "waterscape" as a "landscape."



Descriptive parameters for Oxbow Lake are in Exhibit 3. It is a drainage lake of about 523 acres and maximum depth of 44 feet. The shoreline development index values for twenty-nine of

the Wilderness Waters Program lakes surveyed from 2007 to 2014 ranged from 1.2 to 4.2 (average = 2.1). Oxbow Lake has the highest shoreline development index in this range (4.2). The shoreline development index is a quantitative expression derived from the shape of the lake. It is defined as the ratio of the shoreline length to the length of the circumference of a circle of the same area as the lake. A perfectly round lake would have an index of 1. Increasing irregularity of shoreline development in the form of bays and projections of the shore is shown by numbers greater than 1. For example, fjord lakes with extremely irregularly shaped shorelines sometimes have SDI's exceeding 5. A higher shoreline development index indicates that a lake has relatively more productive littoral zone habitat.

Exhibit 3. Water Body Parameters					
Water Body Name	Oxbow				
County	Vilas				
Township/Range/Section	T43N-R06E-S1; T43N- R07E-S6; T44N-R06E- S36; T44N-R07E-S31				
Water Body Identification Code	2954800				
Lake Type	Drainage				
Surface Area (acres)	523				
Maximum Depth (feet)	44				
Maximum Length (miles)	1.5				
Maximum Width (miles)	1.25				
Shoreline Length (miles)	13.5				
Shoreline Development Index	4.2				
Total Number of Piers (2013 aerial)	123				
Number of Piers / Mile of Shoreline	9.1				
Total Number of Homes (2013 aerial)	128				
Number of Homes / Mile of Shoreline	9.5				

Oxbow Lake has one public access site. We observe a total of 123 piers on the shoreline of Oxbow Lake from a 2013 aerial photograph or about 9.1 piers per mile of shoreline. The riparian area is essentially undisturbed and consists of both upland and wetland areas (Exhibit 4).



## **CHAPTER 3**

## **Purpose and Goal Statements**

This plan approaches aquatic plant management with a healthy dose of humility. We do not always understand the causes of environmental phenomena or the effects of our actions to manage the environment. With that thought in mind, we have crafted a statement of purpose and goals for this plan:

Oxbow Lake has a native aquatic plant community that was documented by a point-intercept aquatic plant survey. This plant community is essential to, and part of, a high quality aquatic ecosystem that benefits the human community with its recreational and aesthetic features. The purpose of this aquatic plant management plan is to maintain the aquatic plant community in its present high quality state.

Supporting this purpose, the goals of this aquatic plant management plan are:

- (1) Monitor and protect the native aquatic plant community;
- (2) Prevent establishment of AIS and nuisance levels of native plants;
- (3) Promote and interpret APM efforts; and
- (4) Educate riparian owners and lake users on preventing AIS introduction, reducing nutrient inputs that potentially alter the plant community, and minimizing physical removal of native riparian and littoral zone plants.

The purpose and goals are the foundation for the aquatic plant management plan presented in this document. They inform the objectives and actions outlined in Chapter 5 and are the principal motivation of Oxbow Lake stewards.



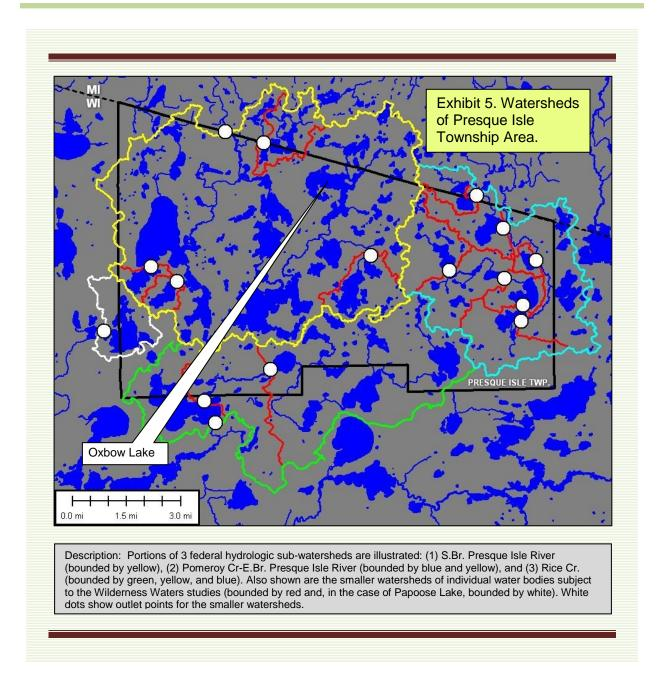
## **CHAPTER 4**

# **Information and Analysis**

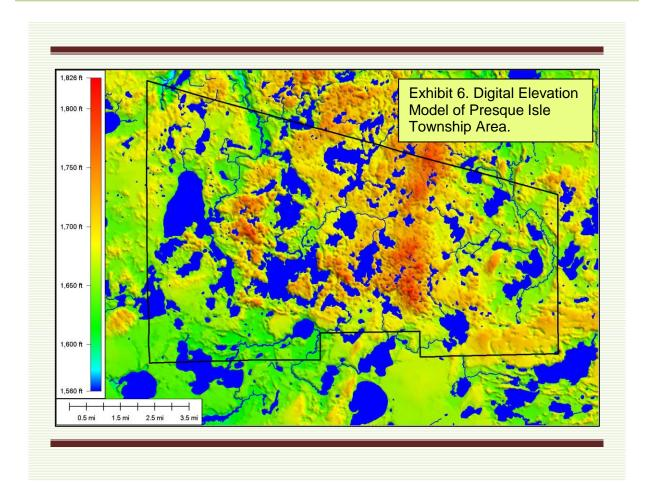
Our efforts in the Wilderness Waters Program have compiled information about historical and current conditions of the Oxbow Lake ecosystem and its surrounding watershed. Of particular importance to this aquatic plant management plan is the aquatic plant survey that was conducted using the *WDNR Protocol for Aquatic Plant Survey, Collecting, Mapping, Preserving, and Data Entry* (Hauxwell et al., 2010). The results of this comprehensive "point-intercept" survey along with relevant components of other information are presented in this chapter under nine respective subheadings: watershed, aquatic plant management history, aquatic plant community description, fish community, water quality and trophic status, water use, riparian area, wildlife, and stakeholders.

#### Part 1. Watershed

The Presque Isle Township waterscape sits on a large-scale watershed divide. Some of the water drains north through the Presque Isle River system and eventually enters Lake Superior. Some of the water drains into the Wisconsin River system to the Mississippi River and to the Gulf of Mexico. In fact there are two federal hydrologic sub-basins (designated by 8-digit HUC codes) that include Presque Isle Township. The Black-Presque Isle Rivers sub-basin (HUC#04020101) drains north to Lake Superior and the Flambeau River sub-basin (HUC#0705002) drains southwesterly to the Mississippi River. The Black-Presque Isle Rivers sub-basin contains two federal hydrologic sub-watersheds within Presque Isle Township: the South Branch Presque Isle River sub-watershed (HUC#040201010303) and the Pomeroy Creek-East Branch Presque Isle River sub-watershed (HUC#040201010301). The Flambeau River sub-basin contains one sub-watershed within Presque Isle Township: the Rice Creek sub-watershed (HUC#07050020103). Exhibit 5 illustrates these watersheds and the watersheds of the water bodies subject to the Wilderness Waters Program studies. Oxbow Lake is contained within the South Branch Presque Isle River sub-watershed (Exhibit 5).



The elevation in Presque Isle Township ranges from around 1,550 feet above sea level to 1,750 feet above sea level. A digital elevation model is provided as Exhibit 6 and shows the relative elevations for the area with orange areas of the landscape being the highest elevations and greens and blues being the lowest elevations.



The watershed (drainage basin) is all of the land and water areas that drain toward a particular river or lake. A water body is greatly influenced by its watershed. Watershed size, topography, geology, land use, soil fertility and erodibility, and vegetation are all factors that influence water quality. The Oxbow Lake watershed is about 5,925 acres. The type of land cover (for example, forest, grassland, row crops, or human development) is also an important variable in determining amounts and kinds of materials (like nutrients and sediment) that are carried off the land and into the water. Certain kinds of agriculture (tilled row crops) and urban areas (with their impervious surfaces) have a tendency to give up sediments and nutrients to runoff. In contrast, native vegetation (forests, wetlands, and grasslands), tend to slow runoff of water and nutrients, allowing the soil to absorb them. The cover types in Oxbow Lake's watershed are presented in Exhibit 7.

Exhibit 7. Cover Types and Soil Groups of the Oxbow Lake Watershed.								
Cover Type				Acres	Percent			
Agriculture				0	0			
Commercial				0	0			
Forest				3445.9	58.2			
Grass/Pasture				4.2	0.1			
High-density Residential				0	0			
Low-density Residential				336.6	5.7			
Water				2136.7	36.1			
Total				5923.4	100.0			
Soil Group	Acres	Percent	Hydrologic Soil Groups - Soils are classified by the Natural Resource Conservation Service into four Hydrologic Soil Groups* based on the soil's runoff potential. The four Hydrologic Soils Groups are A, B, C and D. Where A has the smallest runoff potential and D the greatest.					
А	893.5	15.1	Group A is sand, loamy sand or sandy loam types of soils. It has low runoff potential and high infiltration rates even when thoroughly wetted. They consist chiefly of deep, well to excessively drained sands or gravels and have a high rate of water transmission.					
В	2680.8	45.3	Group B is silt loam or loam. It has a moderate infiltration rate when thoroughly wetted and consists chiefly or moderately deep to deep, moderately well to well drained soils with moderately fine to moderately coarse textures.					
С	318.8	5.4	<b>Group C</b> soils are sandy clay loam. They have low infiltration rates when thoroughly wetted and consist chiefly of soils with a layer that impedes downward movement of water and soils with moderately fine to fine structure.					
D *(USDA	2030.2	34.3	Group D soils are clay loam, silty clay loam, sandy clay, silty clay or clay. This soil has the highest runoff potential. They have very low infiltration rates when thoroughly wetted and consist chiefly of clay soils with high swelling potential, soils with a permanent high water table, soils with a claypan or clay layer at or near the surface and shallow soils over nearly impervious material.					
*(USDA, Natural Resources Conservation Service, 1986)								

Forest and surface water comprise the largest components. Soil group B is most prevalent, followed by group D, while groups A and C make up around 20%. Soil group A has the highest infiltration capacity, and the lowest runoff potential. Conversely, soil group D has the lowest infiltration capacity, and the highest runoff potential. The watershed to lake area ratio is 11:1.

Water quality often decreases with an increasing ratio of watershed area to lake area. As the watershed to lake area increases there are more sources of runoff. In larger watersheds, runoff water can leach more minerals and nutrients and carry them to the lake. Runoff to a lake (such as after a rainstorm or snowmelt) differs greatly among land uses. Forest cover is the most protective as it exports much less soil (through erosion) and nutrients (such as phosphorus and nitrogen) to the lake than agricultural or urban land use.

#### Part 2. Aquatic Plant Management History

As far as we can determine, no systematic or large-scale plant management activity has taken place in Oxbow Lake. Over the years, no particular nuisance issues have demanded control action. In 2007, an aquatic plant survey was conducted on Oxbow Lake, and again in the summer of 2014. Findings from the 2007 and 2014 surveys are discussed in the next section (Part 3).

#### Part 3. Aquatic Plant Community Description

Why do lakes need aquatic plants? In many ways, they are underwater forests. Aquatic plants provide vertical and horizontal structure in the lake just like the many forms and variety of trees do in a forest. Imagine how diminished a forest's biodiversity becomes in the advent of a clear-cut. Similarly, a lake's biodiversity in large part depends on a diversity of plants.

Aquatic plants are beneficial in many ways. Areas with plants produce more food for fish (insect larvae, snails, and other invertebrates). Aquatic vegetation offers fish shelter and spawning habitat. Many submerged plants provide food for waterfowl and habitat for insects on which some waterfowl feed. Aquatic plants further benefit lakes by producing oxygen and absorbing nutrients (phosphorus and nitrogen) from runoff. Aquatic plants also protect shorelines and lake bottoms by dampening wave action and stabilizing sediments.

The distribution of plants within a lake is generally limited by light availability, which is, in turn, controlled by water clarity. Aquatic biologists often estimate the depth to which rooted aquatic plants can exist as about two times the average Secchi clarity depth. For example, if the average Secchi depth is eight feet then it is fairly accurate to estimate that rooted plants might exist in water as deep as sixteen feet. At depths greater than that (in our hypothetical example), light is insufficient for rooted plants to grow. In addition to available light, the type of substrate influences the distribution of rooted aquatic plants. Plants are more likely to be found in muddy or soft sediments containing organic matter, and less likely to occur where the substrate is sand, gravel, or rock. Finally, water chemistry influences which plants are found in a body of water.

Some species prefer alkaline lakes and some prefer more acidic lakes. The presence of nutrients like phosphorous and nitrogen also influence plant community composition.

As mentioned earlier, non-native invasive plant species can reach high densities and wide distribution within a lake. This diminishes the native plant community and the related habitat. At times, even a native plant species can reach nuisance levels with respect to certain kinds of human recreation. These cases may warrant some kind of plant management.

Aquatic plant surveys have been conducted on Oxbow Lake by aquatic plant specialists in 2007 and 2014. In each of these surveys, WDNR point-intercept protocol and methodology was followed. This formal survey assesses the plant species composition on a grid of several hundred points distributed evenly over the lake. Using latitude-longitude coordinates and a handheld GPS unit, scientists navigate to the points and use a rake mounted on a pole or rope to sample plants. Plants are identified, recorded and put into a dedicated spreadsheet for storage and data analysis. This systematic survey provides baseline data about the lake.

Because Oxbow Lake has been surveyed twice, we are able to identify differences in the plant community that have resulted over the course of the seven year interval. Changes in a lake environment might manifest as loss of species, change in species abundance or distribution, difference in the relative composition of various plant life forms (emergent, floating leaf, or submergent plants), and/or appearance of an AIS or change in its population size. Monitoring can track changes and provide valuable insight on which to base management decisions. In the remainder of this section (Part 3) we provide a report of the findings of the 2014 point-intercept aquatic plant survey, and provide a summary of the aquatic plant survey conducted in 2007. Supporting tables and figures for the aquatic plant surveys are provided in Appendix B. Table 3 provides a comparison of statistics from both survey years.

Species richness refers to the total number of species recorded. We recorded 37 species of aquatic plants. Of these, 29 were collected at sampling sites and the others were observed from the boat. Table 1 displays summary statistics for the survey. Table 2 provides a list of the species encountered, including common and scientific name along with summarizing statistics.<sup>2</sup> The number of species encountered at any given sample point ranged from 0 to 7 and 111 sample points were found to have aquatic vegetation present. The average number of species encountered at these vegetated sites was 1.77. The actual number of species encountered at each of the vegetated sites is graphically displayed on Figure 1. Plant density is estimated by a "rake

\_

<sup>&</sup>lt;sup>2</sup> If you are interested in learning more about the plant species found in the lake, visit the University of Wisconsin Steven Point Freckmann Herbarium website at: <a href="http://wisplants.uwsp.edu/">http://wisplants.uwsp.edu/</a> or obtain a copy of "Through the Looking Glass (A Field Guide to the Aquatic Plants in Wisconsin)."

fullness" metric (3 being the highest possible density). These densities (considering all species) are displayed for each sampling site on Figure 2.

The maximum depth of plant colonization is 12 feet (Table 1 and Figure 3). Rooted vegetation was found at 111 of the 337 sample sites with depth  $\leq$  the maximum depth of plant colonization (32.94% of sites). These sites are displayed as a black dot within a circle on Figure 4. This indicates that although availability of appropriate depth may limit the distribution of plants, it is not the only habitat factor involved. Substrate is another feature that influences plant distribution (e.g., soft substrate often harbors more plants than hard substrate). Figures 5 presents the substrates encountered during the aquatic plant survey (mud, sand, or rock).

Table 2 provides information about the frequency of occurrence of the plant species recorded in the lake. Several metrics are provided, including total number of sites in which each species was found and frequency of occurrence at sites ≤ the maximum depth of rooted vegetation. This frequency metric is standardized as a "relative frequency" (also shown in Table 2) by dividing the frequency of occurrence for a given species by the sum of frequency of occurrence for all plants and multiplying by 100 to form a percentage. The resulting relative frequencies for all species total 100%. The relative frequencies for the plant species collected with a rake are graphically displayed in descending order on Figure 6. This display shows that muskgrasses (*Chara* sp.) had the highest relative frequency followed by Berchtold's pondweed (*Potamogeton berchtoldii*). The lowest relative frequencies are at the far right of the graph. As examples of individual species distributions, we show the occurrences of a few of the most frequently and least frequently encountered plants in Figures 8-14.

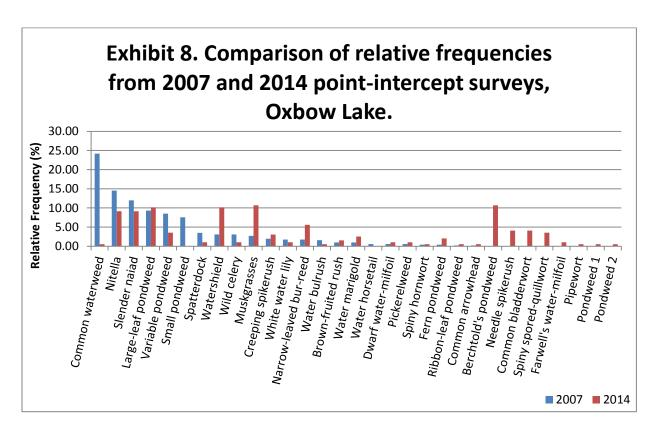
Species richness (total number of plants recorded at the lake) is a measure of species diversity, but it doesn't tell the whole story. As an example, consider the plant communities of two hypothetical ponds each with 1,000 individual plants representing ten plant species (in other words, richness is 10). In the first pond each of the ten species populations is comprised of 100 individuals. In the second pond, Species #1 has a population of 991 individuals and each of the other nine species is represented by one individual plant. Intuitively, we would say that first pond is more diverse because there is more "even" distribution of individual species. The "Simpson Diversity Index" takes into account both richness and evenness in estimating diversity. It is based on a plant's relative frequency in a lake. The closer the Simpson Diversity Index is to 1, the more diverse the plant community. The Simpson Diversity Index for Oxbow Lake aquatic plants is 0.93 (Table 1) which indicates a highly diverse aquatic plant community.

Another measure of floristic diversity and quality is the *Floristic Quality Index* (FQI). Floristic quality is an assessment metric designed to evaluate the closeness that the flora of an area is to that of undisturbed conditions (Nichols, 1999). Among other applications, it forms a standardized metric that can be used to compare the quality of different lakes (or different locations within a single lake) and monitor long-term changes in a lake's plant community (an indicator of lake health). The FQI for a lake is determined by using the average *coefficient of conservatism* times the square root of the number of native plant species present in the lake. Knowledgeable botanists have assigned to each native aquatic plant a *coefficient of conservatism* representing the probability that a plant is likely to occur in pristine environments (relatively unaltered from presettlement conditions). The coefficients range from 0 to 10, with 10 being assigned to those species most sensitive to disturbance. As more environmental disturbance occurs, the less conservative species become more prevalent.

Nichols (1999) analyzed aquatic plant community data from 554 Wisconsin Lakes to ascertain geographic (ecoregional) characteristics of the FQI metric. This is useful for considering how the Oxbow Lake FQI (37.0) compares to other lakes and regions. The statewide medians for number of species and FQI are 13 and 22.2, respectively. Oxbow Lake values are much higher than these values. With regard to the Presque Isle Township lakes, the minimum FQI value is 17.1 (Armour Lake), the maximum is 39.8 (Morton Lake), and the average FQI value is 29.5. Compared to other lakes in Presque Isle Township, Oxbow Lake's FQI is much higher than average (37.0). Nichols (1999) determined that there are four ecoregional-lake types groups in Wisconsin: (1) Northern Lakes and Forests lakes, (2) Northern Lakes and Forests flowages, (3) North Central Hardwoods and Southeastern Till Plain lakes and flowages, and (4) Driftless Area and Mississippi River Backwater lakes. Oxbow Lake is located in the Northern Lakes and Forests lakes group. Nichols (1999) found species numbers for the Northern Lakes and Forests lakes group had a median value of 13. Oxbow Lake data is much higher than that find. Finally, the Oxbow Lake FQI (37.0) is higher than the median value for the Northern Lakes and Forests lakes group (24.3). This analysis supports the contention that the Oxbow Lake plant community is healthy and diverse and indicative of an undisturbed environment. We observed no aquatic plants in Oxbow Lake that would be considered a nuisance-level population density/distribution. Spiny hornwort (Ceratophyllum echinatum) was observed at one site in Oxbow Lake. Spiny hornwort is considered a Special Concern species in Wisconsin.

Exhibit 8 displays the relative frequency of plants found in 2007 and 2014. In the 2007 aquatic plant survey an average 2.02 species were observed per site, while in 2014 an average

1.77 species were observed per site. The maximum depth of plants was 13 feet in 2007 and was 12 feet in 2014. In 2007, the frequency of occurrence of plants at sites shallower than the maximum depth of plants was 45.47%. This percentage is higher than that found in 2014 (32.94%). In 2007, common waterweed (*Elodea canadensis*) had the highest relative frequency followed by nitella (Nitella sp.). In 2014, muskgrasses and Berchtold's pondweed had the highest relative frequencies, after a dramatic drop of common waterweed (Exhibit 8). The Simpson Diversity Index, which takes into account both richness and evenness in estimating diversity, was 0.88 in 2007, meaning that the lake had a diverse aquatic plant community. In 2014, the SDI was high at 0.93. This increase could be explained by the fact that the plant community is not dominated by one species, but rather has a more even distribution. In 2007, the Floristic Quality Index was 33.5, which is much higher than state average, higher than the regional average, but lower than the FQI from the 2014 survey (37.0). One possible explanation of this slight increase could be due to the dramatic decrease of common waterweed which has a low coefficient of conservatism value, meaning it is least sensitive to disturbance (in other words common waterweed is able to thrive in disturbed habitats). This trend is worthy of monitoring with future aquatic plant surveys.



#### Part 4. Fish Community

It was beyond the scope of the current Wilderness Waters project to characterize the fish community and fish habitat of this water body. The WDNR Lake Pages website (<a href="http://dnr.wi.gov/lakes/lakepages/">http://dnr.wi.gov/lakes/lakepages/</a>) indicates that the bottom is comprised of 60% sand, 20% gravel, 15% rock, and 5% muck and that fish species present include musky, panfish, largemouth bass, smallmouth bass, northern pike and walleye.

#### Part 5. Water Quality and Trophic Status

Oxbow Lake is a 523 acre drainage lake with a maximum depth of 44 feet. Existing water quality information includes data was retrieved from the Wisconsin DNR SWIMS database between 1984 and 2012. Secchi disk measurements were collected by Citizen Lake Monitoring Network (CLMN) volunteers in 1996 and from 2004 to 2012. The water quality information is briefly summarized in this section, but more fully interpreted in Appendix C.

Temperature showed stratification in Oxbow Lake in the ice-free season. Average water clarity is considered "good." The trophic state is mesotrophic. Water quality would be classified as "very good" with respect to phosphorus concentrations. Chlorophyll *a*, nitrogen, hardness, conductivity, calcium, magnesium, sodium, and potassium are considered low. The pH of Oxbow Lake is neutral.

#### Part 6. Water Use

Oxbow Lake has one public access site, and is used by riparian owners and their guests for a variety of recreational activities. There is a small area of State of Wisconsin Land at the public boat access.

#### Part 7. Riparian Area

Part 1 (Watershed) describes the larger riparian area context of Oxbow Lake. The near shore riparian area can be appreciated by viewing Exhibits 2 and 4. Our review of 2013 aerial photography reveals 128 houses on the lake. These images give the impression that the lake is lightly developed with a fairly intact forested riparian zone that extends for hundreds of feet back from the lake. The forest is a mixture of coniferous and deciduous trees and shrubs. This intact riparian area provides numerous important functions and values to the lake. It effectively filters runoff to the lake. It provides excellent habitat for birds and mammals. Trees that fall into the

lake from the riparian zone contribute important habitat elements to the lake. Educating riparian owners as to the value of riparian areas is important to the maintenance of these critical areas.

#### Part 8. Wildlife

A study of wildlife was beyond the scope of the current study, but would be valuable to study and interpret in future iterations of the plan. This would be especially true of wetland and water oriented wildlife such as frogs, waterfowl, fish-eating birds, aquatic and semi-aquatic mammals, and invertebrate animals. In the future, it would be desirable to monitor indicator species of wildlife such as common loons, bald eagles, and osprey. Also of special importance would be monitoring the populations of aquatic invasive animal species that already exist in the lake (banded mystery snail) and monitoring for the presence of currently not present aquatic invasive wildlife species (for example, rusty crayfish, spiny water flea, or zebra mussel) and fish species (for example, rainbow smelt or common carp).

Oxbow Lake is currently designated as a *priority navigable water* (PNW) (WI Admin. Code, 2014). Priority Navigable Waters meet any of these standards: navigable waterways, or portions thereof, that are considered ORW/ERW or trout streams; lakes less than 50 acres in size; tributaries and rivers connecting to inland lakes containing naturally-reproducing lake sturgeon populations; waters with self-sustaining walleye populations in ceded territories; waters with self-sustaining musky populations; or perennial tributaries to trout streams (WI Admin. Code, 2014). Oxbow Lake is considered a PNW because it has self-sustaining musky and walleye populations.

#### Part 9. Stakeholders

At this juncture in the ongoing aquatic plant management planning process, the Town Lakes Committee has represented the Oxbow Lake stakeholders. Additional stakeholders and interested citizens are invited to participate as the plan is refined and updated in order to broaden input, build consensus, and encourage participation in stewardship. No contentious direct plant management actions (for example, harvesting or use of herbicides) are a component of the current plan.



## **CHAPTER 5**

# Recommendations, Actions, and Objectives

In this chapter we provide recommendations for specific objectives and associated actions to support the APM Plan's goals stated in Chapter 3 and re-stated here for convenient reference:

- (1) Monitor and protect the native aquatic plant community;
- (2) Prevent establishment of AIS and nuisance levels of native plants;
- (3) Promote and interpret APM efforts; and
- (4) Educate riparian owners and lake users on preventing AIS introduction, reducing nutrient inputs that potentially alter the plant community, and minimizing physical removal of native riparian and littoral zone plants.

Since Oxbow Lake is a healthy ecosystem, we could simply recommend an alternative of "no action." In other words, Oxbow Lake continues without any effort or intervention on part of lake stewards. Nevertheless, we consider the "no action" alternative imprudent. Many forces threaten the quality of the lake and Wilderness Waters Program and Town Lakes Committee feels a great responsibility to minimize the threats. We therefore outline in this section a set of actions and related management objectives that will actively engage lake stewards in the process of management.

The actions are presented in tabular form. Each "action" consists of a set of four statements: (1) a declarative "action" statement that specifies the action (2) a statement of the "objective" that the action serves, (3) a "monitoring" statement that specifies the party responsible for carrying out the action and maintaining data, and (4) a "status" statement that suggests a timeline/calendar and indicates status (not yet started, ongoing, or completed).

At this time, we recommend no direct manipulation of plant populations in Oxbow Lake. No aquatic invasive plant species are known to be present and no native plants exhibit nuisance population size or distribution.

#### Recommended Actions for the Oxbow Lake APM Plan

Action #1: Formally adopt the Aquatic Plant Management Plan.

*Objective:* To provide foundation for long-term native plant community conservation and stewardship and to be prepared for response to AIS introductions.

*Monitoring:* The Lake Association and Town Lakes Committee oversee activity and maintains the plan.

Status: Planned for 2015.

Action #2: Monitor water quality.

*Objective*: Continue with collection and analysis of water quality parameters to detect trends. Expand monitoring to include parameters for which little information exists (see Appendix C for individual parameters).

*Monitoring:* The Lake Association or Town Lakes Committee oversees activity and maintains data.

Status: Ongoing.

**Action #3:** Monitor the lake for aquatic invasive plant species.

*Objective*: To understand the lake's biotic community, provide for early detection of AIS and continue monitoring any existing populations of AIS.

*Monitoring:* The Lake Association or Town Lakes Committee oversees activity and maintains data.

Status: Ongoing.

**Action #4:** Monitor the lake for aquatic invasive animal species.

*Objective*: To understand the lake's biotic community, provide for early detection of AIS and continue monitoring any existing populations of AIS.

*Monitoring:* The Lake Association or Town Lakes Committee oversees activity and maintains data.

Status: Ongoing.

#### Recommended Actions for the Oxbow Lake APM Plan

**Action #5:** Form an Aquatic Invasive Species Rapid Response Team and interface with the Town Lakes Committee AIS Rapid Response Coordinator.

*Objective:* To be prepared for AIS discovery and efficient response.

*Monitoring:* The Lake Association and/or Town Lakes Committee coordinate activity.

Status: Planned for 2015.

**Action #6:** Conduct quantitative plant survey every five years using WDNR Point-Intercept Methodology.

*Objective:* To watch for changes in native species diversity, floristic quality, plant abundance, and plant distribution and to check for the occurrence of non-native, invasive plant species and the presence of rare plants.

*Monitoring:* Town Lakes Committee (Wilderness Waters Program) oversees and maintains data; copies to WDNR.

*Status:* Anticipated in 2019.

**Action #7:** Update the APM plan approximately every five years or as needed to reflect new plant information from plant surveys and monitoring.

*Objective:* To have current information and management science included in the plan.

*Monitoring:* Lake Association and/or Town Lakes Committee (Wilderness Waters Program) oversees and maintains data; copies to WDNR.

Status: Ongoing.

**Action #8:** Develop a Citizen Lake Monitoring Network to monitor for invasive species and develop strategies including education and monitoring activities (see http://www.uwsp.edu/cnr/uwexlakes/clmn for additional ideas).

*Objective:* To create a trained volunteer corps to monitor aquatic invasive species and to educate recreational users regarding AIS.

*Monitoring:* The Lake Association oversees activity and reports instances of possible introductions of AIS.

*Status:* Anticipated to begin in 2015.

#### Recommended Actions for the Oxbow Lake APM Plan

**Action #9:** Become familiar with and recognize the water quality and habitat values of ordinances and requirements on boating, septic, and property development.

Objective: To protect native aquatic plants, water quality, and riparian habitat.

Monitoring: Lake residents and other stakeholders.

Status: Ongoing.

**Action #10:** Promote adherence to, and enforcement of, the Town of Presque Isle's 200 foot no-wake ordinances (from shoreline and islands).

*Objective:* To minimize recreational impacts on the aquatic plant community and shoreline habitats, and promote safe boating.

*Monitoring:* Town Lakes Committee oversees activity and assesses effectiveness.

Status: Ongoing.

**Action #11:** Create an education plan for the property owners and other stakeholders that will address issues concerning aquatic and riparian plant communities.

Objective: To educate stakeholders about issues and topics that affect the lake's aquatic and riparian plant communities, including topics such as: (1) the importance of the aquatic plant community; (2) no or minimal mechanical removal of plants along the shoreline is desirable and that any plant removal should conform to Wisconsin regulations; (3) the value of a natural shoreline in protecting the aquatic plant community and lake health; (4) nutrient sources to the lake and the role excess nutrients play in degradation of the aquatic plant community; (5) the importance of reducing or eliminating use of fertilizers on lake front property; (6) the importance of minimizing transfer of AIS to the lake by having dedicated watercraft and cleaning boats that visit the lake.

*Monitoring:* Town Lakes Committee oversee(s) activity and assesses effectiveness.

*Status:* Anticipated to begin in 2015.

*Action #12:* Monitor the lake watershed for purple loosestrife.

*Objective:* Identify purple loosestrife populations before they reach large size.

*Monitoring:* The Lake Association and/or Town Lakes Committee oversees activity.

**Status:** Anticipated in 2015.

## **CHAPTER 6**

## **Contingency Plan for AIS**

Unfortunately, sources of aquatic invasive plants and other AIS are numerous in Wisconsin. Some infested lakes are quite close to Presque Isle Township. There is an increasing likelihood of accidental introduction of AIS to Presque Isle Township Lakes through conveyance of life stages by boats, trailers, and other vectors. It is important for the Town Lakes Committee and other lake stewards to be prepared for the contingency of aquatic invasive plant species colonization in a Presque Isle Township water body.

For riparian owners and users of a lake ecosystem, the discovery of AIS invokes a sense of tragedy that elicits an immediate desire to "fix the problem." Although strong emotions may be evoked by such a discovery, a deliberate and systematic approach is required to appropriately and effectively address the situation. An aquatic plant management plan (one including a contingency plan for AIS) is the best tool by which the process can be navigated. In fact the APM plan is a requirement in Wisconsin for some kinds of aquatic plant management actions. One of the actions outlined in the previous chapter was to establish an Aquatic Invasive Species Rapid Response Team. This team and its coordinator are integral to the management process. It is important for this team to be multi-dimensional (or at least have quick access to the expertise that may be required). AIS invade not just a single lake, but an entire region since the new infestation is an outpost from which the AIS can more easily colonize other nearby water bodies. For this reason it is strategic for the Rapid Response Team to include representation from regional stakeholders.

Exhibit 9 provides a flowchart outlining an appropriate rapid response to the suspected discovery of an aquatic invasive plant species. The response will be most efficient if an AIS Rapid Response Team has already been established and is familiar with the contingency plan. In the remainder of this chapter we further describe the approach.

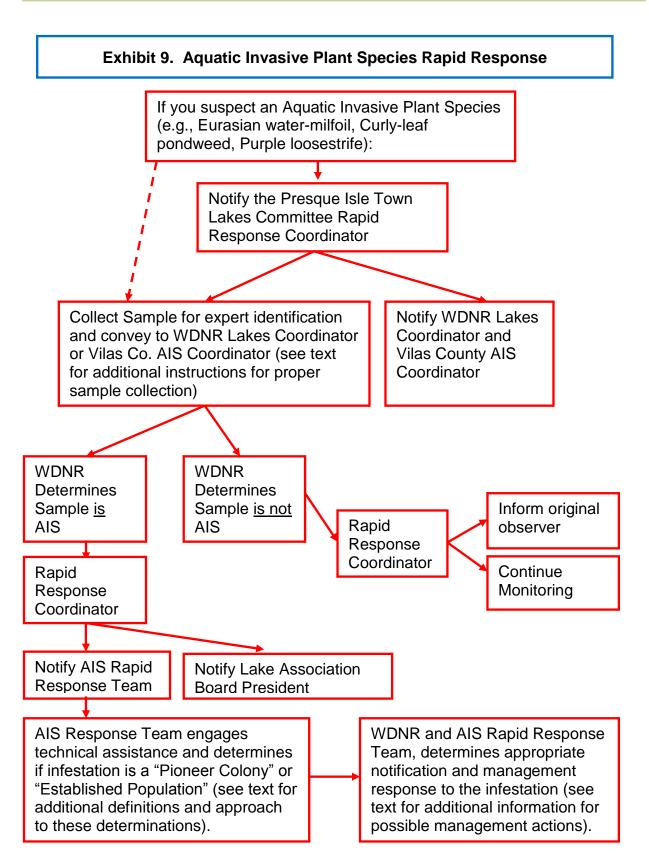
When a suspect aquatic invasive plant species is found, either the original observer or a member of the Rapid Response Team (likely the coordinator) should collect an entire plant specimen including roots, stems, and flowers (if present). The sample should be placed in a sealable bag with a small amount of water to keep it moist. Place a label in the bag written in pencil with date, time, collector's name, lake name, location, town, and county. Attach a lake

map to the bag that has the location of the suspect AIS marked and GPS coordinates recorded (if GPS is available). The sample should be placed on ice in a cooler or in a refrigerator. Deliver the sample to the WDNR Water Resource Management Specialist (Kevin Gauthier in Woodruff), the Vilas County AIS Coordinator (Cathy Higley) or the WDNR Lakes Coordinator as soon as possible (at least within three days). The WDNR or their botanical expert(s) will determine the species and confirm whether or not it is an aquatic invasive plant species.

If the suspect specimen is determined to be an invasive plant species, the next step is to determine the extent and density of the population since the management response will vary accordingly. The Rapid Response Team should conduct (or have its consultant conduct) a survey to define the colony's perimeter and estimate density. If less than five acres (or <5% of the lake surface area), it is designated a "Pioneer Colony." If greater than five acres (or >5% of the lake surface area) then it is designated an "Established Population." Once the infestation is characterized, "at risk" areas should also be determined and marked on a map. For example, nearby boat landing sites and areas of high boat traffic should be indicated.

When "pioneer" or "established" status has been determined, the WDNR Lakes Coordinator should be consulted in order to determine appropriate notifications and management responses to the infestation. Determining whether hand-pulling or chemical treatment will be used is an important and early decision. Necessary notifications of landowners, governmental officials, and recreationists (at boat landings) will be determined. Whether the population's perimeter needs to be marked with buoys will be decided by the WDNR. Funding sources will be identified and consultants and contractors will be contacted where necessary. The WDNR will determine if a further baseline plant survey is required (depending on type of treatment). A post treatment monitoring plan will be discussed and established to determine the efficacy of the selected treatment.

Once the Rapid Response Team is organized, one of its first tasks is to develop a list of contacts and associated contact information (phone numbers and email addresses). At a minimum, this contact list should include: the Rapid Response Coordinator, members of the Rapid Response Team, County AIS Coordinator, WDNR Lakes Management Coordinator, Lake Association Presidents (or other points of contact), local WDNR warden, local government official(s), other experts, chemical treatment contractors, and consultant(s).





# Appendix A Literature Cited

# Page left intentionally blank



#### LITERATURE CITED

- Hauxwell, J., S. Knight, K. Wagner, A. Mikulyuk, M. Nault, M. Porzky and S. Chase. 2010. Recommended baseline monitoring of aquatic plants in Wisconsin: sampling design, field and laboratory procedures, data entry and analysis, and applications. Wisconsin Department of Natural Resources Bureau of Science Services, PUB-SS-1068 2010. Madison, WI.
- Nichols, Stanley A. 1999. Floristic Quality Assessment of Wisconsin Lake Plant Communities with Example Applications. Journal of Lake and Reservoir Management 15(2): 133-141.
- Premo, Dean, Angie Stine, Caitlin Clarke and Kent Premo. 2015. *The Wilderness Waters Adaptive Management Plan (Presque Isle Township, Vilas County, Wisconsin) The Wilderness Waters Program.* White Water Associates, Inc.
- US Department of Agriculture, Natural Resources Conservation Service. June 1986. *Urban Hydrology for Small Watersheds*. Technical Release–55.
- Walters, C. 1986. *Objectives, constraints, and problem bounding*. In W.M. Getz, ed., Adaptive Management of Renewable Resources. Macmillan Publishing Company. New York, NY. p. 13+.
- Wisconsin Administrative Code NR-01-05, 06, 07. Revised 2014. *Designated Waters*. Retrieved 2015. <a href="https://docs.legis.wisconsin.gov/code/admin">https://docs.legis.wisconsin.gov/code/admin</a> code/nr/001/1/05>

# Page left intentionally blank



### **Appendix B**

### **Aquatic Plant Survey Tables and Figures**

#### **Table of Contents**

- Table 1. Summary statistics for point-intercept aquatic plant survey
- Table 2. Plant species and distribution statistics
- Table 3. Comparison of summary statistics, 2007 and 2014
- Figure 1. Number of plant species recorded at sample sites
- Figure 2. Rake fullness ratings for sample sites
- Figure 3. Maximum depth of plant colonization
- Figure 4. Sampling sites less than or equal to maximum depth of rooted vegetation
- Figure 5. Substrate encountered at point-intercept plant sampling sites
- Figure 6. Aquatic plant occurrences for 2014 point-intercept survey data
- Figure 7. Point-intercept plant sampling sites with emergent and floating aquatic plants
- Figure 8-14. Distribution of plant species

# Page left intentionally blank



Table 1. Summary statistics for the 2014 point-intercept aquatic plant surveys for Oxbow Lake.

Summary Statistic	Value	Notes
Total number of sites on grid	843	Total number of sites on the original grid (not necessarily visited)
Total number of sites visited	584	Total number of sites where the boat stopped, even if much too deep to have plants.
Total number of sites with vegetation	111	Total number of sites where at least one plant was found
Total number of sites shallower than maximum depth of plants	337	Number of sites where depth was less than or equal to the maximum depth where plants were found. This value is used for Frequency of occurrence at sites shallower than maximum depth of plants.
Frequency of occurrence at sites shallower than maximum depth of plants	32.94	Number of times a species was seen divided by the total number of sites shallower than maximum depth of plants.
Simpson Diversity Index	0.93	A nonparametric estimator of community heterogeneity. It is based on Relative Frequency and thus is not sensitive to whether all sampled sites (including non-vegetated sites) are included. The closer the Simpson Diversity Index is to 1, the more diverse the community.
Maximum depth of plants (ft.)	12.00	The depth of the deepest site sampled at which vegetation was present.
Number of sites sampled with rake on rope	20	
Number of sites sampled with rake on pole	391	
Average number of all species per site (shallower than max depth)	0.58	
Average number of all species per site (vegetated sites only)	1.77	
Average number of native species per site (shallower than max depth)	0.58	Total number of species collected. Does not include visual sightings.
Average number of native species per site (vegetated sites only)	1.77	Total number of species collected including visual sightings.
Species Richness	29	
Species Richness (including visuals)	37	
Floristic Quality Index (FQI)	37.0	

Table 2. Plant species recorded and distribution statistics for the 2014 Oxbow Lake aquatic plant survey<sup>1</sup>.

		Creamon of	Fraguency of				
Common name	Scientific name	Frequency of occurrence at sites less than or equal to maximum depth of plants	Frequency of occurrence within vegetated areas (%)	Relative Frequency (%)	Number of sites where species found	Number of sites where species found (including visuals)	Average Rake Fullness
Muskgrasses	Chara sp.	6.23	18.92	10.66	21	21	1.19
Berchtold's pondweed	Potamogeton berchtoldii	6.23	18.92	10.66	21	22	1.00
Watershield	Brasenia schreberi	5.93	18.02	10.15	20	45	1.00
Large-leaf pondweed	Potamogeton amplifolius	5.93	18.02	10.15	20	32	1.00
Slender naiad	Najas flexilis	5.34	16.22	9.14	18	18	1.00
Nitella	Nitella sp.	5.34	16.22	9.14	18	18	1.00
Narrow-leaved bur-reed	Sparganium angustifolium	3.26	9.91	5.58	11	23	1.09
Needle spikerush	Eleocharis acicularis	2.37	7.21	4.06	8	9	1.00
Common bladderwort	Utricularia vulgaris	2.37	7.21	4.06	8	8	1.13
Spiny-spored quillwort	Isoetes echinospora	2.08	6.31	3.55	7	7	1.00
Variable pondweed	Potamogeton gramineus	2.08	6.31	3.55	7	11	1.00
Creeping spikerush	Eleocharis palustris	1.78	5.41	3.05	6	43	1.00
Water marigold	Bidens beckii	1.48	4.50	2.54	5	5	1.00
Fern pondweed	Potamogeton robbinsii	1.19	3.60	2.03	4	4	1.00
Brown-fruited rush	Juncus pelocarpus f. submersus	0.89	2.70	1.52	3	3	1.00
Farwell's water-milfoil	Myriophyllum farwellii	0.59	1.80	1.02	2	2	1.00
Dwarf water-milfoil	Myriophyllum tenellum	0.59	1.80	1.02	2	2	1.00
Spatterdock	Nuphar variegata	0.59	1.80	1.02	2	26	1.00
White water lily	Nymphaea odorata	0.59	1.80	1.02	2	15	1.00
Pickerelweed	Pontederia cordata	0.59	1.80	1.02	2	17	1.00
Wild celery	Vallisneria americana	0.59	1.80	1.02	2	2	1.00
Spiny hornwort	Ceratophyllum echinatum	0.30	0.90	0.51	1	1	1.00
Common waterweed	Elodea canadensis	0.30	0.90	0.51	1	1	1.00
Pipewort	Eriocaulon aquaticum	0.30	0.90	0.51	1	1	1.00

Frequency of occurrence within vegetated areas (%): Number of times a species was seen in a vegetated area divided by the total number of vegetated sites.

-

<sup>&</sup>lt;sup>1</sup> Specimens of each species were collected, pressed and identification was confirmed by Dr. Robert Freckmann, University of Wisconsin-Stevens Point, on 9/11/2014.

Table 2. Continued.

Common name	Scientific name	Frequency of occurrence at sites less than or equal to maximum depth of plants	Frequency of occurrence within vegetated areas (%)	Relative Frequency (%)	Number of sites where species found	Number of sites where species found (including visuals)	Average Rake Fullness
Ribbon-leaf pondweed	Potamogeton epihydrus	0.30	0.90	0.51	1	2	1.00
Common arrowhead	Sagittaria latifolia	0.30	0.90	0.51	1	3	1.00
Water bulrush	Schoenoplectus subterminalis	0.30	0.90	0.51	1	1	1.00
Pondweed 1	Potamogeton sp. 1	0.30	0.90	0.51	1	1	1.00
Pondweed 2	Potamogeton sp. 2	0.30	0.90	0.51	1	1	1.00
Three-way sedge	Dulichium arundinaceum				Visual	17	
Water horsetail	Equisetum fluviatile				Visual	9	
Northwest Territory sedge	Carex utriculata				Visual	6	
Woolgrass	Scirpus cyperinus				Visual	4	
Northern manna grass	Glyceria borealis				Visual	2	
Bottle brush sedge	Carex comosa				Visual	1	
Softstem bulrush	Schoenoplectus tabernaemontani				Visual	1	
Wooly-fruit sedge	Carex lasiocarpa				Visual	1	
Broad-leaved cattail	Typha latifolia				Boat survey		
Blue flag iris	Iris versicolor				Boat survey		
Small duckweed	Lemna minor				Boat survey		
Large duckweed	Spirodela polyrhiza				Boat survey		
Common reed	Phragmites sp.				Boat survey		

Frequency of occurrence within vegetated areas (%): Number of times a species was seen in a vegetated area divided by the total number of vegetated sites.

Spiny hornwort (Ceratophyllum echinatum) is considered a Special Concern species in Wisconsin.

Table 3. Comparison of summary statistics for 2007 and 2014 point-intercept aquatic plant surveys in Oxbow Lake.

Summary Statistic	2007	2014
Total number of sites on grid	843	843
Total number of sites visited		584
Total number of sites with vegetation		111
Total number of sites shallower than maximum depth of plants		337
Frequency of occurrence at sites shallower than maximum depth of plants	45.47	32.94
Simpson Diversity Index	0.88	0.93
Maximum depth of plants (ft.)	13.0	12.0
Number of sites sampled with rake on rope		20
Number of sites sampled with rake on pole		391
Average number of all species per site (shallower than max depth)	0.92	0.58
Average number of all species per site (vegetated sites only)	2.02	1.77
Average number of native species per site (shallower than max depth)	0.92	0.58
Average number of native species per site (vegetated sites only)	2.02	1.77
Species Richness	23	29
Species Richness (including visuals)		37
Floristic Quality Index (FQI)	33.5	37.0

Figure 1. Number of plant species recorded at Oxbow Lake sample sites (2014).





Figure 2. Rake fullness ratings for Oxbow Lake sample sites (2014).





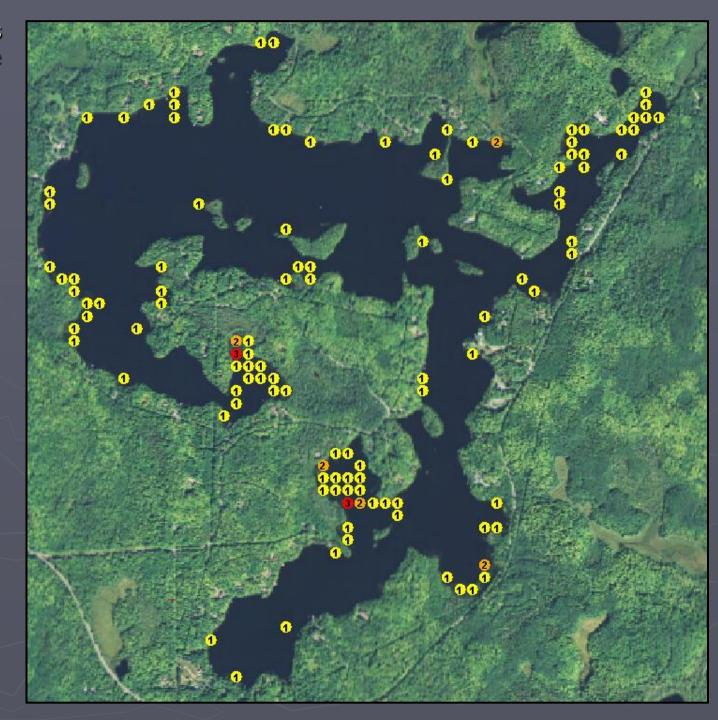


Figure 3. Maximum Depth of Plant Colonization in Oxbow Lake, 2014.

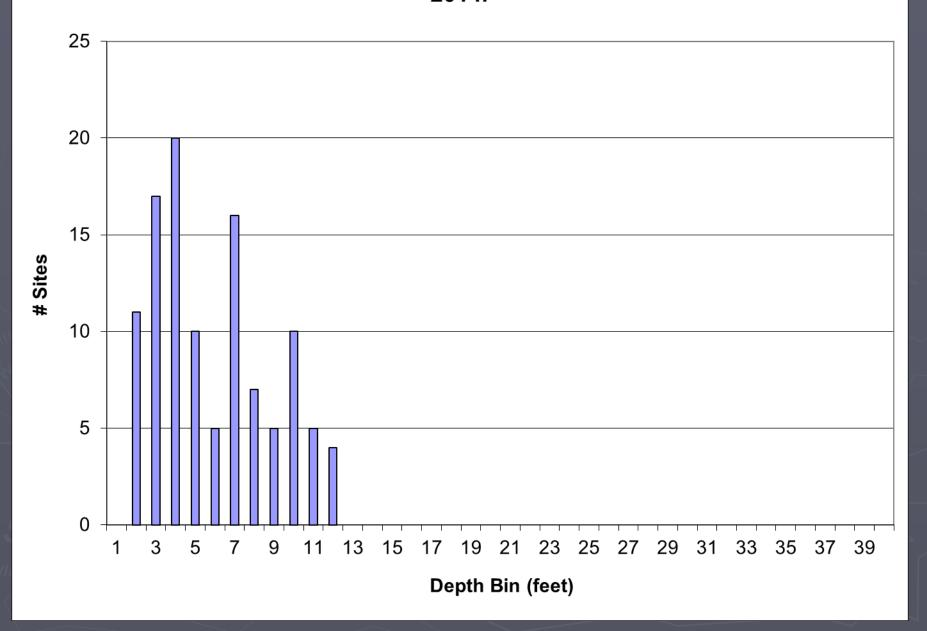


Figure 4. Oxbow Lake sampling sites less than or equal to maximum depth of rooted vegetation (2014).



Site less than or equal to maximum depth of plant colonization (MDC).

Plant find(s) at site less than or equal to MDC.



Figure 5. Oxbow Lake substrate encountered at point-intercept plant sampling sites (2014).





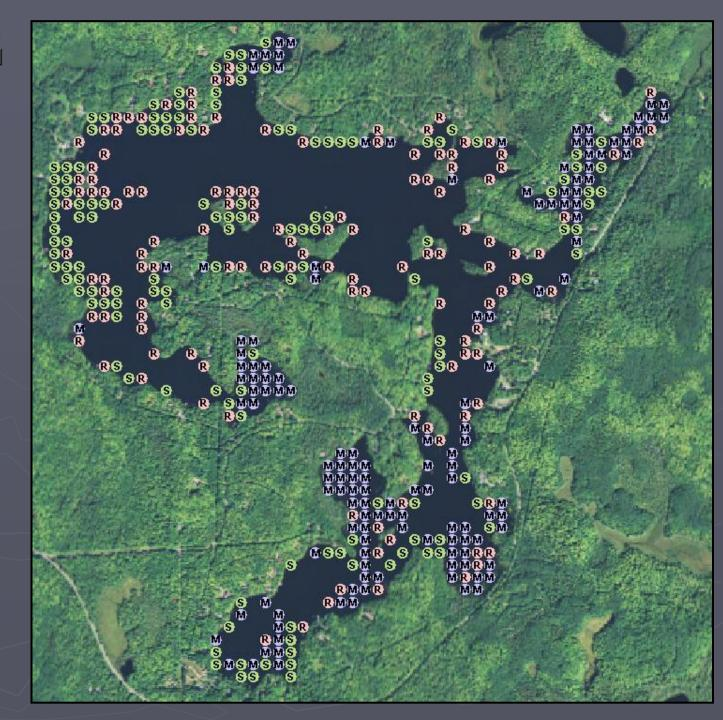


Figure 6. Oxbow Lake aquatic plant occurrences for 2014 point-intercept survey data.

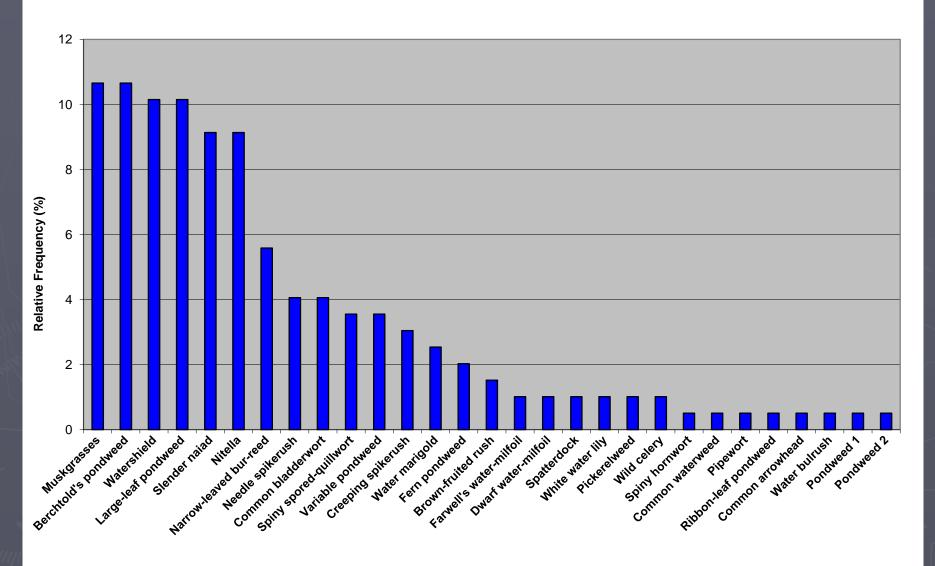


Figure 7. Oxbow Lake point-intercept plant sampling sites with emergent and floating aquatic plants (2014).







Figure 8. Distribution of plant species, Oxbow Lake (2014).



× Non-navigable

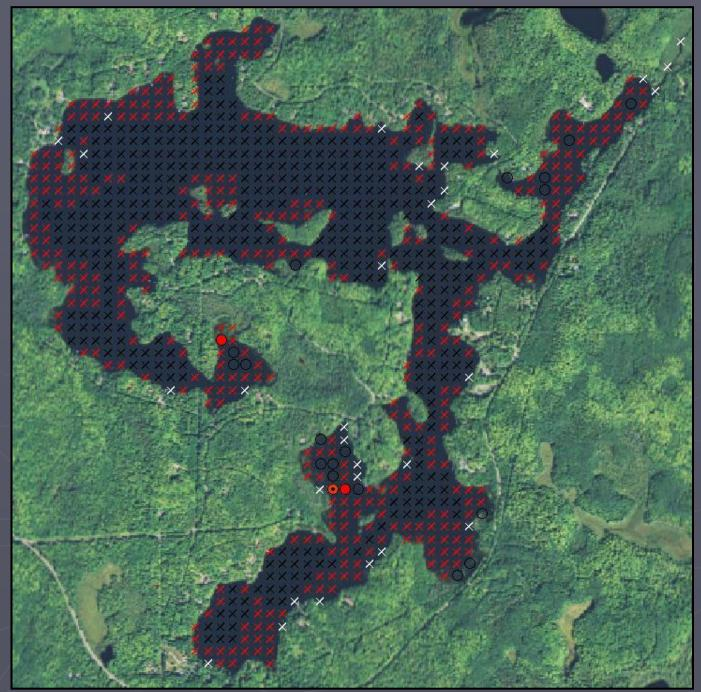


Figure 9. Distribution of plant species, Oxbow Lake (2014).

### Potamogeton berchtoldii, Berchtold's pondweed 1 (rake fullness)

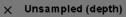




Visual



Not found



× Non-navigable

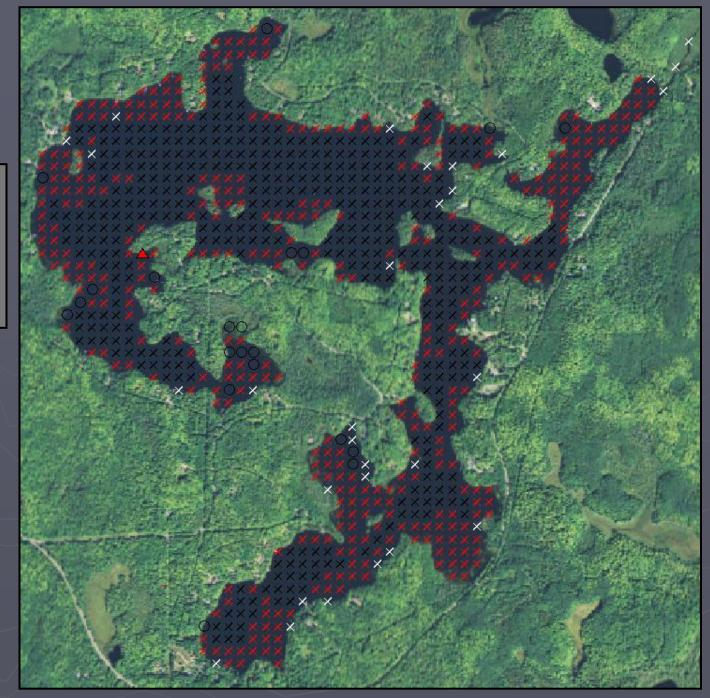




Figure 10. Distribution of plant species, Oxbow Lake (2014).

# *Brasenia schreberi,*Watershield

- 1 (rake fullness)
- 2
- -•) 3
- ▲ Visual
- × Not found
- × Unsampled (depth)
- × Non-navigable





Figure 11. Distribution of plant species, Oxbow Lake (2014).

#### Potamogeton amplifolius, Large-leaf pondweed

- 1 (rake fullness)
- 0 2
- 3
- ▲ Visual
- Not found
- × Unsampled (depth)
- × Non-navigable

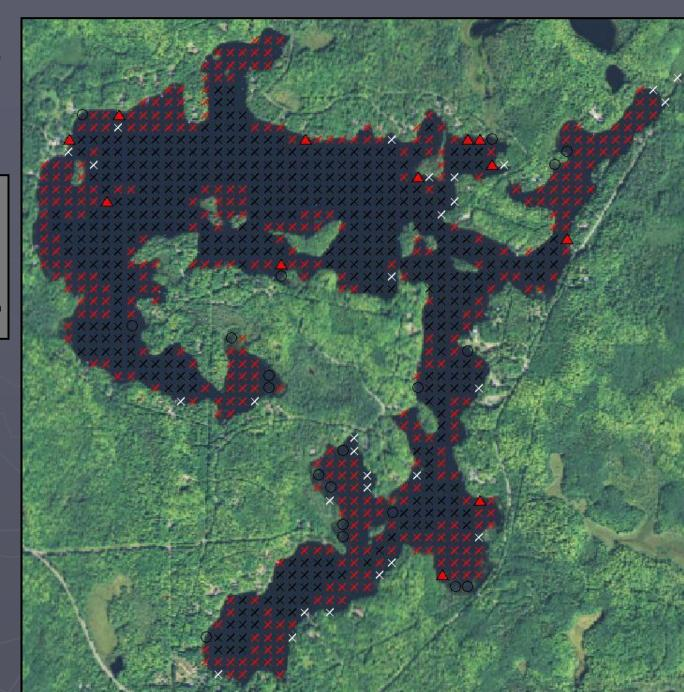




Figure 12. Distribution of plant species, Oxbow Lake (2014).

#### Ceratophyllum echinatum, Spiny hornwort

- 1 (rake fullness)
- 9 2
- 3
- v
- Visual
- × Not found
- × Unsampled (depth)
- × Non-navigable





Figure 13. Distribution of plant species, Oxbow Lake (2014).

# *Sagittaria latifolia,* Common arrowhead

- O 1 (rake fullness)

- Visual Not found
- Unsampled (depth)
- Non-navigable

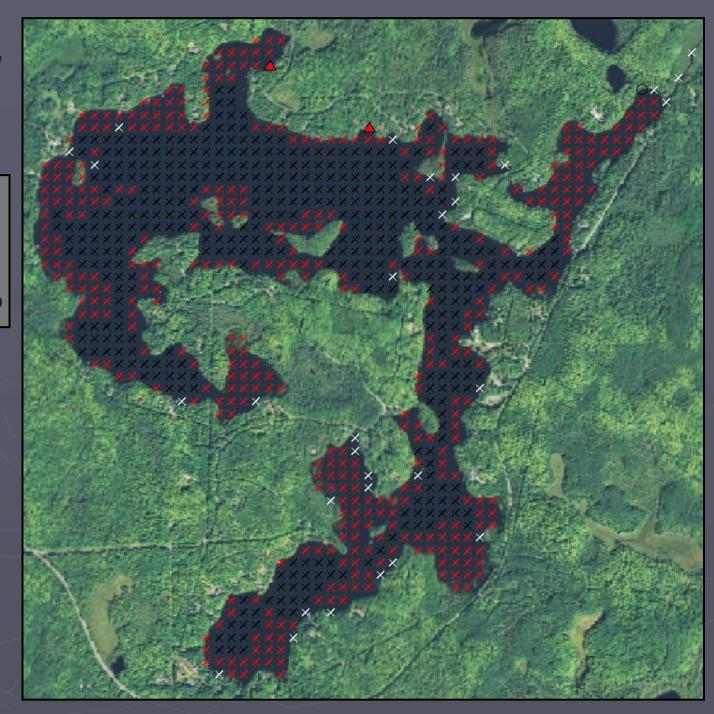
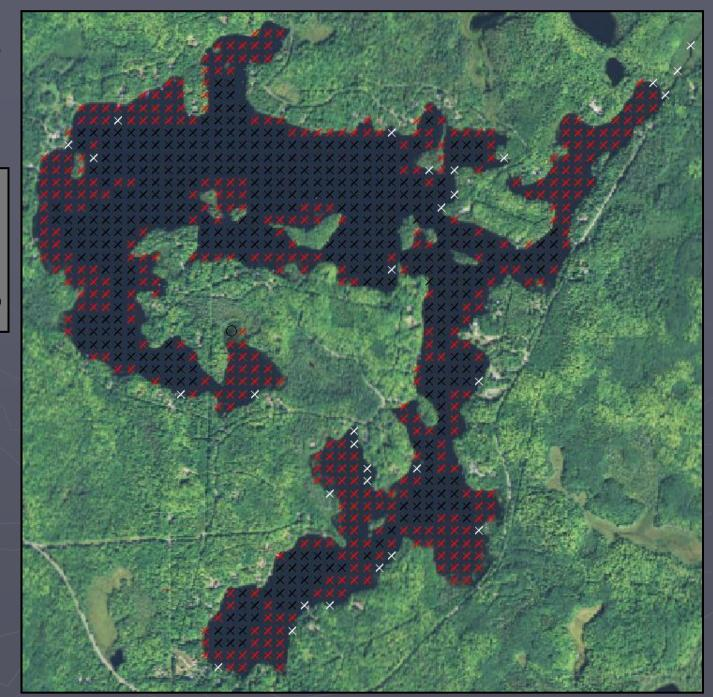




Figure 14. Distribution of plant species, Oxbow Lake (2014).

#### Schoenoplectus subterminalis, Water bulrush

- 1 (rake fullness)
- 9 2
- <u>~</u> 3
- **9** 3
- Visual
- × Not found
- × Unsampled (depth)
- × Non-navigable





### Appendix C

### **Review of Lake Water Quality**

### **Table of Contents**

Introduction	1
Comparison of Oxbow Lake with other datasets	1
Temperature	1
Dissolved Oxygen	3
Water Clarity	4
Turbidity	5
Water Color	5
Water Level	6
User Perceptions	7
Chlorophyll a	8
Phosphorus	8
Trophic State	9
Nitrogen	. 11
Chloride	.11
Sulfate	.12
Conductivity	.12
pH	.12
Alkalinity	.13
Hardness	13
Calcium and Magnesium Hardness	13
Sodium and Potassium	14
Dissolved Organic Carbon	14
Silica	.14
Aluminum	14
Iron	15
Manganese	15
Sediment	.15
Total Suspended Solids	15
Aquatic Invasive Species	.15
Resources	.17

# Page left intentionally blank



Prepared by Angie Stine, B.S., and Caitlin Clarke, B.S., White Water Associates, Inc.

#### Introduction

Oxbow Lake is located in Vilas County, Wisconsin. It is a 523 acre drainage lake with a maximum depth of 44 feet. The Waterbody Identification Code (WBIC) is 2954800. The purpose of this study is to develop baseline data. Our goal is to collect existing water quality data to give us a starting point, and continue to monitor Oxbow Lake for a comparison of environmental and human changes. Water quality data was retrieved from the Wisconsin DNR SWIMS database between 1984 and 2012. On August 29, 2007 a Dissolved Organic Carbon (DOC) Assessment was conducted by remote sensing technology. Secchi disk measurements were collected by Citizen Lake Monitoring Network (CLMN) volunteers in 1996 and from 2004 to 2012. Chlorophyll *a* was collected in 1984, 1985, 2007, and from 2009 to 2012. Total phosphorus was collected in 1985, 1992, 2007, and from 2009 to 2012 by CLMN volunteers.

#### **Comparison of Oxbow Lake with other datasets**

Lillie and Mason's *Limnological Characteristics of Wisconsin Lakes* (1983) is a great source to compare lakes within our region to a subset of lakes that have been sampled in Wisconsin. Wisconsin is divided into five regions of sampling lakes. Vilas County lakes are in the Northeast Region (Figure 1) and were among 243 lakes randomly selected and analyzed for water quality.

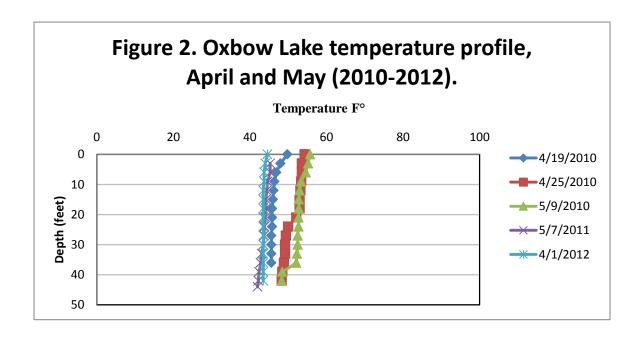


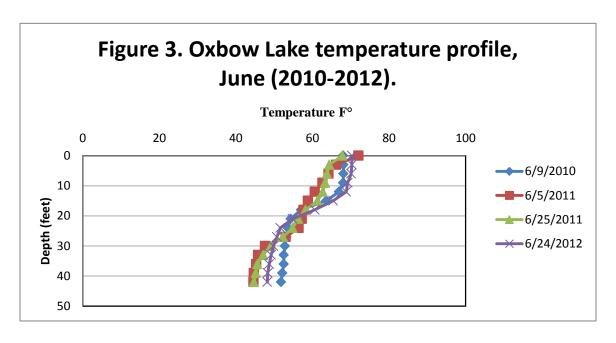
Figure 1. Wisconsin regions in terms of water quality.

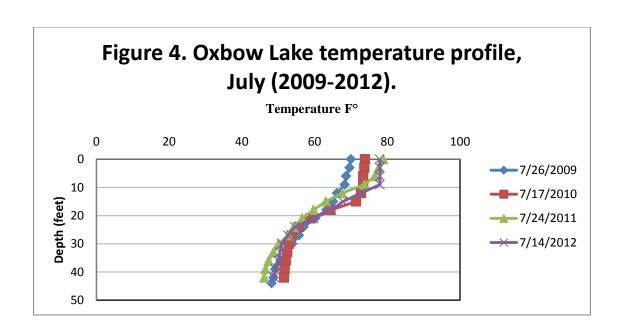
#### **Temperature**

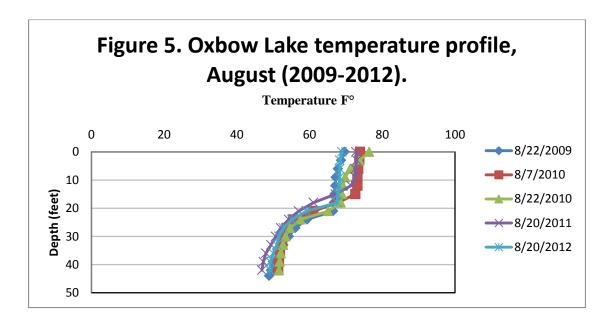
Measuring the temperature of a lake at different depths will determine the influence it has on the physical, biological, and chemical aspects of the lake. Lake water temperature influences the rate of decomposition, nutrient recycling, lake stratification, and dissolved oxygen (D.O.) concentration. Temperature can also

affect the distribution of fish species throughout a lake. Figure 2 indicates the changes in water temperature from April to May in 2010, 2011 and 2012. In June, the temperatures began to stratify around 12 feet (Figure 3). The July temperature levels show stratification beginning at 15 to 18 feet (Figure 4). In August the thermocline started at 18 to 22 feet (Figure 5). For more information about the influence of lake stratification on a lake's water quality and biota, please refer to *Understanding Lake Data* (Shaw et al., 2004).









#### **Dissolved Oxygen**

The dissolved oxygen (D.O.) content of lake water is vital in determining presence of fish species and other aquatic organisms. Dissolved oxygen also has a strong influence on the chemical and physical conditions of a lake. The amount of dissolved oxygen is dependent on the water temperature, atmospheric pressure, and biological activity. Oxygen levels are increased by aquatic plant photosynthesis, but reduced by respiration of plants, decomposer organisms, fish, and invertebrates. The amount of dissolved oxygen available in a lake, particularly in the deeper parts of a lake, is critical to overall health. On October 15, 1985 D.O. was 9.4 mg/L at 3 feet. Oxbow Lake would benefit having a D.O. profile conducted monthly during the ice-free season to see when and at what depth the lake stratifies and to see the amount of dissolved oxygen at various depths.

#### **Water Clarity**

Water clarity has two main components: turbidity (suspended materials such as algae and silt) and true color (materials dissolved in the water) (Shaw et al., 2004). Water clarity gives an indication of the overall water quality in a lake. Water clarity is typically measured using a Secchi disk (black and white disk) that is lowered into the water column on a tether. In simple terms, the depth at which the disk is no longer visible is recorded as the Secchi depth.

Figure 6 shows the July and August mean Secchi depths from 1996 to 2012. The shallowest mean Secchi depth was 5.5 feet in 1996, and the deepest mean depth was at 11.1 feet in 2007 (Figure 7). According to Table 1, the 2012 mean Secchi depth classifies Oxbow Lake as "good" with respect to water clarity.

Figure 6. Oxbow Lake Secchi depth averages (July and August only).

Past secchi averages in feet (July and August only).

(WDNR, 2014)

Figure 7. Oxbow Lake's July and August Secchi Data: Mean, Min, Max, and Secchi Count (1986-2012).

Year	Secchi Mean	Secchi Min	Secchi Max	Secchi Count
1996	5.5	5.5	5.5	1
2006	9.7	8	10.5	3
2007	11.1	9.25	12.75	3
2008	8.2	7.75	8.75	5
2009	9.9	9.25	10.5	2
2010	8.2	8	8.25	3
2011	8	8	8	2
2012	8.6	8.5	8.75	2

(WDNR, 2014)

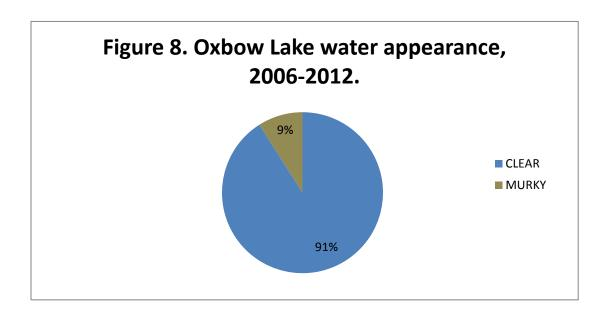
Table 1. Water clarity index (Shaw et al., 2004).

later clarity	Secchi depth (ft.)
Very poor	3
Poor	5
Fair	7
Good	10
Very good	20
Excellent	32

#### **Turbidity**

Turbidity is another measure of water clarity, but is caused by suspended particulate matter rather than dissolved organic compounds (Shaw et al., 2004). Particles suspended in the water dissipate light and reduce the depth at which the light can penetrate. This affects the depth at which plants can grow. Turbidity also affects the aesthetic quality of water. Water that runs off the watershed into a lake can increase turbidity by introducing suspended materials. Turbidity caused by algae is the most common reason for low Secchi readings (Shaw et al., 2004). In terms of biological health of a lake ecosystem, measurements less than 10 Nephelometric Turbidity Units (NTU) represent healthy conditions for fish and other organisms. Oxbow Lake turbidity has not been tested, and should be included in future water quality sampling.

While checking Secchi depth, the CLMN volunteers also rate the water clarity and describe the water as "clear" or "murky." Figure 8 shows that 91% of CLMN volunteers rated the water in Oxbow Lake as "clear".

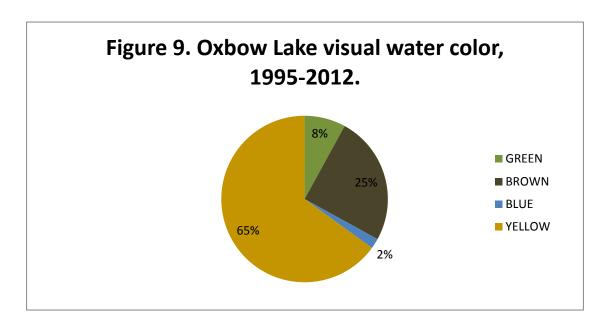


#### **Water Color**

Color of lake water is related to the type and amount of dissolved organic chemicals. Its main significance is aesthetics, although it may also influence light penetration and in turn affect aquatic plant and algal growth. Many lakes have naturally occurring color compounds from decomposition of plant material in

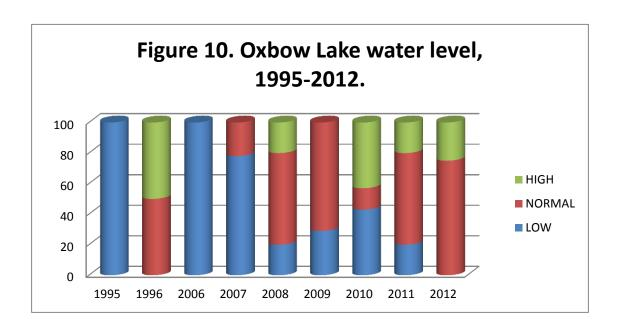
the watershed (Shaw et al., 2004). Units of color are determined from the platinum-cobalt scale and are therefore recorded as Pt-Co units. Shaw states that a water color between 0 and 40 Pt-Co units is low. Oxbow Lake had a color value of 60 Pt-Co in October, 1985.

The CLMN have also recorded their perceptions of water color in Oxbow Lake. Since 1995, 65% of volunteers said the water appeared "yellow," and 25% indicated the water appeared "brown" (Figure 9).

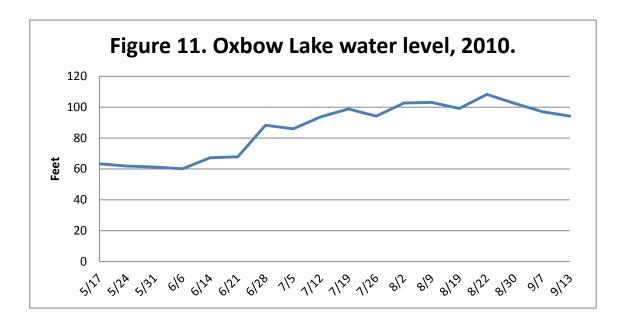


#### **Water Level**

CLMN volunteers also recorded their opinion of the lake level as "high," "normal," or "low." Figure 10 indicates that in 1995 and 2006, 100% of CLMN volunteers said the water level was "low."

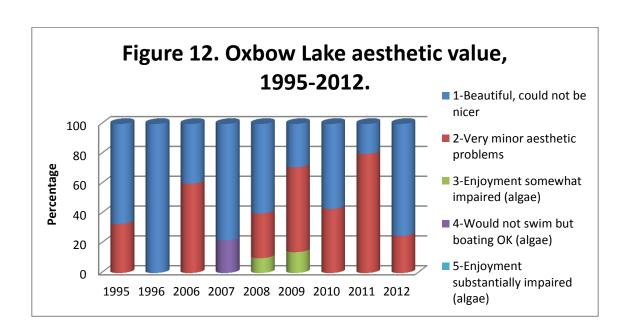


In 2010, volunteers monitored the water level of Oxbow Lake during the ice-free season (Figure 11).



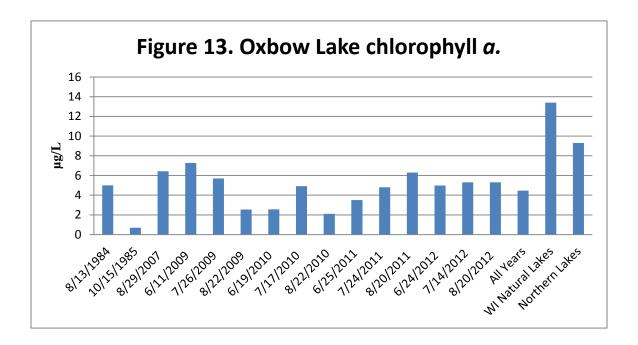
#### **User Perceptions**

The CLMN also record their perceptions of the water, based on the physical appearance and the recreational suitability. These perceptions can be compared to water quality parameters to see how the lake user would experience the lake at that time. When interpreting the transparency data, we see that when the Secchi depth decreases, the rating of the lake's physical appearance also decreases. These perceptions of recreational suitability are displayed by year in Figure 12. In 1996, 100% of CLMN volunteers said the Lake was "beautiful, could not be nicer." In 2007, 22% of volunteers said they "would not swim but boating was OK."



#### Chlorophyll a

Chlorophyll a is the photosynthetic pigment that makes plants and algae green. Chlorophyll a in lake water is therefore an indicator of the amount of algae. Chlorophyll a concentrations greater than  $10 \mu g/L$  are perceived as a mild algae bloom, while concentrations greater than  $20 \mu g/L$  are perceived as a nuisance. Chlorophyll a values were below nuisance levels and below the average levels for Wisconsin natural lakes (Figure 13).



#### **Phosphorus**

In more than 80% of Wisconsin's lakes, phosphorus is the key nutrient affecting the amount of algae and plant growth. If phosphorus levels are high, excessive aquatic plant growth can occur.

Phosphorus originates from a variety of sources, many of which are related to human activities. Major sources include human and animal wastes, soil erosion, detergents, septic systems and runoff from farmland or lawns (Shaw et al., 2004). Phosphorus provokes complex reactions in lakes. An analysis of phosphorus often includes both soluble reactive phosphorus and total phosphorus. Soluble reactive phosphorus dissolves in the water and directly influences plant growth (Shaw et al., 2004). Its concentration varies in most lakes over short periods of time as plants take it up and release it. Total phosphorus is considered a better indicator of a lake's nutrient status than soluble reactive phosphorus because its levels remain more stable (Shaw et al., 2004). Total phosphorus includes soluble phosphorus and the phosphorus in plant and animal fragments suspended in lake water. Ideally, soluble reactive phosphorus concentrations should be  $10~\mu g/L$  or less at spring turnover to prevent summer algae blooms (Shaw et al., 2004). A concentration of total phosphorus below  $20~\mu g/L$  for lakes should be maintained to prevent nuisance algal blooms (Shaw et al., 2004).

Figure 14 shows the total phosphorus values for Oxbow Lake. In August, 1992 the total phosphorus was greater than the nuisance threshold. According to Figure 15, the average total phosphorus of Oxbow Lake can be classified as "very good."

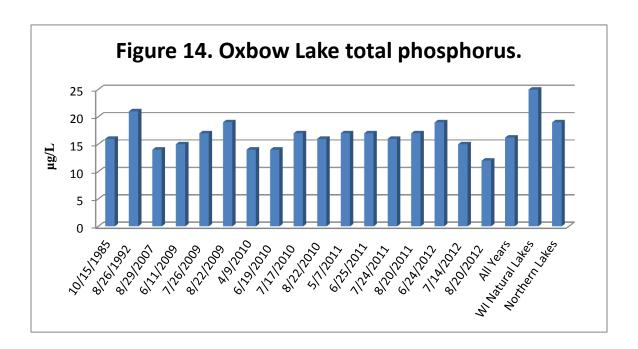



Figure 15. Total phosphorus concentrations for Wisconsin's natural lakes and impoundments (Shaw et al., 2004).

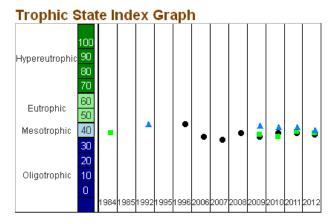


#### **Trophic State**

Trophic state is another indicator of water quality (Carlson, 1977). Lakes can be divided into three categories based on trophic state – oligotrophic, mesotrophic, and eutrophic. These categories reflect a lake's nutrient and clarity levels (Shaw et al., 2004).

Trophic State Index (TSI) was calculated by the WDNR using Secchi measurements (1996-2012), chlorophyll *a* (1984 and 2009-12), and total phosphorus (1992, 2009-2012) collected from the CLMN. The July and August average Secchi TSI (45.5), chlorophyll *a* TSI (45.9) and total phosphorus TSI (49.8) (Figure 16) classify Oxbow Lake as "mesotrophic" (Table 2).

Figure 16. Oxbow Lake Trophic State Index (1984, 1992, 1996, 2006-2012).



Monitoring Station: Oxbow Lake - Deep Hole, Vilas County Past Summer (July-August) Trophic State Index (TSI) averages.

■ = Secchi    ■ = Chlorophyll    ▲ = Total Phosphore	us
TSI(Chi) = TSI(TP) = TSI(Sec)	It is likely that algae dominate light attenuation.
TSI(Chl) > TSI(Sec)	Large particulates, such as Aphanizomenon flakes dominate
TSI(TP) = TSI(Sec) > TSI(Chl) Non-algal particulate or color dominate light attenuation	
TSI(Sec) = TSI(Chi) >= TSI(TP)	The algae biomass in your lake is limited by phosphorus
TSI(TP) > TSI(Chi) = TSI(Sec)	Zooplankton grazing, nitrogen, or some factor other than phosphorus is limiting algae biomass

(WDNR, 2014)

Table 2. Trophic State Index.			
30-40	Oligotrophic: clear, deep water; possible oxygen depletion in lower depths; few		
30-40	aquatic plants or algal blooms; low in nutrients; large game fish usual fishery		
	Mesotrophic: moderately clear water; mixed fishery, esp. panfish; moderate		
40-50	aquatic plant growth and occasional algal blooms; may have low oxygen levels		
	near bottom in summer		
	Mildly Eutrophic: decreased water clarity; anoxic near bottom; may have heavy		
50-60	algal bloom and plant growth; high in nutrients; shallow eutrophic lakes may have		
	winterkill of fish; rough fish common		
	<b>Eutrophic:</b> dominated by blue-green algae; algae scums common; prolific aquatic		
60-70	plant growth; high nutrient levels; rough fish common; susceptible to oxygen		
	depletion and winter fishkill		
70.00	Hypereutrophic: heavy algal blooms through most of summer; dense aquatic		
plant growth; poor water clarity; high nutrient levels			

(WDNR, 2014)

Researchers use various methods to calculate the trophic state of lakes. Common characteristics used to make the determination are: total phosphorus (important for algae growth), chlorophyll *a* concentration (a measure of the amount of algae present), and Secchi disk readings (an indicator of water clarity) (Shaw et al., 2004) (Table 3).

Table 3. Trophic classification of Wisconsin Lakes based on chlorophyll a, water clarity measurements, and total phosphorus values (Shaw et al., 2004).

Trophic class	Total phosphorus µg/L	Chlorophyll <i>a</i> μg/L	Secchi Disk (ft.)
Oligotrophic	3	2	12
	10	5	8
Mesotrophic	18	8	6
	27	10	6
Eutrophic	30	11	5
	50	15	4

#### Nitrogen

Nitrogen is second only to phosphorus as an important nutrient for aquatic plant and algae growth (Shaw et al., 2004). Human activities on the landscape greatly influence the amount of nitrogen in a lake. Nitrogen may come from lawn fertilizer, septic systems near the lake, or from agricultural activities in the watershed. Nitrogen may enter a lake from surface runoff or groundwater sources.

Nitrogen exists in lakes in several forms. Oxbow Lake was analyzed IN October, 1985 for total Kjeldahl nitrogen (0.6 mg/L), ammonium (0.04 mg/L), and nitrate-nitrite (0.03 mg/L). Nitrogen is a major component of all organic (plant and animal) matter. Decomposing organic matter releases ammonia, which is converted to nitrate if oxygen if present (Shaw et al., 2004). All inorganic forms of nitrogen can be used by aquatic plants and algae (Shaw et al., 2004). If these inorganic forms of nitrogen exceed 0.3 mg/L (as N) in spring, there is sufficient nitrogen to support summer algae blooms (Shaw et al., 2004). Elevated concentrations of ammonium, nitrate, and nitrite, derived from human activities, can stimulate or enhance the development, maintenance and proliferation of primary producers (phytoplankton, benthic algae, marcrophytes), contributing to the widespread phenomenon of the cultural (human-made) eutrophication of aquatic ecosystems (Camargo et al., 2007). The nutrient enrichment can cause important ecological effects on aquatic communities, since the overproduction of organic matter, and its subsequent decomposition, usually lead to low dissolved oxygen concentrations in bottom waters, and sediments of eutrophic and hypereutrophic aquatic ecosystems with low turnover rates (Camargo et al., 2007).

#### Chloride

The presence of chloride (Cl ) where it does not occur naturally indicates possible water pollution (Shaw et al., 2004). Chloride does not affect plant and algae growth and is not toxic to aquatic organisms at most of the levels found in Wisconsin (Shaw et al., 2004). Oxbow Lake chloride has not been tested, and should be included in future water quality sampling.

#### **Sulfate**

Sulfate in lake water is primarily related to the types of minerals found in the watershed, and to acid rain (Shaw et al., 2004). Sulfate concentrations are noted to be less than 10 mg/L in Vilas County (Lillie and Mason, 1983). Oxbow Lake was sampled for sulfate in October, 1985 and had a value of 4.1 mg/L.

#### **Conductivity**

Conductivity is a measure of the ability of water to conduct an electric current. Conductivity is reported in micromhos per centimeter (µmhos/cm) and is directly related to the total dissolved inorganic chemicals in the water. Usually, values are approximately two times the water hardness, unless the water is receiving high concentrations of human-induced contaminants (Shaw et al., 2004). Oxbow Lake conductivity levels were sampled in October, 1985 and had a conductance of 35 µmhos/cm. Further analysis should be done to better understand the current conductivity levels of Oxbow Lake.

#### рH

The acidity level of a lake's water regulates the solubility of many minerals. A pH level of 7 is considered neutral. The pH level in Wisconsin lakes ranges from 4.5 in acid, bog lakes to 8.4 in hard water, marl lakes (Shaw et al., 2004). Natural rainfall in Wisconsin averages a pH of 5.6. Some minerals become available under low pH (especially aluminum, zinc, and mercury) and can inhibit fish reproduction and/or survival. Mercury and aluminum are not only toxic to many kinds of wildlife, but also to humans (especially those that eat tainted fish). The pH scale is logarithmic, so every 1.0 unit change in pH increases the acidity tenfold. Water with a pH of 6 is 10 times more acidic than water with pH of 7. A lake's pH level is important for the release of potentially harmful substances and affects plant growth, fish reproduction and survival. A lake with neutral or slightly alkaline pH is a good lake for fish and plant survival. The pH in Oxbow Lake in October, 1985 was 6.98, indicating Oxbow Lake is neutral. Further analysis of pH should be conducted to understand the lake's pH levels.

Table 4 indicates the effects pH levels less than 6.5 will have on fish. While moderately low pH does not usually harm fish, the metals that become soluble under low pH can be important. In low pH waters, aluminum, zinc, and mercury concentrations increase if they are present in lake sediment or watershed solids (Shaw et al., 2004).

Table 4. Effects of acidity on fish species (Olszyk, 1980).

Water pH	Effects
6.5	Walleye spawning inhibited
5.8	Lake trout spawning inhibited
5.5	Smallmouth bass disappear
5.2	Walleye & lake trout disappear
5	Spawning inhibited in most fish
4.7	Northern pike, sucker, bullhead, pumpkinseed, sunfish & rock bass disappear
4.5	Perch spawning inhibited
3.5	Perch disappear
3	Toxic to all fish

#### **Alkalinity**

Alkalinity levels in a lake are affected by the soil minerals, bedrock type in the watershed, and frequency of contact between lake water and these materials (Shaw et al., 2004). Alkalinity is important in a lake to buffer the effects of acidification from the atmosphere. Acid rain has long been a problem with lakes that have low alkalinity levels and high potential sources of acid deposition. Alkalinity has not been analyzed on Oxbow Lake and should be considered for future testing.

#### **Hardness**

Hardness levels in a lake are affected by the soil minerals, bedrock type in the watershed, and frequency of contact between lake water and these materials (Shaw et al., 2004). One method of evaluating hardness is to test for calcium carbonate (CaCO<sub>3</sub>). Oxbow Lake hardness was 14.1 mg/L in October, 1985. Table 5 indicates Oxbow Lake to have "soft water."

Table 5. Categorization of hardness (mg/L of calcium carbonate (CaCO <sub>3</sub> )) (from Shaw et al., 2004).		
Soft water	0-60	
Moderately hard water	61-120	
Hard water 121-180		
Very hard water >180		

#### **Calcium and Magnesium Hardness**

The carbonate system provides acid buffering through two alkaline compounds: bicarbonate and carbonate. These compounds are usually found with two hardness ions: calcium and magnesium (Shaw et al., 2004). Calcium is the most abundant cation found in Wisconsin lakes. Its abundance is related to the presence of calcium-bearing minerals in the lake watershed (Shaw et al., 2004). Aquatic organisms such

as native mussels use calcium in their shells. The aquatic invasive zebra mussel tends to need calcium levels greater than 20 mg/L to maintain shell growth. Oxbow Lake had a calcium level of 4 mg/L in October, 1985 which is an indication that zebra mussels should not flourish. Magnesium was also sampled in October, 1985 and was 1 mg/L. Further analysis should be done to better understand the current calcium and magnesium levels of Oxbow Lake.

#### **Sodium and Potassium**

Sodium and potassium are possible indicators of human pollution in a lake, since naturally occurring levels of these ions in soils and water are very low. Sodium is often associated with chloride and gets into lakes from road salting, fertilizations, and human and animal waste (Shaw et al., 2004). Potassium is the key component of commonly-used potash fertilizer, and is abundant in animal waste. Both of these elements are held by soils to a greater extent than is chloride or nitrate; therefore, they are not as useful as indicators of pollution impacts (Shaw et al., 2004). Although not normally toxic themselves, they provide a strong indication of possible contamination by more damaging compounds (Shaw et al., 2004). Oxbow Lake sodium (1 mg/L) and potassium (1 mg/L) were sampled in October, 1985.

#### **Dissolved Organic Carbon**

Dissolved Organic Carbon (DOC) is a food supplement, supporting growth of microorganisms, and plays an important role in global carbon cycle through the microbial loop (Kirchman et al., 1991). In general, organic carbon compounds are a result of decomposition processes from dead organic matter such as plants. When water contacts highly organic soils, these components can drain into rivers and lakes as DOC. DOC is also extremely important in the transport of metals in aquatic systems. Metals form extremely strong complexes with DOC, enhancing metal solubility while also reducing metal bioavailability. Baseflow concentrations of DOC in undisturbed watersheds generally range from 1 to 20 mg/L carbon. Oxbow Lake DOC was analyzed by remote sensing satellites in August, 2007 and had a value of 8.7 mg/L.

#### **Silica**

The earth's crust is abundant with silicates or other compounds of silicon. The water in lakes dissolves the silica and pH can be a key factor in regulating the amount of silica that is dissolved. Silica concentrations are usually within the range of 5 to 25 mg/L. Generally lakes that are fed by groundwater have higher levels of silica. Oxbow Lake was tested for silica in October, 1985 and was 1.4 mg/L.

#### **Aluminum**

Aluminum occurs naturally in soils and sediments. In low pH (acidic) environments aluminum solubility increases greatly. With a low pH and increased aluminum values, fish health can become impaired. This can have impacts on the entire food web. Aluminum also plays an important role in phosphorus cycling in lakes. When aluminum precipitates with phosphorus in lake sediments, the phosphorus will not dissolve back into the water column as readily. Oxbow Lake aluminum was  $69 \mu g/L$  in October, 1985.

#### Iron

Iron also forms sediment particles that store phosphorus when dissolved oxygen is present. When oxygen concentration gets low (for example, in winter or in the deep water near sediments) the iron and phosphorus dissolve in water. This phosphorus is available for algal blooms. Oxbow Lake iron levels have not been tested, and should be included in future water quality sampling.

#### Manganese

Manganese is a mineral that occurs naturally in rocks and soil. In lakes, manganese is usually in particulate form. When the dissolved oxygen levels decrease, manganese can convert from an insoluble form to soluble ions. A manganese concentration of 0.05 mg/L can cause color and staining problems. Manganese data is unknown for Oxbow Lake, so future water quality sampling should include this parameter.

#### Sediment

Lake bottom sediments are sometimes analyzed for chemical constituents that they contain. This is especially true for potentially toxic metals such as mercury, chromium, selenium, and others. Lake sediments also tend to record past events as particulates settle down and become part of the sediment. Biological clues for the historic conditions in the lake can be gleaned from sediment samples. Examples include analysis of pollen or diatoms that might help understand past climate or trophic states in the lake. Sediment data was not collected for Oxbow Lake, and future sampling should include this parameter.

#### **Total Suspended Solids**

Total suspended solids are all particles suspended in lake water. Silt, plankton, and wastes are examples of these solids and can come from runoff of agricultural land, erosion, and can be produced by bottom-feeding fish. As the suspended solid levels increase, they absorb heat from sunlight which can increase the water temperature. They can also block the sunlight that plants need for photosynthesis. These events can in turn affect the amount of dissolved oxygen in the lake. Lakes with total suspended solids levels less than 20 mg/L are considered "clear," while levels between 40 and 80 mg/L are "cloudy." Total suspended solids data is unknown for Oxbow Lake, so future water quality sampling should include this parameter.

#### **Aquatic Invasive Species**

Two invasive species have been found in Oxbow Lake: freshwater jellyfish (1999) and banded mystery snail (2005).

Freshwater jellyfish are native to the Yangtze River valley in China (McKercher et al., 2015). It is likely that they were introduced into northern waters by transportation with ornamental plants, transportation by water fowl or fish stocking (McKercher et al., 2015). It is unclear what the jellyfishes' impact is on native plant and animal species, but it is possible that they prey on fish eggs and other zooplankton (McKercher et al., 2015). Freshwater jellyfish are not considered dangerous to humans.

Banded mystery snails are native to northeastern United States down to Florida, the Gulf of Mexico, and some states along the Mississippi River. Records show that an amateur conchologist (scientist of sea shells and the animals that inhabit them) intentionally released banded mystery snails into the Hudson River, which led to its dispersal throughout the Great Lakes area (Kipp et al., 2015). There is no known negative impact caused by the snails in the Great Lake region (Kipp et al., 2015).

The University of Wisconsin-Madison's Aquatic Invasive Species Smart Prevention program classifies Oxbow Lake as "Not Suitable" for zebra mussels, based on calcium and conductivity levels found in the lake (UW-Madison).

AIS monitoring was conducted by CLMN volunteers in September, 2009, 2010 and 2011 with no invasives species found. The WDNR conducted zebra mussel veliger tows in August, 2010 and did not find any veligers. An AIS sign: "Prevent the Spread" was posted at the Oxbow public landing in April, 2011.

Clean Boats, Clean Waters (CBCW) is a program that inspects boats for aquatic invasive species and in the process educates the public on how to help stop the spread of these species. Clean Boats, Clean Waters has not been conducted on Oxbow Lake. It would be beneficial for Oxbow Lake to use the CBCW program on a regular basis.

#### Resources

- Camargo, Julio A., Álvaro Alonso (Lead Author); Raphael D. Sagarin (Topic Editor). 02 April 2007.

  \*\*Inorganic nitrogen pollution in aquatic ecosystems: causes and consequences. In: Encyclopedia of Earth. Eds. Cutler J. Cleveland (Washington, D.C.: Environmental Information Coalition, National Council for Science and the Environment). Retrieved 2015.

  \*\*Chttp://www.eoearth.org/article/Inorganic\_nitrogen\_pollution\_in\_aquatic\_ecosystems:\_causes\_and\_consequences>\*\*
- Carlson, R.E. 1977. A Trophic State Index for Lakes. Limnology and Oceanography. 22: 361-369.
- Kipp, R.M., A.J. Benson, J. Larson, and A. Fusaro. 2015. *Viviparus georgianus*. USGS Nonindigenous Aquatic Species Database, Gainesville, FL. Retrieved 2015. <a href="http://nas.er.usgs.gov/queries/FactSheet.aspx?speciesID=1047">http://nas.er.usgs.gov/queries/FactSheet.aspx?speciesID=1047</a>
- Kirchman, David L.; Suzuki, Yoshimi, Garside, Christopher, Ducklow, Hugh W. (15). 1991. *High turnover rates of dissolved organic carbon during a spring phytoplankton bloom.* Nature 352 (6336): 612–614. Doi:10.1038/352612a0. Retrieved 2015. <a href="http://www.nature.com/nature/journal/v352/n6336/abs/352612a0.html">http://www.nature.com/nature/journal/v352/n6336/abs/352612a0.html</a>.
- Lillie, R. A. and J. W. Mason. 1983. *Limnological Characteristics of Wisconsin Lakes*. Wis. Dept. of Natural Resources Tech. Bull. Page 138. Madison, WI.
- McKercher, L., D. O'Connell, P. Fuller, J. Liebig, J. Larson, and A. Fusaro. 2015. *Craspedacusta sowerbyi*. USGS Nonindigenous Aquatic Species Database, Gainesville, FL. Retrieved 2015. <a href="http://nas.er.usgs.gov/queries/FactSheet.aspx?SpeciesID=1068">http://nas.er.usgs.gov/queries/FactSheet.aspx?SpeciesID=1068</a>>
- Olszyk, D. 1980. *Biological Effects of Acid Rain*. Testimony, Wis. Public Service Commission Docket No. 05-EP-2. 5 pp.
- Shaw, B. Mechenich, C, and Klessig, L. 2004. *Understanding Lake Data (G3582)*. Board of Regents of the University of Wisconsin System. Madison, WI.
- University of Wisconsin-Madison, Center for Limnology, Vander Zanden Lab. *Aquatic Invasive Species Smart Prevention*. Retrieved 2015. <a href="http://www.aissmartprevention.wisc.edu/">http://www.aissmartprevention.wisc.edu/</a>
- Wisconsin Department of Natural Resources. 2014. *Surface Water Integrated Monitoring Systems* (SWIMS) Database. Retrieved 2015. <a href="http://dnr.wi.gov/topic/surfacewater/swims/">http://dnr.wi.gov/topic/surfacewater/swims/</a>