Adams Township T 17 N, R 6 E Sections 4 & 5 Preston Township T 18 N, R 6 E Sections 32 & 33 ADAMS COUNTY

GPS and Sonar Survey and Map Construction by Sean Hartnett

## FRIENDSHIP LAKE


**BATHYMETRIC MAP** 

Map Funded by the Friendship Lake Improvement Association and Adams County

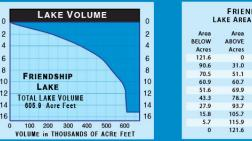
Lake Surveyed June 2014

LAKE AREA 121.6 Acres
Under 3 Feet 51.1 Acres 42.0 %
Over 20 Feet 0 Acres 0%

VOLUME 605.9 Acre Feet SHORELINE 5.6 Miles MAXIMUM DEPTH 15.6 Feet

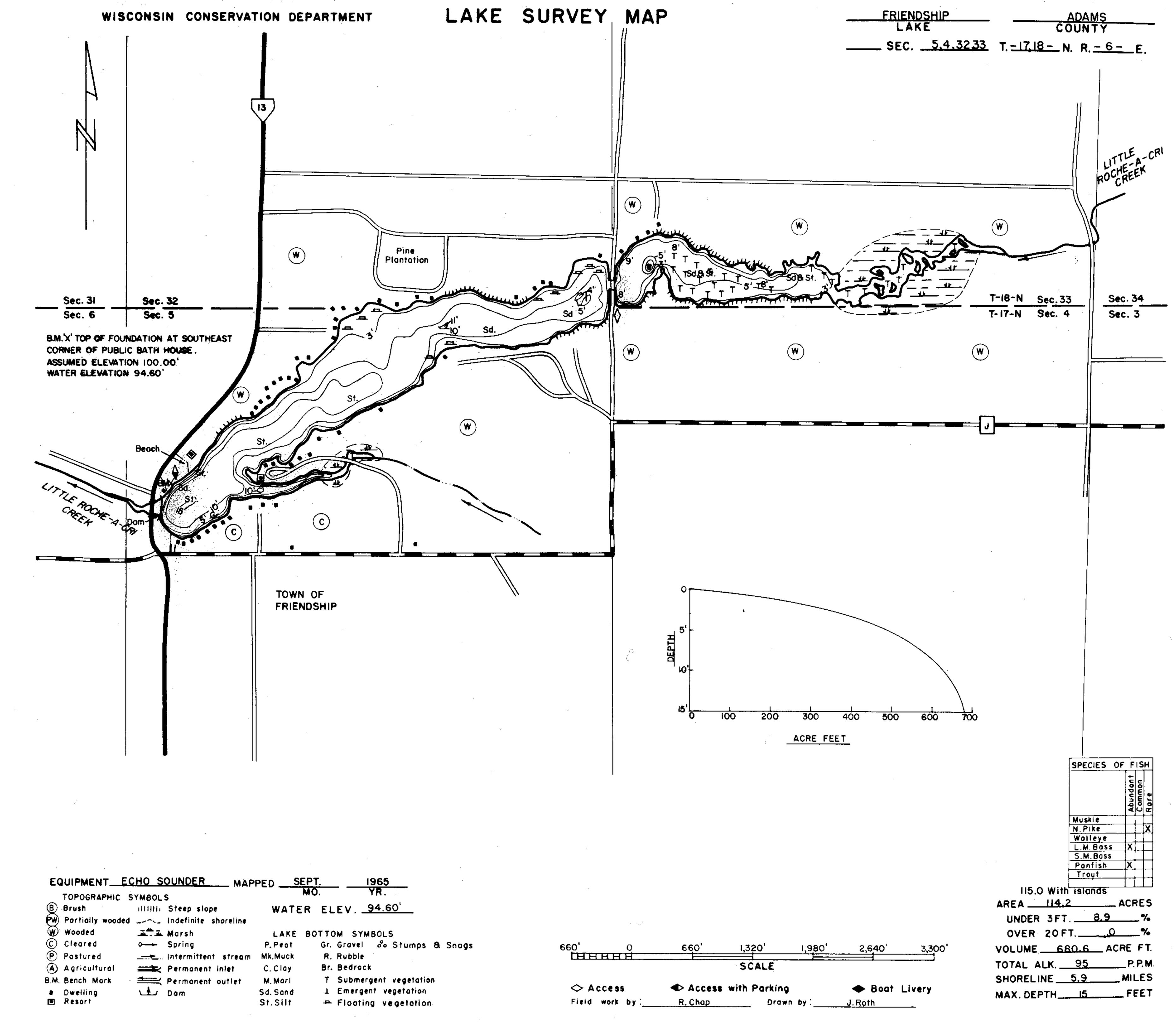












Source: Wisconsin Department of Natural Resources 608-266-2621
Friendship Lake – Adams County, Wisconsin DNR Lake Map
Date – Sep 1965 - Historical Lake Map - Not for Navigation
A Public Document - Please Identify the Source when using it.