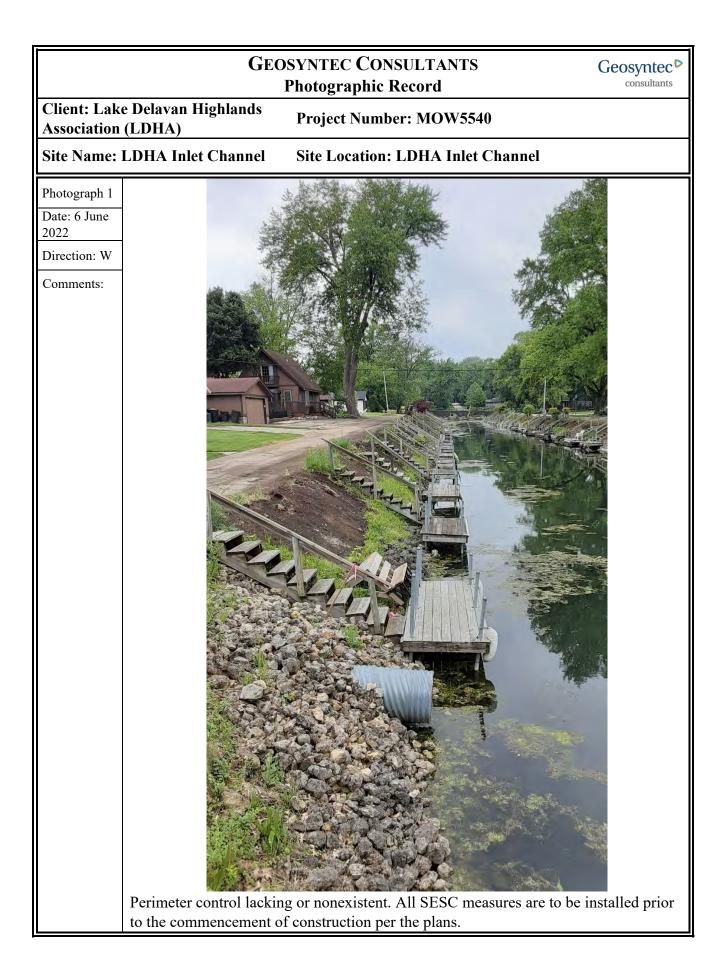

<b>Inspector Name:</b>	Brian Valleskey	<b>Inspection Date:</b>	6/6/2022
<b>Company Name:</b>	Geosyntec Consultants	Weather:	Overcast, 71 degrees
Address:	10600 N. Port Washington Rd #100 Mequon, WI 53092	Time:	11:30AM
Phone Number:	(262) 377-9828		


- A. General: Contractor not on site. One small backhoe on site with miscellaneous implements. Sawcutting performed at various planned locations on North and South Channel Drive at Poplar and Central Blvd. Various site clearing and vegetative removal performed along South Channel Drive south and along both inlet embankments.
- **B.** Soil Erosion & Sediment Control (SESC): Site SESC measures are generally lacking and not in conformance with plans and specifications (see attached photo log).
  - Plans and specifications dictate that all site erosion control measures need to be installed properly and functioning prior to site disturbance.
  - Perimeter control is either absent or installed improperly.
  - Incorrect staking pattern on wattles
  - Placed wattles are generally located atop stone rather than in contact with soil.
  - Place wattles are not secured (trenched) per the detail
  - No silt fence was located per the plan
  - Sediment tracked atop roadways and onto private drives

The contractor was called on 6/7/2022 as a courtesy to bring site into compliance. Voice mail was left.










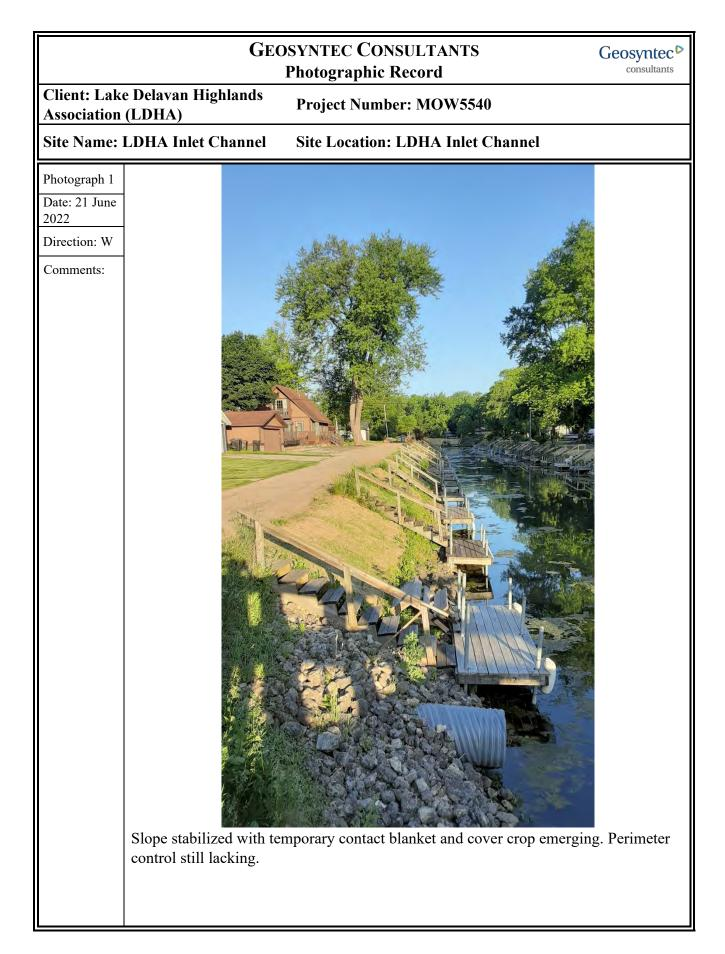






<b>Inspector Name:</b>	Brian Valleskey	<b>Inspection Date:</b>	6/21/2022
<b>Company Name:</b>	Geosyntec Consultants	Weather:	Mostly Sunny, 72 degrees
Address:	10600 N. Port Washington Rd #100	Time:	6:30AM
	Mequon, WI 53092		
Phone Number:	(262) 377-9828		


- A. General: Contractor not on site. No machinery on site. Replacement drainpipe and end sections located along western ditch line of Poplar Road. Reinforced mesh and soil nails appear to have been installed. Slope SESC measures have been installed and cover crop has begun to emerge below the temporary blanket.
- B. Soil Erosion & Sediment Control (SESC): SESC perimeter controls still generally lacking. Improper staking pattern and location as control remain atop stone. Amount of stone removed along embankment appears inconsistent. The threat of sediment erosion issues is somewhat lessened with the placement of slope SESC blanket and emerging grasses.


Appropriate cover still needed atop the reinforced mesh. This is assumed to be ongoing to finalize the slope stabilization.



















<b>Inspector Name:</b>	Brian Valleskey	<b>Inspection Date:</b>	7/11/2022, 7/12/2022
<b>Company Name:</b>	Geosyntec Consultants	Weather:	Mostly Sunny, 72 degrees
Address:	10600 N. Port Washington Rd #100	Time:	10:30AM (7/11), 5:30AM (7/12)
	Mequon, WI 53092		
Phone Number:	(262) 377-9828		

Geosyntec visited the site on 7/11/22 and 7/12/22. On 7/11 heavy construction traffic was on site with multiple machines preparing the road foundation. Additionally, contractor was on site with water truck irrigating cover vegetation along the channel embankment. On 7/12 no construction activity or staff was observed on site.

- A. General: Contractor has made significant progress on slope stabilization and drainage improvements.
- B. Soil Erosion & Sediment Control (SESC): SESC perimeter controls still do not generally follow the details or specifications on the drawings, however, substantial cover vegetation has been established.
- C. Both cross culverts located at the intersection of South Channel Drive and Mulberry Ave are considerably blocked by sediment and unmaintained perimeter control. Both cross culverts would be significantly hampered with conveyance limitations during rain events.
- D. The eastern culvert located at the intersection of South Channel Drive and Mulberry Ave measured 12" diameter rather than the 15" diameter culvert indicated on the plans.
- E. All culvert material appears to be HDPE rather than Corrugated Metal Pipe (CMP) culverts on the plans. This should be acceptable.
- F. In speaking with the resident of 3902 North Channel Drive there was a concern that the contractor was to sawcut the concrete driveway to grade with newly laid asphalt. The cut was jagged and not flush or "clean".
- G. Several of the cross culverts should be cleaned and void of sediment.
- H. New storm structures had already gathered significant sediment and should be cleaned out.
- I. No transition riprap has been placed on the upstream end of the western cross culvert at the intersection of South Channel Drive and Mulberry Ave.

# GEOSYNTEC CONSULTANTS Photographic Record



Client: Lake Delavan Highlands Association (LDHA)

**Project Number: MOW5540** 

Site Name: LDHA Inlet Channel

Site Location: LDHA Inlet Channel




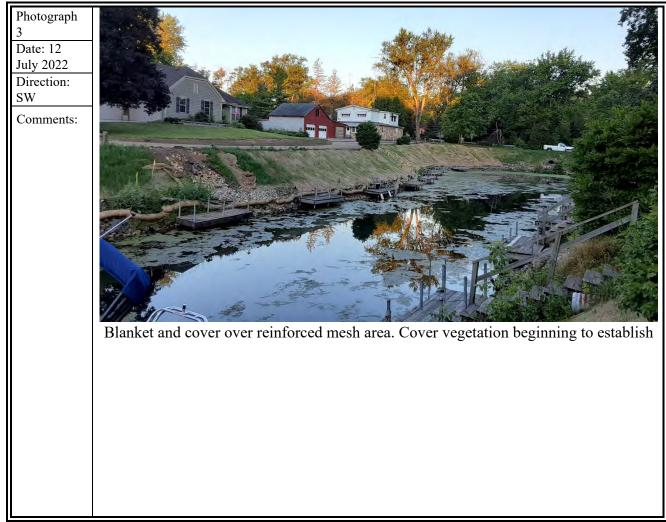
Direction: W

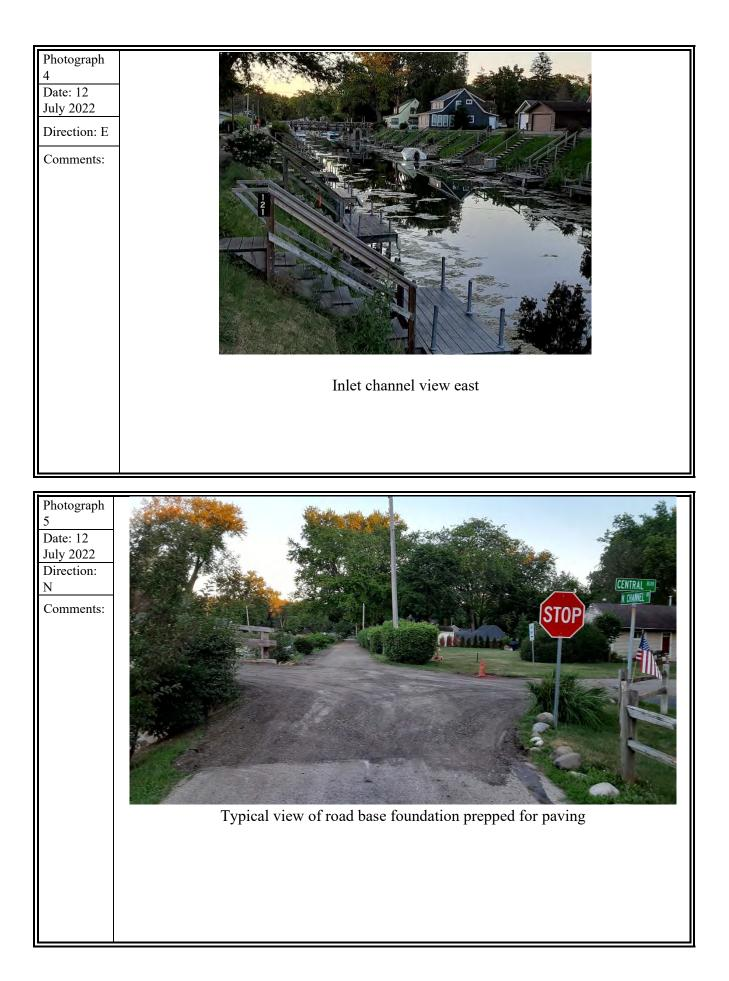
Comments:




Cover vegetation taking shape














<b>Inspector Name:</b>	Brian Valleskey	<b>Inspection Date:</b>	7/26/2022
<b>Company Name:</b>	Geosyntec Consultants	Weather:	Mostly Sunny, 66 degrees
Address:	10600 N. Port Washington Rd #100 Mequon, WI 53092	Time:	6:30AM
Phone Number:	(262) 377-9828		

Geosyntec visited the site on 7/26/2022. No construction activity or staff was observed on site. Paving appears to be at or near completion. Cover vegetation has sufficient coverage to begin conversion to native plantings. Drainage features along the south side of S Channel Drive need to be completed.

- A. General: Contractor has made significant progress on slope stabilization and drainage improvements.
- B. Soil Erosion & Sediment Control (SESC): SESC perimeter controls should be corrected as per previous reports and remain in place through native vegetation establishment.
- C. Both cross culverts located at the intersection of South Channel Drive and Mulberry Ave continue to be an issue. Contractor should address as they are an impediment to flow and have potential to clog.
- D. No transition riprap has been placed on the upstream end of the western cross culvert at the intersection of South Channel Drive and Mulberry Ave.
- E. Paving appears sufficient however the contractor should make an effort to clean up the work area. Sediment laden roads can wash into the channel. The placed transitional soil along N Channel Drive along the shoulder should be seeded and blanketed. It is unclear to Geosyntec if this was a negotiated item between LDHA and the contractor. As noted the transitional soil is currently in a position to wash into the channel.
- F. Drainage structures and conveyance features along the south side of S Channel Drive should be brought to completion and stabilized with seed and blanket.
- G. The placement of the asphalt swale to the inlet structure appears misaligned. LDHA should also observe during rainfall to confirm runoff enters the structure as designed.
- H. Once the contractor places the native vegetation, all seed and plug tag information should be collected and routed to the Town of Delavan to verify for grant reimbursement.

# GEOSYNTEC CONSULTANTS Photographic Record



## Client: Lake Delavan Highlands Association (LDHA)

## **Project Number: MOW5540**

### Site Name: LDHA Inlet Channel

### Site Location: LDHA Inlet Channel


Date: 26 July 2022

\_\_\_\_\_

Direction: W

Photograph 1

Comments:



Cover vegetation in place, section stabilized

