



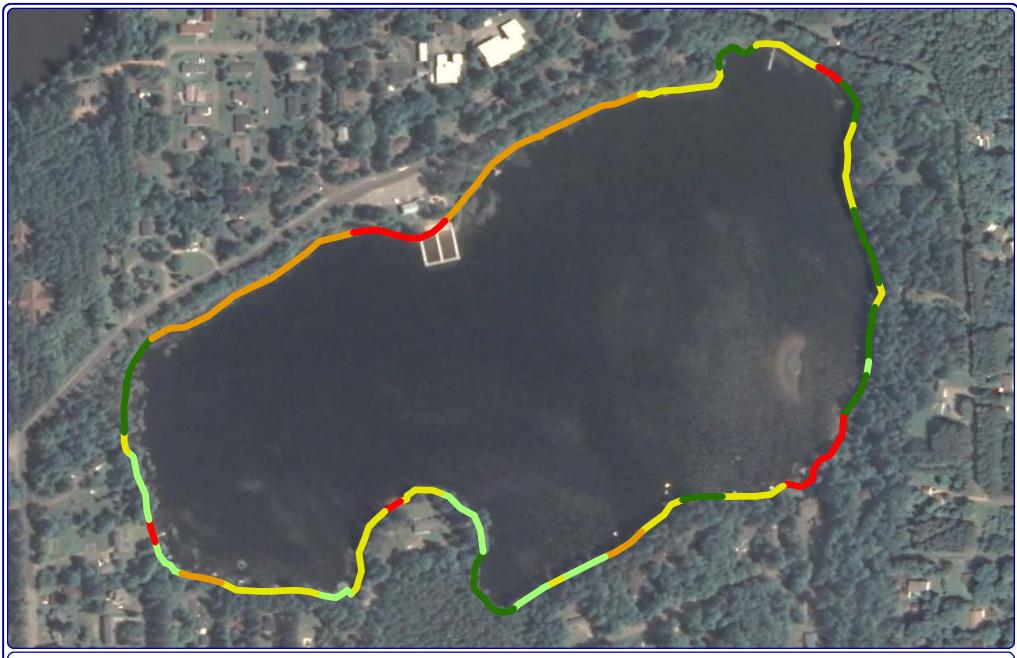


Silver Lake ~ 59 acres

• Point-Intercept Survey Location 40-meter spacing, 145 total points

Map 1 Silver Lake Vilas County, Wisconsin

Project Location & Lake Boundaries



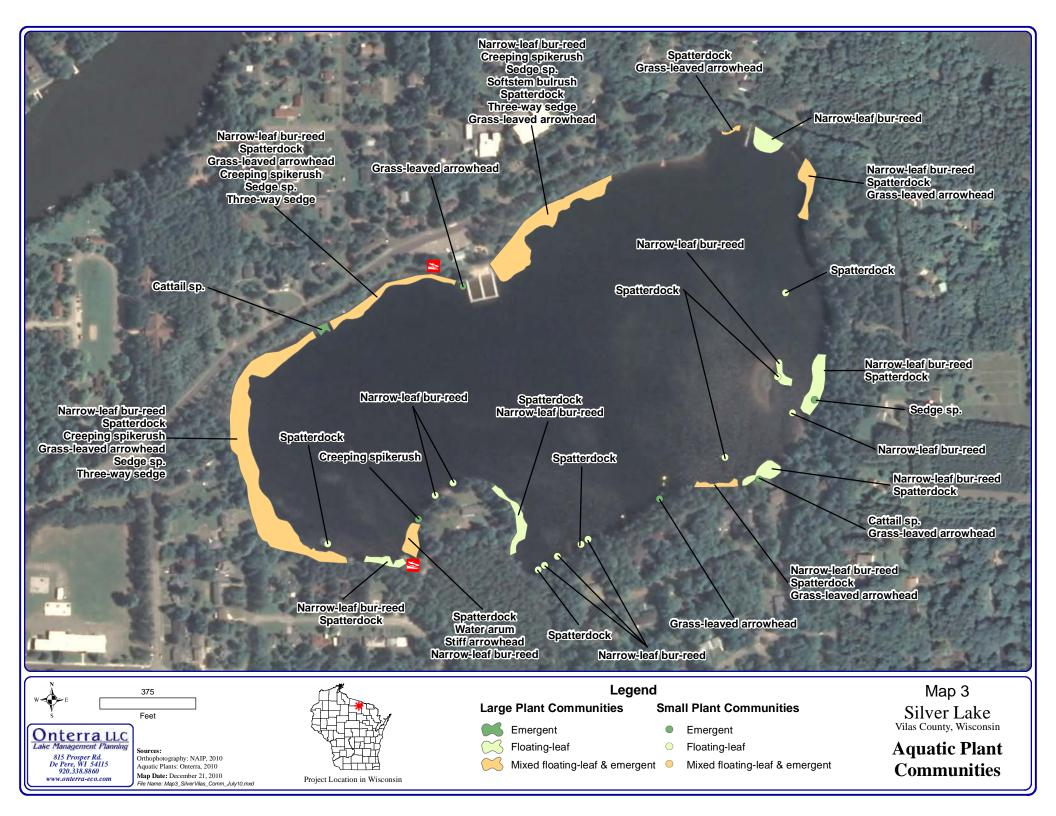


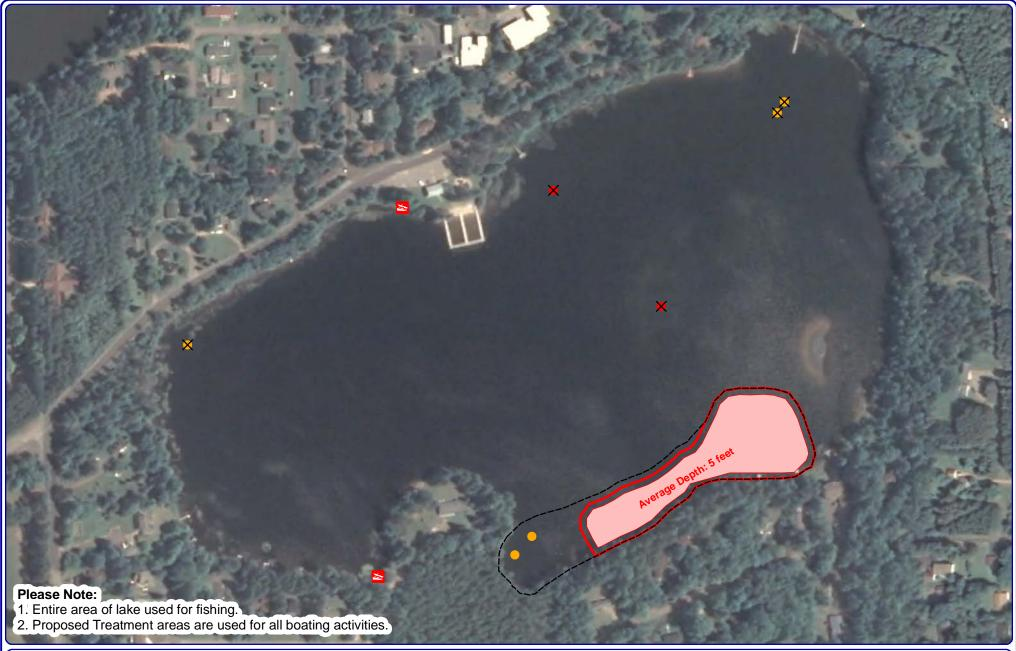




Map 2 Silver Lake Vilas County, Wisconsin

> Shoreline Condition









2008 EWM Survey Results Single Plant

Legend

Clump or Few Plants

Scattered Colony X EWM at Location was Removed 2009 Final EWM Treatment Area (3.4 Acres)

2009 Proposed EWM Treatment Area (4.8 Acres) Map 4 Silver Lake Vilas County, Wisconsin

2008 EWM Survey Results and 2009 Treatment Areas







Single EWM Plant, Hand-removedThree EWM Plants, Hand-removed

Public Boat Landing

Map 5 Silver Lake Vilas County, Wisconsin

Summer 2010 EWM Survey Results







X Single or Few EWM Plants, Hand-Removed €

Search Public Boat Landing

Map 6 Silver Lake Vilas County, Wisconsin

Summer 2011 EWM Survey Results







Public Access

Purple Loosestrife Location

Map 7 Silver Lake Vilas County, Wisconsin

2009 Purple Loosestrife Locations