

January 20, 2014

Ms. Kimberly D. Bose, Secretary Federal Energy Regulatory Commission 888 First Street, NE Washington, DC 20426

Subject: New License Article 401 (Condition 8 of the 401 Water Quality Certification)

Invasive Species Monitoring and Control Report

June 6, 2012, Order Modifying and Approving Invasive Species Monitoring and Control Plan

Badger-Rapide Croche Hydroelectric Project; FERC Project No. 2677-026

Lower Fox River; Outagamie County, Wisconsin

Dear Secretary Bose:

On June 6, 2012, the Federal Energy Regulatory Commission (FERC) issued an "Order Modifying and Approving Invasive Species Monitoring and Control Plan." Paragraph (B) of the Director's orders outlines the monitoring and reporting requirements related to invasive species.

Mead & Hunt, Inc. (Mead & Hunt), on behalf of Kaukauna Utilities (KU), is hereby submitting (via electronic copy) a copy of the *Invasive Species Monitoring and Control Report* for 2013. Copies have also been provided to the U.S. Fish & Wildlife Service and the Wisconsin Department of Natural Resources.

Attachment A presents a copy of the FERC's June 6, 2012, Order. Attachment B contains the report outlining the results of the 2013 invasive species monitoring efforts, while Attachment C presents the results of the consultation efforts related to the monitoring efforts and subsequent report.

Thank you for your time and consideration in this matter. If you have any questions, please contact me at (608) 273-6380 or arie.dewaal@meadhunt.com.

Respectfully submitted,

MEAD & HUNT, Inc.

(lie Deliaal

Arie DeWaal

Senior Project Manager

Attachments

cc: Mr. Nick Utrup, U.S. Fish & Wildlife Service

Ms. Cheryl Laatsch, Wisconsin Department of Natural Resources

Mr. Mike Pedersen, Kaukauna Utilities

Mr. Perry Rosa, Mead & Hunt, Inc.



139 FERC ¶ 62,184 UNITED STATES OF AMERICA FEDERAL ENERGY REGULATORY COMMISSION

City of Kaukauna, Wisconsin

Project No. 2677-026

ORDER MODIFYING AND APPROVING INVASIVE SPECIES MONITORING AND CONTROL PLAN

(Issued June 6, 2012)

1. On March 30 2012, the City of Kaukauna, Wisconsin (licensee) filed its invasive species monitoring and control plan for the Badger-Rapide Croche Hydroelectric Project No. 2677, pursuant to license article 401 and the Wisconsin Department of Natural Resources section 401 Water Quality Certification Condition (WQC) No. 8. The project is located on the Fox River in Outagamie County, Wisconsin, and includes two developments - the Badger and Rapide Croche developments. The Badger Development is located in the City of Kaukauna at the U.S. Army Corps of Engineers' (Corps) Kaukauna dam. The Rapide Croche Development is located in the Town of Buchanan at the Corps' Rapide Croche dam.

LICENSE REQUIREMENTS

- 2. Article 401 requires the licensee to file plans, for Federal Energy Regulatory Commission (Commission) approval, pursuant to various conditions in the Wisconsin WQC. WQC Condition No. 8 requires the licensee to develop an invasive species monitoring and control plan (Plan) subject to the approval of the Commission and the Wisconsin Department of Natural Resources (WDNR) within one year of license issuance. The Plan should include measures to monitor and control Japanese knotweed, garlic mustard, buckthorn, Eurasian water milfoil, purple loosestrife, phalaris, phragmites, and dreissenid mussels.
- 3. In addition, the licensee must monitor for any "prohibited" species as required by NR 40, Wisconsin Administrative Code. "Prohibited invasive species" or "prohibited species" means an invasive species that the department at the time of listing under s. NR 40.04 (2), has determined is likely to survive and spread if introduced into the state, potentially causing economic or environmental harm or harm to human health, but which is not found in the state or in that region of the state where the species is listed as

¹ Order Issuing New License issued May 18, 2011 (135 FERC ¶ 62,149).

prohibited in s. NR 40.04 (2), with the exception of isolated individuals, small populations, or small pioneer stands of terrestrial species, or in the case of aquatic species, that are isolated to a specific watershed in the state or the Great Lakes, and for which statewide or regional eradication or containment may be feasible.

LICENSEE'S PLAN

- 4. The licensee's Plan provides a detailed description and life-history, with colored photographs, of the listed WQC Condition No. 8 invasive species for monitoring: Japanese knotweed (Fallopia japonica); garlic mustard (Alliaria petiolata); buckthorn (Rhamnus cathartica); Eurasian water milfoil (Myriophyllum spicatum); purple loosestrife (Lythrum salicaria); phalaris (Phalaris arundinacea or reed canary grass); phragmites (Phragmites australis or common reed); and dreissenid mussels (Dreissenidae); a family of bi-valve mollusks that includes the visually-similar quagga mussel (Dreissena bugensis), zebra mussel (Dreissena polymorpha), and false darkmussel (Mytilopsis leucophaeata). In addition, the licensee's Plan provides for the monitoring for any "prohibited" species as required under NR 40, Wisconsin Administrative Code.
- 5. The licensee's Plan provides maps of the project areas to be monitored for invasive species. The seasonal monitoring timeframe for each identified invasive species is presented in the Plan. All monitoring is to be conducted by qualified ecologists familiar with the life history and visual characteristics of the invasive species. Monitoring will be conducted every year from 2013 through 2015, and every other following year, in accordance with the seasonal timeframe presented. All monitoring will use aerial orthophotographs to support the mapping of invasive plant populations in the field. Data concerning the locations of all identified invasive species will be collected using a Global Positioning System (GPS) unit.
- 6. Mussels will also be monitored for during April September monthly rakings of the Badger and Rapide Croche development trashracks. The trashracks at both developments are cleaned using a long special-purpose rake, offering an opportunity to monitor for the invasive mussels. Eurasian water milfoil will be monitored every fourth year in accordance with field procedures, sampling tools, and data analysis, and reporting protocols of the WDNR. A cumulative occurrence map will be produced each year of monitoring that includes the locations of all detected invasive species that year.
- 7. The licensee's Plan provides for measures to increase public awareness and education of invasive species in the project area. The licensee will post a WDNR invasive species sign at the new Rapide Croche impoundment boat landing, in addition to the existing WDNR invasive species sign at the City boat landing (Riverside Marina) upstream of Badger Dam. The licensee will also post signs for Viral Hemorrhagic Septicemia (VHS) at the two boat landings, using current WDNR signage graphics to alert anglers and boaters of this deadly infectious fish disease. The licensee will provide

invasive species brochures and publications at its customer service office. The licensee's Plan outlines coordination with the Outagamie County Highway Department and its highway maintenance staff concerning the presence of any of the listed invasive species on highway lands.

- 8. The licensee's Plan provides for the control of the spread of invasive species through Adaptive Management practices in consultation with WDNR or the local invasive species coordinator of the University of Wisconsin Extension or Outagamie County. The Plan outlines the procedures for the Adaptive Management strategy that will be followed during each monitoring year. The Plan provides an extensive summary of measures, compiled from the best management practices for the control of each invasive species.
- 9. The licensee's Plan provides for the submittal of a monitoring report to the WDNR Coordinator by December 20 of each monitoring year. The report is to include narrative accounts of any detected presence of the listed invasive species, supplemented by an orthophotograph-based map showing the relevant locations. The map will also show the locations of the aquatic Eurasian water milfoil monitoring, as well as labels for roads and other features to assist in orientation and use. Population limits or locations of invasive species are to be based on Geographic Information System (GIS) coordinates. The monitoring reports will also include counts of the number brochures and publications handed-out to the public.

AGENCY CONSULTATION

10. The licensee provided the draft invasive species monitoring and control plan to the WDNR and the U.S. Fish and Wildlife Service on January 12, 2012, for review and comment. All comments and recommendations were addressed in email correspondences and during a teleconference held on February 29, 2012.

DISCUSSION

11. The licensee's Plan proposes to submit a monitoring report to the WDNR Coordinator by December 20 of each monitoring year. A copy of the monitoring report should also be submitted to the U.S. Fish and Wildlife Service for their review and comment. In order to keep the Commission apprised of the progress of the licensee's invasive species monitoring and control plan program, the licensee shall file a report with the Commission, for each year in which monitoring occurs. The licensee should allow the resource agencies a minimum of 30 days to provide review and comment on the monitoring report before filing the report with the Commission. The monitoring report, along with any comments and recommendations by the resource agencies, shall be filed with the Commission by January 31, of the year following monitoring.

12. The licensee's invasive species monitoring and control plan, filed March 30, 2012, fulfills the requirements of license article 401 and WDNR WQC Condition No. 8, and, as modified, should be approved.

The Director orders:

- (A) The City of Kaukauna, Wisconsin's (licensee) invasive species monitoring and control plan, filed March 30, 2012, pursuant to license article 401 and Wisconsin Department of Natural Resources' Water Quality Certification Condition No. 8, as modified by paragraph (B), is approved.
- (B) The licensee shall conduct its initial monitoring survey for invasive species in 2013, with subsequent annual surveys to be conducted in 2014 and 2015, and every other following year. The licensee shall file the initial annual monitoring report with the Wisconsin Department of Natural Resources and the U.S. Fish and Wildlife Service by December 20, 2013, with subsequent annual monitoring reports in 2014 and 2015. The licensee shall allow the resource agencies a minimum of 30 days to provide comments and/or recommendations on the reports. Each annual monitoring report should be filed with the Commission including any comments and/or recommendations from the resource agencies and the licensee's response to the agency comments by January 31, 2014, with subsequent annual monitoring reports in 2015 and 2016. If the licensee does not adopt a recommendation, the report shall include the licensee's reasons, based on project-specific information. The Commission reserves the right to require modifications to the monitoring and control plan based on the licensee's monitoring reports or new information, as it becomes available.
- (C) This order constitutes final agency action. Requests for rehearing by the Commission may be filed within 30 days of the date of issuance, as provided in section 313(a) of the Federal Power Act, 16 U.S.C. § 8251 (2006), and by the Commission's regulations at 18 C.F.R. § 385.713 (2011). The filing of a request for rehearing does not operate as a stay of the effective date of this order, or of any other date specified in this order. The licensee's failure to file a request for rehearing shall constitute acceptance of this order.

Thomas J. LoVullo Chief, Aquatic Resources Branch Division of Hydropower Administration and Compliance



Invasive Species Monitoring and Control Report

Badger-Rapide Croche Hydroelectric Project

FERC Project No. 2677

Lower Fox River
Outagamie County, Wisconsin

Prepared for



Kaukauna, Wisconsin

Prepared by



October 2013

COPYRIGHT © 2013 BY KAUKAUNA UTILITIES

Table of Contents

	Page				
1.	Introduction				
2.	Monitoring Requirements				
3.	2013 Field Monitoring				
	A. Monitoring Area				
4.	Invasive Species Control				
5.	Public Awareness and Education				
Appe l	ndices Field Monitoring Maps				
В	Transmission of BMP Manual				
С	Qualified Invasive Species Control Consultants				
Table	s				
1	Badger-Rapide Croche Invasive Species Annual Monitoring Schedule1				

1. Introduction

On May 18, 2011 the FERC issued a new license to Kaukauna Utilities (KU) for the Badger-Rapide Croche Hydroelectric Project (FERC Project No. 2677). This license required the filing of certain plans for FERC approval in consultation with the U.S. Fish and Wildlife Service (FWS) and the Wisconsin Department of Natural Resources (WDNR) under the FERC License Article 401. These plans covered a number of Section 401 Water Quality Certification conditions imposed by the WDNR, of which Condition 8 specified that KU develop an invasive species monitoring and control plan.

This plan was prepared in March 2012 in consultation with the agencies and approved by the FERC on June 6, 2012. The plan included field monitoring formats for certain invasive species and this report is the first completed in compliance with License Article 401. It presents the results of 2013 field work and other compliance measures taken by KU.

2. Monitoring Requirements

Invasive species monitoring requirements are summarized in Table 1.

Table 1. Badger-Rapide Croche Invasive Species Annual Monitoring Schedule

Species		Monitoring Timeframe	Method*
a.	Japanese knotweed (Fallopia japonica)	July	Р
b.	Garlic mustard (Alliaria petiolata)	May	Р
C.	Buckthorn (Rhamnus cathartica)	May	Р
d.	Purple loosestrife (Lythrum salicaria)	July	В
e.	Reed canary grass (Phalaris arundinacea)	May	В,Р
f.	Common reed (Phragmites australis)	May-June	В
g.	Dreissenid mussels (3 spp.)	May-July	0

^{*} B = boat; P = pedestrian; O = other

The other method referred to in Table 1 is raking of the trash racks on hydroelectric plant intakes by KU personnel.

In accordance with the FERC order approving the invasive species monitoring plan, Eurasian Water Milfoil will be monitored every fourth year, beginning in 2017, using field procedures, tools, data analysis and protocols of the WDNR.

3. 2013 Field Monitoring

A. Monitoring Area

The monitoring area for invasive species includes river, shoreline and lands within the project boundary of the Badger-Rapide Croche Project (see Appendix A). The total reach of river covered by this monitoring work is about 6 miles; an intervening reach of about 1.5 miles between the Badger plant discharge and the upstream limit of the Rapide Croche impoundment is within the project boundary of the KU City Hydroelectric Project, which is not subject to this monitoring effort.



Generally, areas monitored for invasive species include:

- The Kaukauna Dam impoundment (including power intake trash racks)
- The Fox River bypass reach and power canal for the Badger plant
- · The discharge area downstream of Badger
- Power transmission line right-of-way from Badger to Rapide Croche plants
- The Rapide Croche impoundment (including power intake trash racks)
- Rapide Croche Park, covering about 5 acres on the south bank of the Fox River
- The 2-acre area for the new Rapide Croche boat landing

At the Project, the Fox River lies within a moderately deep valley of limited floodplain area. Except within the urbanized and industrial area of central Kaukauna, forest covers the valley slopes, with grades of 15 to 30 percent or more. Dominant trees include northern red oak, white oak, red maple, hickory, basswood and ironwood, with silver maple, cottonwood, ash, box elder and black willow more common along the river's edge. This edge habitat is often crowded with dense brush that includes chokecherry, red osier dogwood, American black currant, Eurasian honeysuckle and buckthorn.

In 2012 the Badger power canal was de-watered for the construction of the new Badger plant, which activity also involved replacement of power canal masonry as well as grading and other construction disturbance in adjacent project areas. Therefore, these areas were not subject to invasive species surveys this year.

B. Results

Invasive plant monitoring was performed on June 4 through 6 and July 9, 2013. Project areas accessible on foot around the Badger plant, the new Rapide Croche boat landing and Rapide Croche Park were toured, while impoundment shorelines were accessed via canoe. The transmission line right-of-way was toured by vehicle.

Reference maps using 1"=300' (1:3600) scaled orthophotos were used for way-finding and notation, while invasive plant locations were surveyed using a Geo Trimble XH hand-held GPS unit. Satellite reception during field work was generally good, and we were able to post-process the data files to an accuracy of within 25 feet.

Of the invasive plants in Table 1, garlic mustard, buckthorn, reed canary grass and purple loosestrife were documented within the monitoring limits. No Japanese knotweed or common reed was found. The most prevalent species was buckthorn, which occurred along northern and southern river banks throughout the project. Spot occurrences of one to several mature shrubs were common, interspersed with naturalized Eurasian honeysuckle (*Lonicera x bella*) and red osier dogwood. These two species of brush appeared to be competitively excluding buckthorn by overgrowing it in many locations. In other riverbank areas, however, continuous, narrow populations of mature buckthorn were noted along the shoreline and are mapped as lines in Appendix A.



Purple loosestrife was comparatively uncommon, probably due to low light levels along the steep, brushy river banks. It was usually found as scattered plants in level, open areas of herbaceous vegetation that included emergent wetlands or mown or rip-rapped areas adjacent to residences. Most plants found appeared to be mature specimens more than a year old. A few young plants were noted growing from the crevices of logs or driftwood lodged against the shoreline.

Reed canary grass was found as either isolated tufts in rip-rap and canopy gaps beneath shoreline shrubbery, or as continuous populations occupying wet, exposed shorelines. Populations were also found within the transmission line right-of-way, although it should be noted that these areas are subjected to regular mowing. Overall, the occurrence of reed canary grass was substantially lower than in many riparian areas of southern Wisconsin, probably due to shading and the relatively limited amount of wet habitat provided by the steep banks of the Fox River.

Garlic mustard was infrequent along the shoreline, but an infestation with varying degrees of cover was mapped at Rapide Croche Park (Appendix A). A total of about 2.5 acres had cover varying from 10 percent to 100 percent. The area of 100 percent cover was on a moist terrace about 100 feet wide and 500 feet long close to the river, at the base of a steep wooded slope. Ten spot infestations were mapped at the bases of large oak trees. This type of invasion is from arboreal mammals (probably raccoons) who disperse the seeds from between their toes when they climb the tree for a day roost. It is one of the most common deep woodland invasion vectors for this weed. The garlic mustard infestation at the park will be controlled beginning in 2014(see Section 4).

Monitoring for Dreissenid mussels was done by KU personnel only at the Rapide Croche plant, since the new Badger plant was under construction. Monitoring was done by trash rack cleaning, with few occurrences noted. Zebra mussels have been noted at the project before and are common in the river. According to KU personnel, mussels usually pass through the hydroelectric units and don't accumulate on the trash racks because of intake velocity. They are usually limited to the corners of the racks, where velocity is low enough for the veligers (mussel larvae) to attach. Similarly, mussels don't effect operations because of the high water velocities within the intakes and units. KU dewaters their units every other year for maintenance and mussels have never been found in these locations.

4. Invasive Species Control

On behalf of KU, Mead & Hunt coordinated with staff of the UW Extension in Brown County in an effort to identify qualified invasive plant control consultants in the Fox Valley region. Specialized consultants are essential to many invasive species control programs because of they combine knowledge of the natural history of the target species with the necessary licensing and skills in the use of the pesticides often required. All firms and individuals identified were interviewed via telephone to gauge their experience, qualifications, interest and availability to work in the Kaukauna area. The firms are listed in Appendix C. Based on the results of this year's monitoring, Mead & Hunt recommended to KU that efforts be made to control the garlic mustard infestation at Rapide Croche Park. The park contains a relatively high quality southern mesic hardwood forest of oak, hickory, maple and basswood with native understory herbs that include false Solomon's seal, May apple, jack-in-the-pulpit, Virginia waterleaf, trout lily, geranium, rue anemone, hepatica, trillium, bloodroot, graceful sedge and rosy sedge. KU has contacted Prairie Nursery



and will be meeting with a representative of that firm this fall to initiate planning for control efforts to commence in the spring of 2014.

5. Public Awareness and Education

As part of this monitoring program, KU has taken measures to increase public awareness, including posting of WDNR invasive species and viral hemorrhagic septicemia (VHS) signs at the City boat landing. The WDNR advisory signs will also be posted at the new Rapide Croche boat landing upon its completion in 2014.

KU has also provided a range of informative pamphlets and information sheets to the public at its main office on Island Street in Kaukauna. The following publications have been made available:

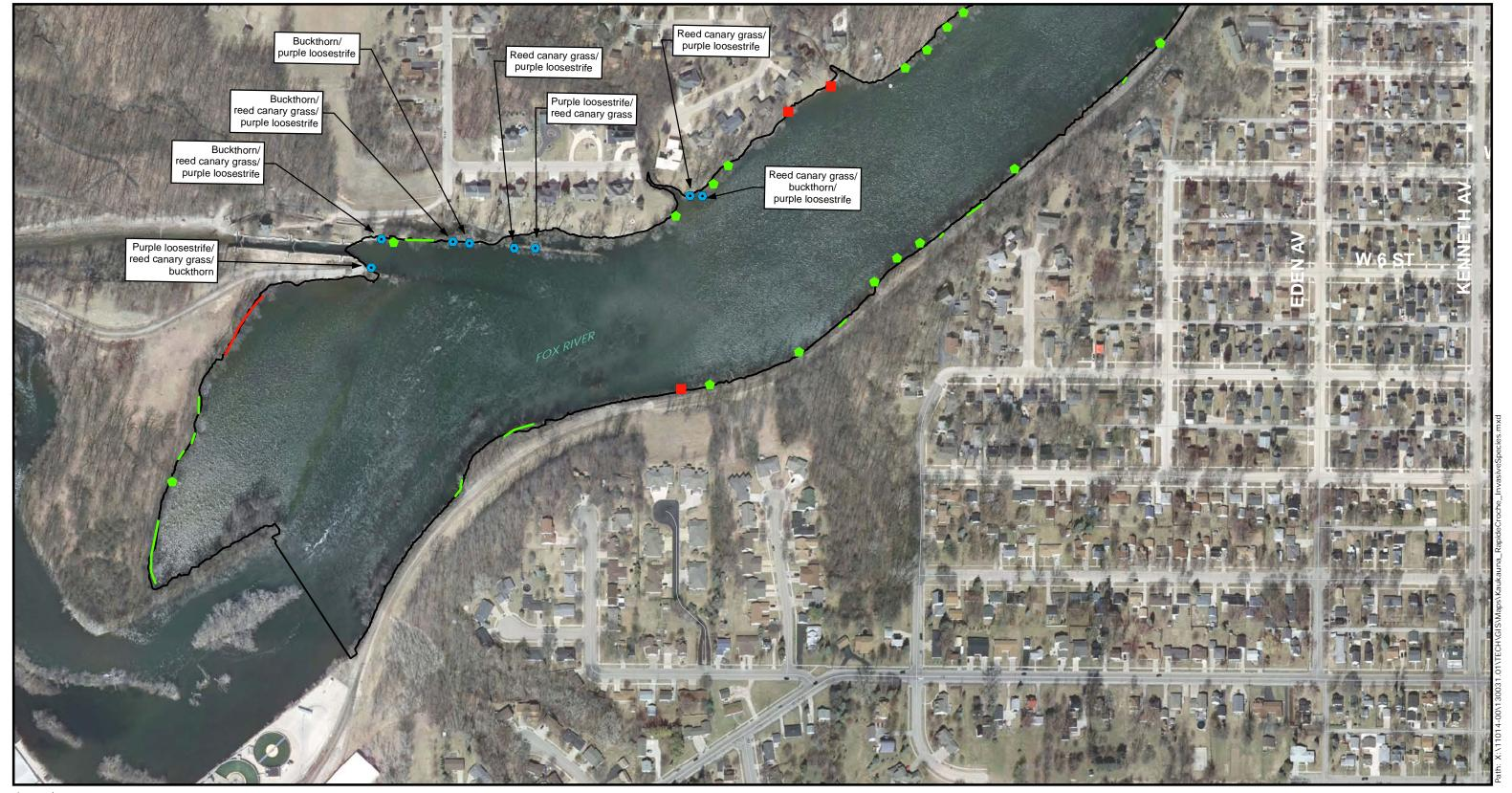
- a. Stop Aquatic Hitchhikers, UW Cooperative Extension CBCW brochure WT-801
- b. Zebra Mussels Boaters Guide, UW Cooperative Extension CBCW brochure WT-383
- c. Regulated Aquatic Invasive Plants in WI, UW Cooperative Extension Fact Sheet WT-960
- d. Purple Loosestrife, UW Cooperative Extension CBCW brochure WI-799
- e. Japanese Knotweed, UW Cooperative Extension CBCW brochure ER-657
- f. The Facts on Eurasian Water Milfoil, UW Cooperative Extension PUB-WT-781 2004
- g. Common and Glossy Buckthorn, DNR PUB FR-216 2007
- h. Invasive Exotic Shrub Honeysuckles, DNR PUB FR-448 2009
- g. NR 40 Regulated Exotic Plant List from: http://dnr.wi.gov/topic/Invasives/documents/NR40plantlist.pdf
- h. Garlic Mustard (Alliaria petiolata), DNR PUB-FR-350-2006

According to KU staff who periodically re-supply the pamphlet area, 36 of the publications have been taken by customers as of October 3, 2013. This included 13 purple loosestrife brochures, 9 of the aquatic hitchhiker publication, 8 of the Japanese knotweed brochure and 6 of the zebra mussel brochure.



Appendix A.	Field Monitoring Maps	

Badger/Rapide-Croche Dams Monitoring Locations





Spot Occurrences Buckthorn

▲ Garlic mustard

Purple loosestrife

Reed canary grass Multiple Species Occurrences

Populations

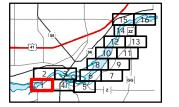
Buckthorn

Multiple species occurrences

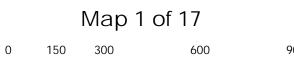
Purple loosestrife Reed canary grass

Invasive Species Monitoring Areas Monitoring Area Non-Project Area

Map Notes:









Badger/Rapide-Croche Dams Monitoring Locations



Spot Occurrences Buckthorn

▲ Garlic mustard

Purple loosestrife

Reed canary grass Multiple Species Occurrences

Buckthorn

Invasive Species Monitoring Areas Monitoring Area Non-Project Area Purple loosestrife

Reed canary grass

Multiple species occurrences

Map Notes:

Image base from the Wisconsin Regional Orthophotography Consortium (WROC), 2010. Field work conducted June 4 - 6 and July 9, 2013.





Map 2 of 17



Badger/Rapide-Croche Dams Monitoring Locations





Spot Occurrences Buckthorn

▲ Garlic mustard

Purple loosestrife

Reed canary grass Multiple Species Occurrences

Populations

Buckthorn Purple loosestrife

Reed canary grass

Multiple species occurrences

Invasive Species Monitoring Areas Monitoring Area

Non-Project Area

Image base from the Wisconsin Regional Orthophotography Consortium (WROC), 2010. Field work conducted June 4 - 6 and July 9, 2013.

Map Notes:





Map 3 of 17



Badger/Rapide-Croche Dams Monitoring Locations



Legend

Spot Occurrences Buckthorn

Purple loosestrife

Reed canary grass Multiple Species Occurrences

Purple loosestrife

Buckthorn

Reed canary grass

Multiple species occurrences

Invasive Species Monitoring Areas Monitoring Area

Non-Project Area









Badger/Rapide-Croche Dams Monitoring Locations



Spot Occurrences Buckthorn

Reed canary grass

▲ Garlic mustard Purple loosestrife

Multiple Species Occurrences

Populations

Buckthorn

Reed canary grass

Multiple species occurrences

Invasive Species Monitoring Areas Monitoring Area Non-Project Area Purple loosestrife

Map Notes:

Image base from the Wisconsin Regional Orthophotography Consortium (WROC), 2010. Field work conducted June 4 - 6 and July 9, 2013.





Map 5 of 17



Badger/Rapide-Croche Dams Monitoring Locations





Spot Occurrences Buckthorn

▲ Garlic mustard

 Purple loosestrife Reed canary grass

Multiple Species Occurrences

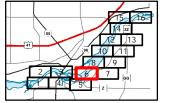
Buckthorn Purple loosestrife

> Reed canary grass Multiple species occurrences

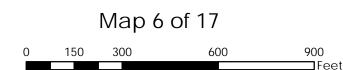
Invasive Species Monitoring Areas

Monitoring Area Non-Project Area

Map Notes:













Spot Occurrences Buckthorn

▲ Garlic mustard

Purple loosestrife

Reed canary grass

Reed canary grass Multiple species occurrences Multiple Species Occurrences

Buckthorn

Purple loosestrife

Invasive Species Monitoring Areas Monitoring Area

Non-Project Area

Image base from the Wisconsin Regional Orthophotography Consortium (WROC), 2010. Field work conducted June 4 - 6 and July 9, 2013.

Map Notes:











Reed canary grass

Multiple Species Occurrences

Populations Invasive Species Monitor

Buckthorn Monitoring Area

Purple loosestrife Non-Project Area

Reed canary grass

Multiple species occurrences

Map Notes:











Spot Occurrences Buckthorn

▲ Garlic mustard

 Purple loosestrife Reed canary grass

Multiple Species Occurrences

Reed canary grass

Multiple species occurrences

Purple loosestrife

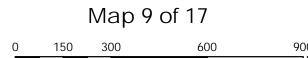
Populations Buckthorn

Invasive Species Monitoring Areas Monitoring Area Non-Project Area

Map Notes:

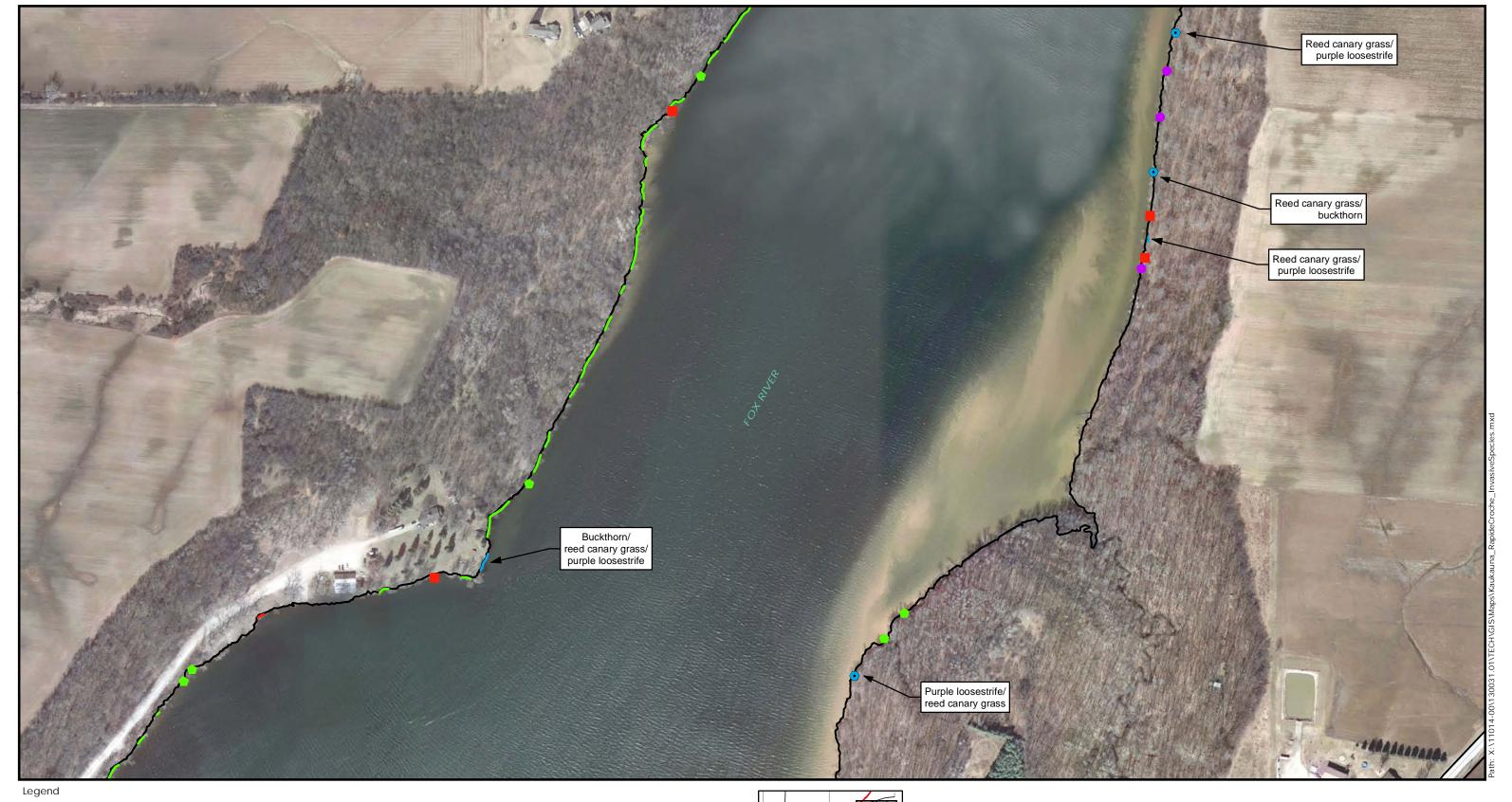








Badger/Rapide-Croche Dams Monitoring Locations



Spot Occurrences Buckthorn Garlic mustard Purple loosestrife Reed canary grass Multiple Species Occurrences

Populations Invasive Species Monitoring Areas

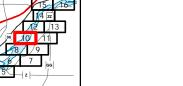
Buckthorn Monitoring Area

Purple loosestrife Non-Project Area

Reed canary grass

Multiple species occurrences

Map Notes:







Badger/Rapide-Croche Dams Monitoring Locations





Spot Occurrences Buckthorn

▲ Garlic mustard

Purple loosestrife

Reed canary grass Multiple Species Occurrences

Reed canary grass Multiple species occurrences

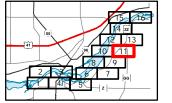
Buckthorn

Purple loosestrife

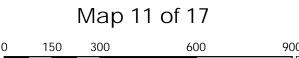
Monitoring Area

Invasive Species Monitoring Areas Non-Project Area

Map Notes:

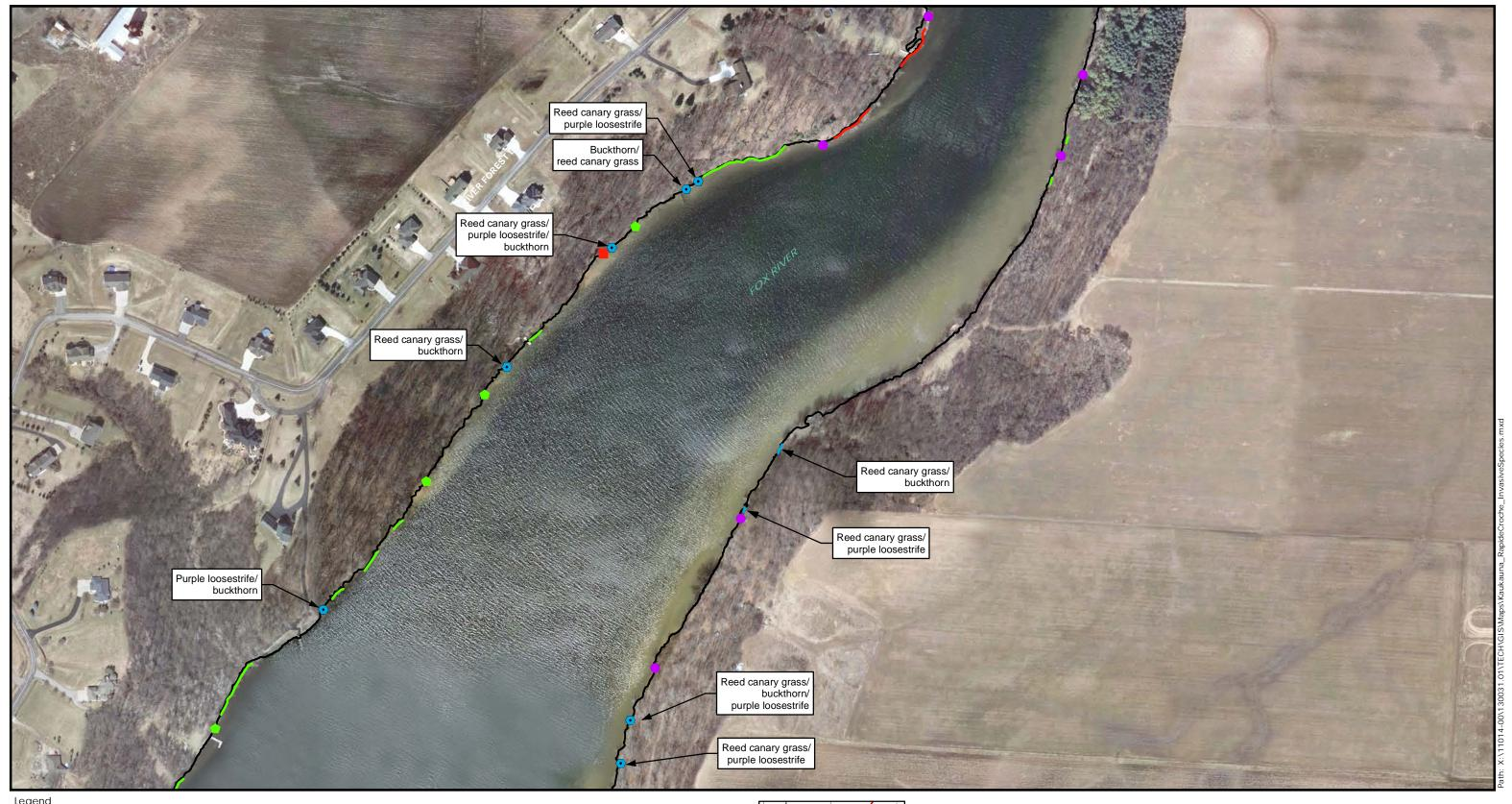








Badger/Rapide-Croche Dams Monitoring Locations





Spot Occurrences Buckthorn

▲ Garlic mustard

Purple loosestrife

Reed canary grass

Reed canary grass Multiple species occurrences Multiple Species Occurrences

Populations Buckthorn

Invasive Species Monitoring Areas Monitoring Area // Non-Project Area Purple loosestrife

Map Notes:

Image base from the Wisconsin Regional Orthophotography Consortium (WROC), 2010. Field work conducted June 4 - 6 and July 9, 2013.





Map 12 of 17





Spot Occurrences Buckthorn

Garlic mustard

Purple loosestrife

Reed canary grass Multiple Species Occurrences

Reed canary grass Multiple species occurrences

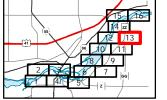
Purple loosestrife

Buckthorn

Invasive Species Monitoring Areas Monitoring Area Non-Project Area

Map Notes:

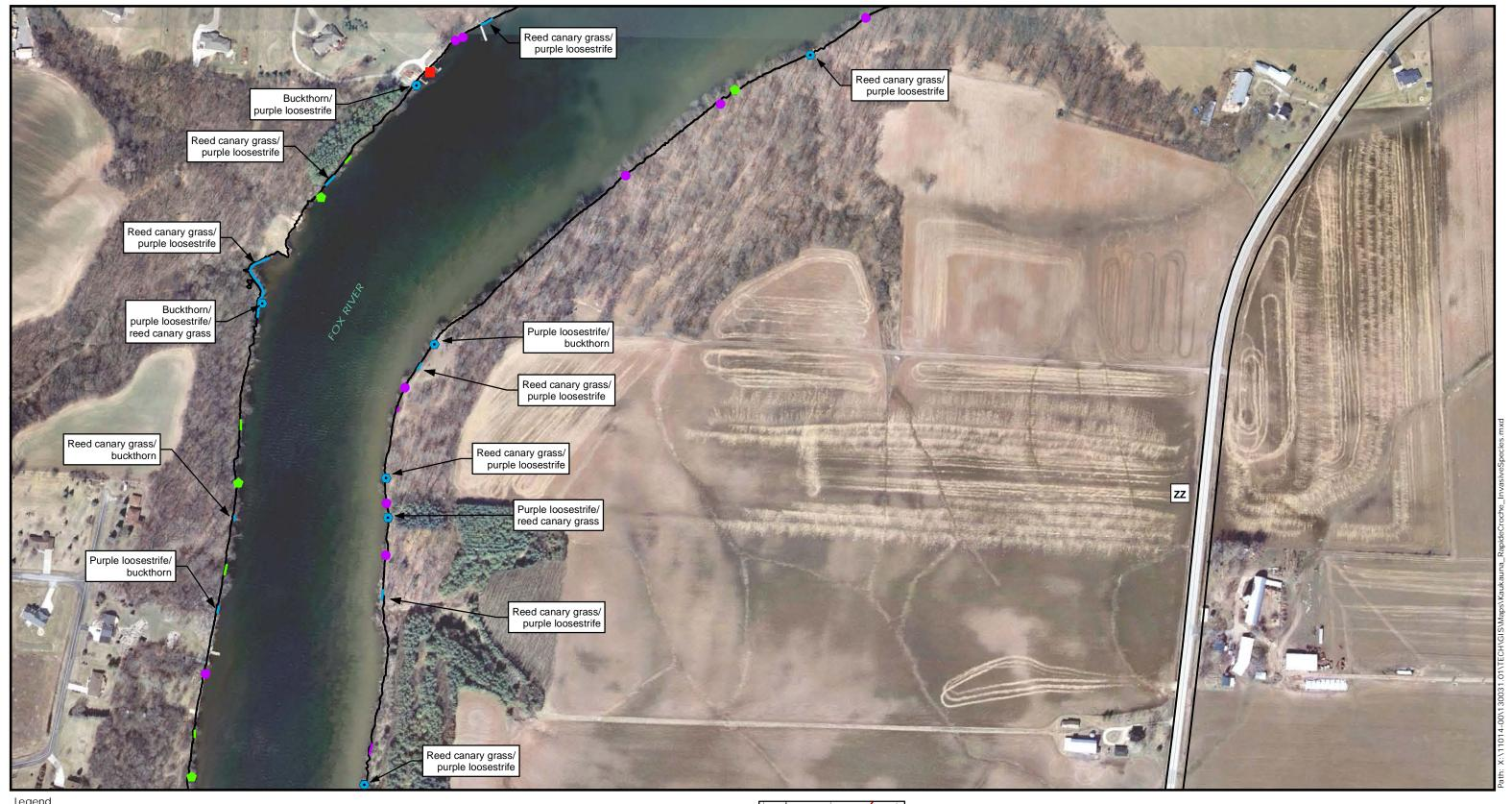
Image base from the Wisconsin Regional Orthophotography Consortium (WROC), 2010. Field work conducted June 4 - 6 and July 9, 2013.





Map 13 of 17







Spot Occurrences Buckthorn

▲ Garlic mustard

 Purple loosestrife Reed canary grass

Multiple Species Occurrences

Populations Buckthorn

Purple loosestrife

Reed canary grass

Multiple species occurrences

Invasive Species Monitoring Areas Monitoring Area Non-Project Area

Image base from the Wisconsin Regional Orthophotography Consortium (WROC), 2010. Field work conducted June 4 - 6 and July 9, 2013.

Map Notes:

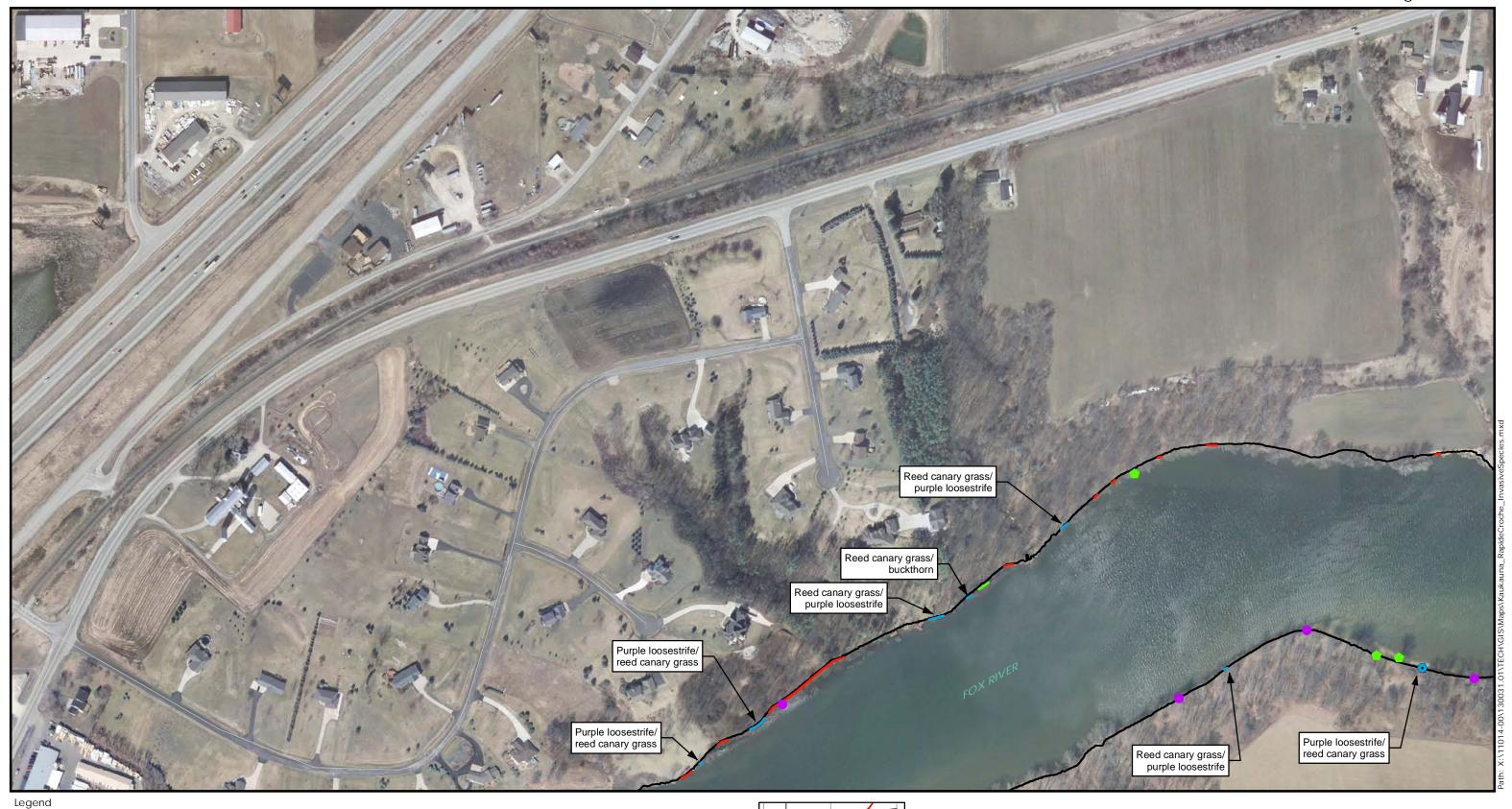




Map 14 of 17



Badger/Rapide-Croche Dams Monitoring Locations





Buckthorn

▲ Garlic mustard

Purple loosestrife

Reed canary grass Multiple Species Occurrences

Populations Buckthorn

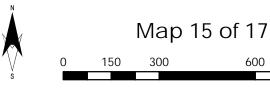
Reed canary grass

Multiple species occurrences

Invasive Species Monitoring Areas Monitoring Area Non-Project Area Purple loosestrife

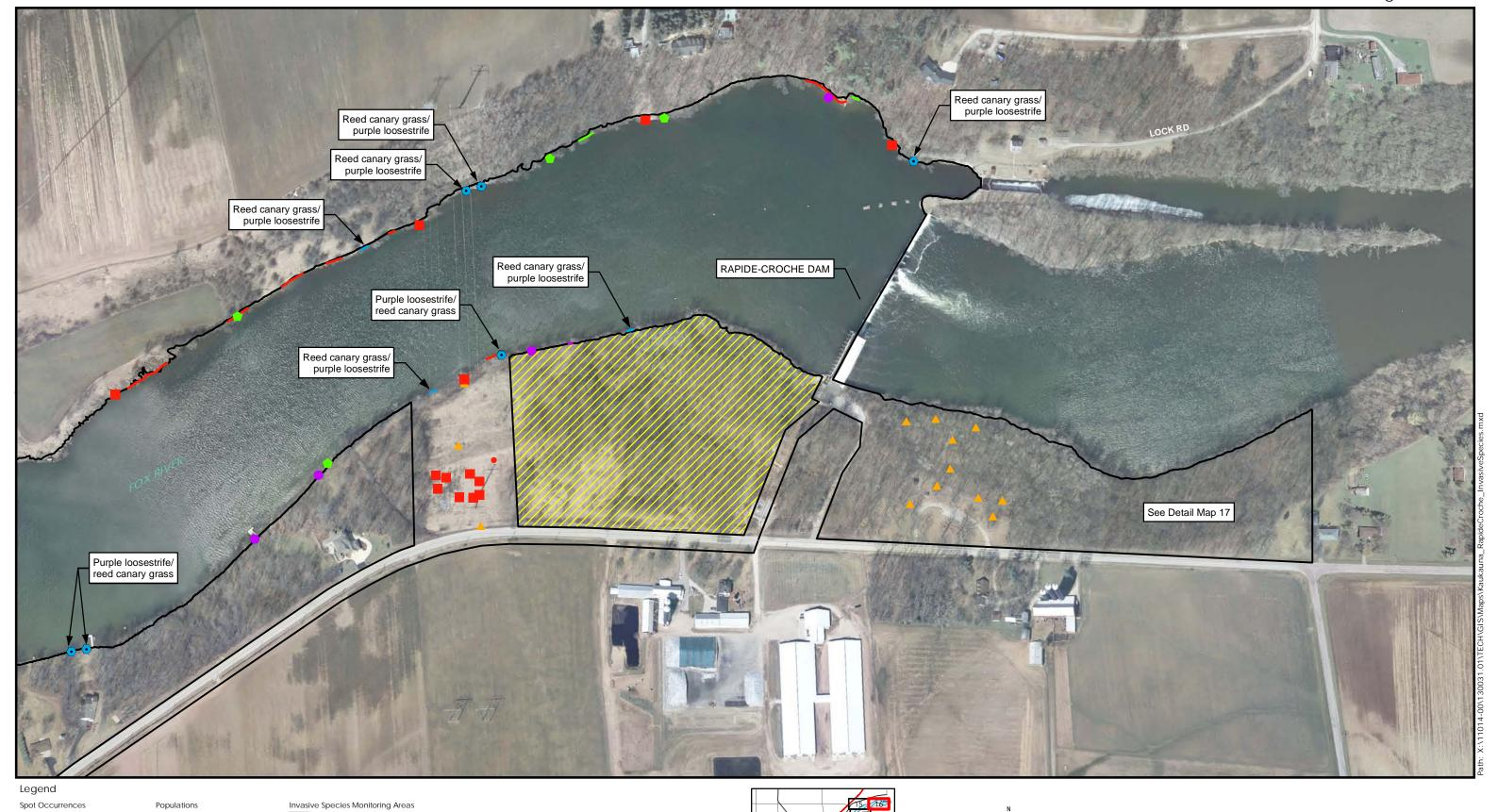
Map Notes:





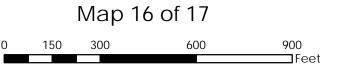


Badger/Rapide-Croche Dams Monitoring Locations



Multiple Species Occurrences



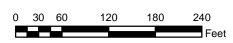






Invasive Species Area of Interest

Rapide - Croche Park







Appendix B.	Transmission of BMP Manual	

Perry Rossa

From: Perry Rossa

Sent: Wednesday, April 10, 2013 12:56 PM

To: 'Al.Geurts@outagamie.org'

Cc: 'Paul.Sponholz@outagamie.org'; 'Dan.Nejedlo@outagamie.org';

'Randy.Roloff@outagamie.org'; 'Shari.Wojciehowski@outagamie.org'; Arie DeWaal; Mike

Pedersen (MPedersen@ku-wi.org) (MPedersen@ku-wi.org)

Subject: Invasive Plant Species Manual of Control Methods in Transportation Right-of-ways

Attachments: ROW-Manual BMPs for Invasive Plant Species.pdf

Good Afternoon, Mr. Geurts,

On behalf of Kaukauna Utilities, we are coordinating with you to transmit the attached Transportation Right-of-Way manual concerning control methods for invasive plant species. This is for Kaukauna Utilities' compliance with the Federal operations license for the Badger and Rapide Croche hydroelectric facilities on the Fox River, which transmit electricity via a utility within your Highway ZZ right-of-way on the south bank of the Fox River.

No action is required on your part, other than receipt and consideration of the attached manual's Best Management Practices. The resource agencies we coordinated with during the licensing procedures considered it of value that you have access to this document. On the advice of your assistant Shari, I have copied your Field Operations Manager, Mr. Sponholz, and Patrol Superintendents, Messrs. Nejedlo and Roloff. Shari told me that the Highway ZZ right-of-way is within Mr. Roloff's area.

We will be monitoring the project area of the Badger and Rapide Croche projects for invasive plant species, including the Highway ZZ right of way, beginning this May. Should control of any invasive plant species be deemed necessary by the agencies within your right-of-way, we will contact your prior to this undertaking.

Thank you for your consideration. Please contact me if you have any questions.

Perry Rossa | Project Scientist

Mead & Hunt, Inc | M & H Architecture, Inc | 6501 Watts Road | Madison, WI 53719

Main: 608-273-6380 | Mobile: 608-577-2358 | perry.rossa@meadhunt.com | www.meadhunt.com

Appendix C.	Qualified Invasive Species Control Consultants

Kaukauna Utilities Reference list of qualified invasive plant control contractors

Prairie Nursery
Contact: Neil Diboll
W7262 Dover Ct.
Westfield, WI 53964
1-800-476-9453
http://www.prairienursery.com/store/contact_us.html

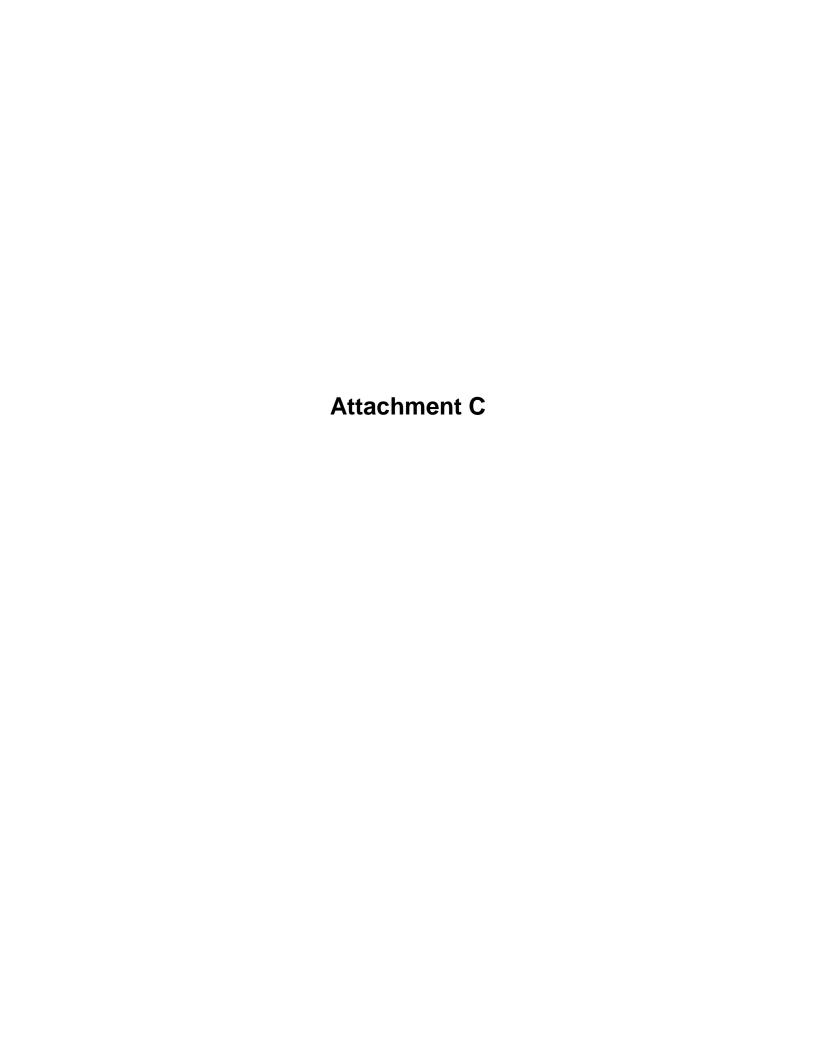
Endeavor Environmental Services Contact: Joe Ramcheck 2280 Salscheider Ct. Green Bay, WI 54313 (920) 437-2997

Midwest Prairies, LLC
Contact: Ron Martin
10651 N Charley Bluff Rd
Milton, WI 53563
(608) 868-3169
http://www.midwestprairies.com

Dare Ecosystem Management
Contact: Jason Dare
N3935 Liberty St.
Sullivan, WI 53178
(262) 582-3051
http://www.dareecosystemmanagement.com/contact.html

Integrated Restorations, LLC Contact: Craig Annen 228 S Park St.

Belleville, WI 53508 (608) 424-6997



The following pages present the results of the consultation efforts with the U.S. Fish & Wildlife Service (USFWS) and the Wisconsin Department of Natural Resources (WDNR). The USFWS indicated that they would not be providing comments on the Invasive Species Monitoring Report (Report).

The WDNR indicated that the Report was a good example of integration into the WDNR's SWIMS database for data collection and tracking and recommended training for KU staff or its consultant on using the SWIMS data entry forms and the use of the SWIMS database as a means to track future monitoring activities. Staff from Mead & Hunt (KU's consultant) participated in the WDNR's SWIMS training on January 16, 2014. The SWIMS program will be incorporated into future invasive species monitoring and control programs beginning in 2014.

From: Perry Rossa

Sent: Monday, November 04, 2013 9:04 AM

To: Laatsch, Cheryl - DNR (Cheryl.Laatsch@Wisconsin.gov); Nick_Utrup@fws.gov
Cc: Mike Pedersen@ku-wi.org) (MPedersen@ku-wi.org); Arie DeWaal

Subject: Badger-Rapide Croche Invasive Species Monitoring Report, FERC Project no. 2677 (Fox-

River)

Attachments: 131030A.pdf

Good Morning,

Attached for your review is the 2013 invasive species monitoring report for the above-referenced project. Please provide any comments within 30 days, so that we may transmit to the FERC in accordance with the license.

Thanks for your attention to our project. Please feel free to call me at either number below if you have questions.

Perry Rossa | PWS, PH

Mead & Hunt, Inc | M & H Architecture, Inc | 6501 Watts Road | Madison, WI 53719

Main: 608-273-6380 | Mobile: 608-577-2358 |

perry.rossa@meadhunt.com | www.meadhunt.com

From: Laatsch, Cheryl - DNR < Cheryl. Laatsch@wisconsin.gov>

Sent: Wednesday, November 13, 2013 9:17 AM

To: Perry Rossa

Subject: Badger AIS reports, DNR comments

Hi Perry - Please let me know if you would like to discuss our comments. Thanks

KU Bader-Rapid Croche project 2677 dated 10-2013-

This report identified populations of species that will be targeted for agency management in 2014. This report is also a good example of integration into the SWIMS database for data collection and tracking. We would like to see KU facility trained on using the SWIMS data entry forms for AIS and use the SWIMS database as a means to track future monitoring of the populations in the extent of their project areas. We would like to see each population GPS's and tracked yearly with indications of management actions taken in future year's reports and this information also transferred into the SWIMS database. It would also be great if KU could provide information on observations of any other non-native invasive species and use already established DNR forms to track all other species observations.

Cheryl Laatsch
Statewide FERC Coordinator
Wisconsin Dept of Natural Resources
N7725 Hwy 28
Horicon WI 53032
(T) 920–387–7869 (Fax) 920–387–7888
Cheryl.laatsch@wisconsin.gov

From:

Perry Rossa

Sent:

Monday, December 02, 2013 8:58 AM

To:

Brauna Hartzell; Erica King

Cc:

Arie DeWaal

Subject: Attachments: EW: swims database training swims database training.ics

Hi Brauna, Erica,

I contacted Cheryl Laatsch today to ask about her request to follow SWIMS-congruent procedures for next year's invasives survey at Kaukauna (Badger/Rapide Croche). She has arranged a webinar (attached schedule) with Jen Filbert (DNR Central Office). Their intent is to give us a method that will enable us to collect data to go into their statewide database. Cheryl said that we could probably collect the data with a smartphone, vs. a GPS, as they are more concerned with building the database than ultra-accurate field mapping.

Perry Rossa | PWS, PH

Mead & Hunt, Inc | M & H Architecture, Inc | 6501 Watts Road | Madison, WI 53719

Main: 608-273-6380 | Mobile: 608-577-2358 | perry.rossa@meadhunt.com | www.meadhunt.com

Subject: swims database training

Location: Live Meeting

Start: Thu 1/16/2014 2:00 PM **End:** Thu 1/16/2014 4:00 PM

Recurrence: (none)

Meeting Status: Not yet responded

Organizer: Laatsch, Cheryl - DNR

Jen and Cheryl will help get Perry set up and trained.

Cheryl Laatsch has invited you to attend an online meeting using Microsoft® Office Live Meeting service.

Join the meeting

AUDIO INFORMATION

Computer Audio

To use computer audio, you need speakers and a microphone, or a headset.

FIRST-TIME USERS

To save time before the meeting, check your system to make sure it is ready to use Office Live Meeting.

TROUBLESHOOTING

Unable to join the meeting? Follow these steps:

- Copy this address and paste into your web browser: https://www.livemeeting.com/cc/widnr_secondary//join
- 2. Copy and paste the required information:

Meeting ID: 38M6J7 Entry Code: R[{-KJk3P

Location: https://www.livemeeting.com/cc/widnr_secondary/

If you still cannot enter the meeting, contact support.

NOTICE

Office Live Meeting can be used to record meetings. By participating in this meeting, you agree that your communications may be monitored or recorded at any time during the meeting.

From: Perry Rossa

Sent: Tuesday, December 17, 2013 10:03 AM

To: Utrup, Nick Cc: Arie DeWaal

Subject: RE: Badger - Rapide Croche Hydroelectric Project, FERC 2677, Fox River, WI: Invasive

Species Monitoring Report

Thanks, Nick.

Perry Rossa | PWS, PH

Mead & Hunt, Inc | M & H Architecture, Inc | 10700 West Research Drive, Suite 155 | Wauwatosa, WI 53226

Main: 414-935-4250 | Mobile: 608-577-2358 | perry.rossa@meadhunt.com | www.meadhunt.com

From: Utrup, Nick [mailto:nick_utrup@fws.gov]
Sent: Monday, December 16, 2013 7:59 AM

To: Perry Rossa

Subject: Re: Badger - Rapide Croche Hydroelectric Project, FERC 2677, Fox River, WI: Invasive Species Monitoring Report

Hi Perry,

The USFWS will not be providing any comments on the Invasive Species Monitoring Report. Thank you for allowing us the opportunity to provide comments.

Nick

Nicholas J. Utrup U.S. Fish and Wildlife Service Wisconsin/Minnesota Ecological Services Field Office 4101 American Boulevard East Bloomington, MN 55425

Office: 612-725-3548 Ext. 2204

Cell: 920-530-9937
FAX: 612-725-3609
Email: Nick Utrup@fws.gov

Hello Nick,

A few weeks ago we transmitted a copy of the above report to you for comment and I'm just getting in touch to see if you've have time to review and have any comments or questions. The report is due to the FERC on December 20. Please feel free to call, or otherwise reply by e-mail.

Perry Rossa | PWS, PH

Mead & Hunt, Inc | M & H Architecture, Inc | 6501 Watts Road | Madison, WI 53719

Main: 608-273-6380 | Mobile: 608-577-2358 |

perry.rossa@meadhunt.com | www.meadhunt.com

Confidentiality statement:

This e-mail message, including any attachments, is intended only for the use of the recipient(s) and may contain privileged and confidential information, including information that is protected under the HIPAA

privacy rules. Any unauthorized review, disclosure, copying, distribution or use is prohibited. If you have received this e-mail by mistake, please notify us immediately by reply e-mail and destroy all copies of the

original message. Thank you.